

Report To: Council

From: Jill Hogan, Commissioner, Development Services

Date: April 15, 2024

Report No: DS-025-24

Subject: Recommendation Report - Notice of Intention to Designate - 2737,

30 Side Road- Henry Burrows House

Recommendation: THAT Staff Report DS-025-24 entitled: "Notice of Intention to

Designate 2737 30 Side Road be received;

THAT Council recognizes the historic house at 2737 30 Side Road in

the Town of Milton as being of heritage significance;

THAT Council designate the property under Part IV of the Ontario Heritage Act, R.S.O. 1990, c. O.18 for the reasons outlined in the Reasons for Designation attached as Appendix 1 to this Report;

AND THAT the Town Clerk provides the Notice of Intention to Designate as outlined in Section 29 (4) of the Ontario Heritage Act;

AND FURTHER THAT once the thirty-day objection period has expired and if there are no objections, a designation by-law is brought

forward for Council adoption.

#### **EXECUTIVE SUMMARY**

- 2737, 30 Side Road is a one-and-a-half storey Ontario Cottage Style stone building
  with a medium cross gable roof. It is well maintained and retains many of the original
  exterior and interior elements. Lady Joan Roberts, the second wife and widow of Sir
  Charles G.D. Roberts who is known as the "Father of Canadian Poetry," owned this
  house from 1964 to 1972.
- The property's current owner has voluntarily responded to the heritage designation program and desires that their property be designated.
- Staff has evaluated that this historic home is a significant built heritage resource for the Town of Milton and should be designated under Part IV of the Ontario Heritage



Report #: DS-025-24 Page 2 of 4

### **EXECUTIVE SUMMARY**

Act to protect this built heritage resource. (See Appendix '1') This significant heritage resource fulfils more than two of the evaluation criteria in Part IV of the Ontario Heritage Act (R.S.O. 1990), Ontario Regulation 9/06 (See Appendix 2). As such, it is worthy of designation under the provisions of the Ontario Heritage Act.

### **REPORT**

### **Background**

This one-and-a-half-storey Ontario Cottage Style stone house was built by Henry Burrows around 1854-56. Its cultural heritage value lies in its physical, historical and contextual value. Physically, it is a contributing example of a one-and-a-half-storey Ontario Cottage Style stone house. It has historical significance, as the house of Lady Robert, widow of the renowned "Father of Canadian Poetry," Sir Charles G.D. Roberts. It is of contextual importance as this property contributes significantly to the history of the first settlement for the early settlers of this rural community.

#### Discussion

Historically, the original land grant of 100 acres was granted to Henry Burrow in 1858. The Burrows family owned the property until 1886. Henry Burrows was one of the first settlers in the County of Halton, taking up land near Eden Mills, Lot 31, Concession 3, corner of Guelph Line and 30th Sideroad. He was born in Nassagaweya Township in 1831 and died at 76 in June 1907.

From 1908 to 1929, John and Henrietta Wright owned the property. They are buried in the Eden Mills Cemetery. John finished the basement floor in cement, as attested by an inscription that reads "JLWRIGHT 1913". John Wright was a Foreman at Auto Electric. The property was passed on to their children, Wilbert and George Wright, who farmed the property from 1929. George and Wilbert sold their parts of the property in 1945 and 1946.

The most notable owner and resident of this property was Lady Joan Roberts. She was the second wife and widow of Sir Charles G.D. Roberts. G.D. Roberts is sometimes known as the "Father of Canadian Poetry." As such, he inspired the works of other poets of his generation, including Bliss Carman, Archibald Lampman, and Duncan Campbell Scott. Lady Roberts bought the property in 1964 and lived here until 1972. She sold it to Robert and Dorothy Wood in 1972 who then sold it to Robert and Mary Carley in 1978.

The house was named Tantramar when the current owners first moved here in 1978. While still a university undergraduate, Robert Carley took a course in Canadian Literature. He



Report #: DS-025-24 Page 3 of 4

#### Discussion

studied several Canadian poets and writers, such as Bliss Carmen and G.D. Roberts. G.D. Robert's poem "Tantramar Revisited" resonated with him. The poem spoke about how one can return to a place of their youth. At first glance, nothing has changed; however, a further look reveals that change has occurred. The poem speaks of the marshes of Tantramar, which is likened to the pond and marshy area of this property. The description of the Tantramar marshes in the poem was perfect; hence, the Carleys decided to call their place Tantramar. Subsequently they found out (some years later) that Sir Charles G.D. Robert's widow, Lady Joan Roberts, the widow of the poet who wrote Tantramar Revisited, lived at this house. She was well known in the community for her love of animals and cared for quite a menagerie while she was here

Physically, the one-and-a-half-storey building has a random rubble stone exterior, medium cross-gable cedar roof, and three stone chimneys. A stone date indicates the built date as 1856. The gable and gothic window on the tail end of the house were added around 1984. The open porch on the northwest side was constructed in 1996. In 2014, a new cedar shingle roof on the entire house was completed and the central gable and gothic window were added. The wood siding on the existing closed-in porch and rear entrance was built approximately in 2016. Many of the windows on the first floor are original. All new windows are two-sash wood, six over six, to match the original ones. All new exterior wood and trim were made to match the existing trim. The five-panel front door was reproduced with a new pediment surround.

The interior heritage elements include the original splayed windows with decorative wood mouldings and panels. The pine floors in the front and maple floors in the tail of the house are originals. This house retains the original baseboards, the dado rail in the tail end of the house, and the storage pantry. The interior walls are plastered, and some original plasterwork is still evident.

Contextually, the original house contributes to the heritage character of the early settlements and agricultural history of Nassagaweya. The property is depicted as one of the earliest houses that was built in this area as shown in the 1877 Historical Atlas of Halton.

2737, 30 Side Road is a significant heritage resource that conforms to the criteria for designation and is further described in Appendix 1: Reasons for Designation.

Key character-defining elements/heritage attributes vital to the preservation of this house at 2737, 30 Side Road are the following (see also Appendix 3: Photos of Heritage Attributes):

- One-and-a-half-storey random stone Ontario Cottage Style building.
- Medium cross gable roof with projecting eaves and plain fascia
- Three single-stack stone chimneys



Report #: DS-025-24 Page 4 of 4

#### Discussion

- Original two sash, six-over-six windows with plain wood trim, stone lintels and stone lug sills
- Single leaf five, panels wood entrance door with decorated wood pediment
- Interior splayed windows with wood trim, decorative mouldings, and panels
- Original pine floors are in the front of the house, and original Maple floors are in the tail
- Original baseboards and the dado rail in the tail and storage pantry.
- 1856 Date Stone
- Basement Floor inscription that reads "JLWRIGHT 1913".

### **Financial Impact**

There is no financial impact associated with this report.

Respectfully submitted,

Jill Hogan Commissioner, Development Services

For questions, please contact: Anthony Wong, Senior Policy Phone: Ext. 2565

Planner

#### **Attachments**

Appendix '1'\_Reasons for Designation for 2737 30 Side Road \_ Henry Burrows House

Appendix '2'\_CHVI Evaluation\_ 2737 30 Side Road

Appendix '3'\_Photographic Record Heritage Attributes\_ 2737 30 Side Road

Approved by CAO Andrew M. Siltala Chief Administrative Officer

### Recognition of Traditional Lands

The Town of Milton resides on the Treaty Lands and Territory of the Mississaugas of the Credit First Nation. We also recognize the traditional territory of the Huron-Wendat and Haudenosaunee people. The Town of Milton shares this land and the responsibility for the water, food and resources. We stand as allies with the First Nations as stewards of these lands.



### **Legal Description**

Lot 31, Concession 3, NE 1/2, Nassagaweya

### **Description of Property**

This one-and-a-half-story Ontario Cottage Style stone house was built around 1854-56 by Henry Burrows. The original stone house has been well maintained, with many of the original details still intact. The entire masonry joints of the house were repointed in 2023 with historically accurate lime mortar.

### **Statement of Cultural Heritage Value and Interest**

#### **Physical Value**

Physically, the one-and-a-half-storey building has a random rubble stone exterior, medium cross-gable cedar roof, and three stone chimneys. A stone date indicates the built date as 1856. The gable and gothic window on the tail end of the house were added around 1984. The open porch on the northwest side was constructed in 1996. In 2014, a new cedar shingle roof on the entire house was completed and the central gable and gothic window were added. The wood siding on the existing closed-in porch and rear entrance was built approximately in 2016. Many of the windows on the first floor are original. All new windows are two-sash wood, six over six, to match the original ones. All new exterior wood and trim were made to match the existing trim. The five-panel front door was reproduced with a new pediment surround.

The interior heritage elements include the original splayed windows with decorative wood mouldings and panels. The pine floors in the front and maple floors in the tail of the house are originals. This house retains the original baseboards, the dado rail in the tail end of the house, and the storage pantry. The interior walls are plastered, and some original plaster work is still evident.

### Historical Value

Historically, the original land grant of 100 acres was granted to Henry Burrow in 1858. The Burrows family owned the property until 1886. Henry Burrows was one of the first settlers in the County of Halton, taking up land near Eden Mills, Lot 31, Concession 3, corner of Guelph Line and 30th Sideroad. He was born in Nassagaweya Township in 1831 and died at 76 in June 1907.

From 1908 to 1929, the property was owned by John and Henrietta Wright. They are buried in the Eden Mills Cemetery. John finished the basement floor in cement, as attested by an inscription that reads "JLWRIGHT 1913". John Wright was a Foreman at Auto Electric. The property was passed on to their children, Wilbert and George Wright, who farmed the property from 1929. George and Wilbert sold their parts of the property in 1945 and 1946.

The most notable owner and resident of this property was Lady Joan Roberts. She was the second wife and widow of Sir Charles G.D. Roberts. G.D. Roberts is sometimes known as the "Father of Canadian Poetry." As such, he inspired the works of other poets of his generation, including Bliss Carman, Archibald Lampman, and Duncan Campbell Scott. Lady Roberts bought the property in 1964 and lived here until 1972. She sold it to Robert and Dorothy Wood in 1972 who then sold it to Robert and Mary Carley in 1978.

The house was named Tantramar when the current owners first moved here in 1978. While still a university undergraduate, Robert Carley, took a course in Canadian Literature. He studied several Canadian poets and writers, such as Bliss Carmen and G.D. Roberts. G.D. Robert's poem "Tantramar Revisited" resonated with him. The poem spoke about how one can return to a place of their youth. At first glance, nothing has changed; however, a further look reveals that change has occurred. The poem speaks of the marshes of Tantramar, which is likened to the pond and marshy area of this property. The description of the Tantramar marshes in the poem was perfect; hence, the Carleys decided to call their place Tantramar. Subsequently they found out (some years later) that Sir Charles G.D. Robert's widow, Lady Joan Roberts, the widow of the poet who wrote Tantramar Revisited, lived at this house. She was well known in the community for her love of animals and cared for quite a menagerie while she was here

### **Contextual Value**

Contextually, the original house contributes to the heritage character of the early settlements and agricultural history of Nassagaweya. The property is depicted as one of the earliest houses that was built in this area as shown in the 1877 Historical Atlas of Halton.

### **Character Defining Elements/Heritage Attributes**

- One-and-a-half-storey random stone Ontario Cottage Style building.
- Medium cross gable roof with projecting eaves and plain fascia
- Three single-stack stone chimneys
- Original two sash, six-over-six windows with plain wood trim, stone lintels and stone lug sills
- Single leaf five, panels wood entrance door with decorated wood pediment
- Interior splayed windows with wood trim, decorative mouldings, and panels
- Original pine floors are in the front of the house, and original Maple floors are in the tail.
- Original baseboards and the dado rail in the tail and storage pantry.
- 1856 Date Stone
- Basement Floor inscription that reads "JLWRIGHT 1913".

#### **Cultural Heritage Value or Interest Evaluation**

Ontario Regulation 9/06 of the *Ontario Heritage Act* establishes the criteria for determining Cultural Heritage Value of Heritage Resources. A property must have the potential to meet at least two of the criteria to be considered to have heritage significance. These criteria fall into three categories: design or physical value, historical or associative value and contextual value. The following table considers and evaluates the subject property against these criteria.

Table 6: Evaluation of the Cultural Heritage Value of 2737 30 Side Road

The property has	design value or physical value because	se it,
	Criteria	Evaluation
i	is a rare, unique, representative or early example of a style, type, expression, material or construction method	The property is an excellent example of a one and a half storey Ontario Cottage Style stone house
Ii	displays a high degree of craftsmanship or artistic merit	The property does not displays a high degree of craftsmanship or artistic merit but have been carefully maintained by the owner
iii	demonstrates a high degree of technical or scientific achievement	The property does not demonstrate a high degree of technical or scientific achievement
The property has	historical value or associative value b	pecause it,
i	has direct associations with a theme, event, belief, person, activity, organization or institution that is significant to a community,	The most notable owner and resident of this property was Lady Joan Roberts. She was the second wife and widow of Sir Charles G.D. Roberts. G.D. Roberts is sometimes known as the "Father of Canadian Poetry." As such, he inspired the works of other poets of his generation, including Bliss Carman, Archibald Lampman, and Duncan Campbell Scott. Lady Roberts bought the property in 1964 and lived here until 1972
ii	Yields or has the potential to yield, information that contributes to an understanding of a community or culture	This property provides some information of the first settlers' community of Milton and their contributions to this rural community.
iii	demonstrates or reflects the work or ideas of an architect, artist, builder, designer or theorist who is significant to a community	The property does not demonstrate or reflect that the subject property is associated with any known architect, builder or designer.

The property has contextual value because it,						
i	is important in defining, maintaining or supporting the character of an area	The context and location of the original house contribute to the heritage character of the early settlements and agricultural history of Nassagaweya.				
ii	is physically, functionally, visually or historically linked to its surroundings	The property is depicted as one of the earliest houses built in this area, as shown in the 1877 Historical Atlas of Halton.				
iii	is a landmark	The property is not a landmark.				

Based on the above criteria, the subject property has significant cultural heritage value based on both design and contextual criteria. These attributes are sufficient to warrant Heritage Designation under the *Ontario Heritage Act*.



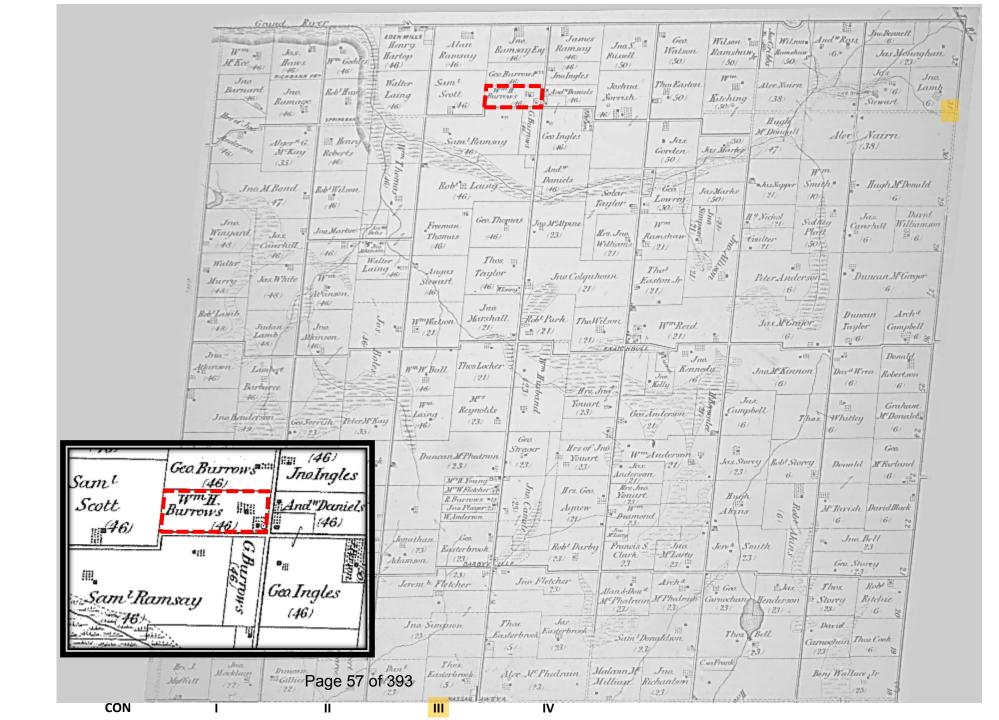


### **Contextual Attributes**

Context of the location of the original house contributing to the heritage character of Nassagaweya, as shown in the 1877 Historical Atlas of Halton

# NASSAGAWEYA CON 3 PT LOT 31

Map of Nassagaweya Historical Atlas of Halton County Ontario Illustrated Walker and Miles Toronto 1877 Map



### 2737 30 Side Road

NASSAGAWEYA CON 3 PT LOT 31

### **Story of "Tantramar"**

The Lot, East Half of Concession 3 was first granted to Henry Burrows in 1858 and the property remained with the Burrow family until 1886. The house was likely built around 1855-56 for the Henry Burrows family and possibly by John Scott, who owned the West half of this Lot. The property also includes a bank barn that is thought to have been built in the 1850s. The Front rectangular part of the house was built first, and the rear section was added shortly after 1856. The Farm is also known as "Tantramar" because of the present owner tribute to the poem "The **Tantramar Revisited**" and coincidentally the house of the widow of the Poet Sir G.D. Roberts, Margaret Joan Maude Montgomery or Lady Roberts.

# Charles G.D. Roberts' "The Tantramar Revisted"

by William Strong

"The Tantramar Revisited" is Charles G.D. Roberts' poetic masterpiece, and it has generally been acknowledged as such." As early as 1905, in his study of Roberts and the Influence of His Time. James Cappon not only quotes twenty-eight of the poem's sixty four lines, but also characterizes it as "a true whole" which, "amongst all the varieties of [the] Canadian idyll" theretofore attempted by Roberts "leaves the strongest impression of originality in tone and treatment." The feat accomplished by Roberts in "The Tantramar Revisited," Cappon thought in 1905, "could not easily be repeated." Nearly half a century later, in Creative Writing in Canada (1952), Desmond Pacev refers to Roberts' poem as "undoubtedly one of the best . . . ever written in Canada." In Ten Canadian Poets (1958) and in a later paper on "Charles G.D. Roberts" (1961) Pacey would go on to describe "The Tantramar Revisited" as "descriptive poetry of a high order" and as a poem which, for him. exhibits a "definite and satisfying structure." Even more recently, W.J. Keith, while allowing as, in some measure, both Cappon and Pacey had done, that in "thought," "situation," "diction," and "verse form", "The Tantramar Revisited" is not absolutely original or especially remarkable, admits that the poem provides the reader with a "compelling experience and, moreover, stands alone amongst Roberts" poems repaying "detailed attention." Some five years after making these remarks in his 1969 monograph on Charles G.D. Roberts Keith would go further; "The Tantramar Revisited," he says in his "Introduction" to Roberts' Selected Poetry and Critical Prose (1974) shows the poet "at the height of his power," and it transcends the poetry of mere "nostalgia and rural description" to be "a sensitive and intelligent inquiry into the nature of memory and change." It is not the aim of the present discussion to dispute any of the claims made by Cappon, Pacey, Keith and others on behalf of "The Tantramar Revisited." On the contrary, the purpose of the following essay is to expand upon the necessarily brief examinations of the poem offered by these critics in an attempt to show that it attains to a fine and complex unity of form and language, imagery and thought, that "The Tantramar Revisited" is, indeed, Charles G.D. Roberts' poetic masterpiece.

## **Tantramar Revisited**

### Poem by Sir Charles GD Roberts

Summers and summers have come, and gone with the flight of the swallow;

Sunshine and thunder have been, storm, and winter, and frost; Many and many a sorrow has all but died from remembrance, Many a dream of joy fall'n in the shadow of pain.

Hands of chance and change have marred, or moulded, or broken,

Busy with spirit or flesh, all I most have adored; Even the bosom of Earth is strewn with heavier shadows, --Only in these green hills, aslant to the sea, no change! Here where the road that has climbed from the inland valleys and woodlands,

Dips from the hill-tops down, straight to the base of the hills, --Here, from my vantage-ground, I can see the scattering houses, Stained with time, set warm in orchards, meadows, and wheat, Dotting the broad bright slopes outspread to southward and eastward,

Wind-swept all day long, blown by the south-east wind.

Skirting the sunbright uplands stretches a riband of meadow, Shorn of the labouring grass, bulwarked well from the sea, Fenced on its seaward border with long clay dykes from the turbid

Surge and flow of the tides vexing the Westmoreland shores. Yonder, toward the left, lie broad the Westmoreland marshes, -- Miles on miles they extend, level, and grassy, and dim, Clear from the long red sweep of flats to the sky in the distance, Save for the outlying heights, green-rampired Cumberland Point;

Miles on miles outrolled, and the river-channels divide them, -- Miles on miles of green, barred by the hurtling gusts.

Miles on miles beyond the tawny bay is Minudie. There are the low blue hills; villages gleam at their feet. Nearer a white sail shines across the water, and nearer Still are the slim, grey masts of fishing boats dry on the flats.

Ah, how well I remember those wide red flats, above tide-mark Pale with scurf of the salt, seamed and baked in the sun! Well I remember the piles of blocks and ropes, and the net-reels Wound with the beaded nets, dripping and dark from the sea! Now at this season the nets are unwound; they hang from the rafters

Over the fresh-stowed hay in upland barns, and the wind Blows all day through the chinks, with the streaks of sunlight, and sways them

Softly at will; or they lie heaped in the gloom of a loft.

Now at this season the reels are empty and idle; I see them Over the lines of the dykes, over the gossiping grass. Now at this season they swing in the long strong wind, thro' the lonesome

Golden afternoon, shunned by the foraging gulls. Near about sunset the crane will journey homeward above them; Round them, under the moon, all the calm night long, Winnowing soft grey wings of marsh-owls wander and wander, Now to the broad, lit marsh, now to the dusk of the dike. Soon, thro' their dew-wet frames, in the live keen freshness of morning,

Out of the teeth of the dawn blows back the awakening wind. Then, as the blue day mounts, and the low-shot shafts of the sunlight

Glance from the tide to the shore, gossamers jewelled with dew Sparkle and wave, where late sea-spoiling fathoms of drift-net Myriad-meshed, uploomed sombrely over the land.

Well I remember it all. The salt, raw scent of the margin; While, with men at the windlass, groaned each reel, and the net,

Surging in ponderous lengths, uprose and coiled in its station; Then each man to his home, -- well I remember it all!

Yet, as I sit and watch, this present peace of the landscape, -Stranded boats, these reels empty and idle, the hush,
One grey hawk slow-wheeling above yon cluster of haystacks, -More than the old-time stir this stillness welcomes me home.
Ah, the old-time stir, how once it stung me with rapture, -Old-time sweetness, the winds freighted with honey and salt!
Yet will I stay my steps and not go down to the marshland, -Muse and recall far off, rather remember than see, -Lest on too close sight I miss the darling illusion,
Spy at their task even here the hands of chance and change.

Page 59 of 393

# **Land Registry Office**

- HALTON COUNTY (20)
- NASSAGAWEYA
- Book 3
- Concession 3
- Lot 31

LOT 31 CONCESSION 3 MASSAGAME

NEGIC PHATIGM NUMBER	SHALMHARK	INSTRUMENT	PERMITATION CAPE	SHANTOR	GRANTEE	COMMODERATION BTC	LAND AND REMARKS
	Patent	16 Pec 1848		Cxove	John Scott		100 ac. W
		07 Jul 1858		Crown	Henry Burrows		100 ac. Els
293.0		27 Nov 1858	04 Dec 1058	Henry Burrown & wife	William Burrows		1 ac. Pt. Eb
			25 Jun 1861	Henry Burrows & wife	William Borrows		ly ac. Pt. Els
559 B		22 Jun 1061			George Burrows		100 ac. NE's except 1k an.
1112	1 / 5 / 5 / 5	23 Sep 1852	26 Sep 1862	Henry Burrows & wife			100 ac. NEW except 15 ac.
	13.75	11 Peh 1853	16 Peb 1863	George Burrows	Henry Burrows		
544 E.	B & 841c	17 Sep 1864	08.Jan.1873	Henry Borrows & wife	_William Borrows &		100 ac. NEW, except 14 ac.
	-				George Borrows	-	
545 E	Annulty -	17 Sep 1864	GS Jan 1873	.Milliam Borrows &	Henry Aprices &	-	100 ac. NEW, except ly ac.
	Dead	-	1	-George -Borrows	Anne Borrows	-	annusty or yearly rent charge
						-	also use of dwelling house &
-						-	garden with certain covenants
659 E	B & Sale	07 Mar 1873	09 Jul 1873	William Burrows & wife	William Davidson	-	100 ac. NEb, with exception
				Seorge Borrows			
660 E	8 6 Sale	07 Mar 1873	09 441 1073	William Davidson	William Burrows		48% ac. 58% of NE% exclusive of
E	a a pare	10.73		The state of the s			15 ac. at E corner
-	-			1			Subj. to certain payments
	100	07	12 644 1644	William Davidson	George Burrows	92,000-	50 ac, may of NBb, subj. to
682 %	B & Sale	07 Mar 1873	13 Sep 1873	Maria Davidson	Scorde Barrows	La rivita	cortain payments
	-				Accordance to the control of the con	1	
864 E	B.& Sale	17 Feb 1875	11 Mar 1875	George Burrows & wife	Amos S. Gillet	\$.700	WWh of WE's & OL, Subj. to certain
					-	-	payments
865 E	B & Sale	17 Peb 1075	11 Mar 1875	Amos S. Gillet	Jane Burrows	.\$700_	NWS of NES & OL , Subj. to
	1					-	certain payments
078 F	B & Sale	04 Mar 1876	13 Jun 1876	John Scott	Samuel Scott	\$4,000.	100 ac. Wi, Subj. to provision
	5-					1	& conditions expressed in
							Annuity Deed, made by party of
	1						second part to party of 1st par
	1						hereto
0.26 2	Benevitive e	eed 04 Mar	13 Jun 1876	Sanuel Scott	John Scott		100 ac. We
1079 P	& Agreemen	The second secon	1070				
ler :			1 14 522 5000	Panara must	George Burrows	1	50 ac. MWs of NESs
185 F		te 13 Mar 1877	7 14 Mar 1577	Sanond Gunther		-	
-	Lis Fande	95	-	Anton Gunther & others	Jame Burrows, Defendants	+	1
	-	-	-	Plaintiffs		-	
1457 P	B & Sale	25 Peb 1878	14 Mar 1879	The state of the s	Egnand Gunrage	1	50 ac, NWs of NE's
				George Burrows	1		

PERMAN

THE PERSON

us 2

of 212

6

# **Land Registry Office**

- HALTON COUNTY (20)
- NASSAGAWEYA
- Book 3
- Concession 3
- Lot 31

LOT 31 CONCESSION 3 NASSAGAWEYA

AEC-STRATION Klapsen	познамени	DATE OF	DATE DATE	GRANTOR	GRANTEE	COMMENSE ATHEN	LAND AND REMARKS
A53 F	B & Sale	01 Mar 1879	14 Mar 1879	Egmund Gunther & wife	Robert Laing	2,500.	50 ac. NW4 of NE4 & OL
						-	Subj. to certain Annuity Charge
179 H	Probate	25 Mar 1881	17 Mar 1884	Robert Laing	him wife, Isobella Leing		No of Eq & OL Subj. to certain payments & conditions
2180 H	B & Sale	06 Mar 1884	17 Mar 1884	Yaabella Laing, devisee	John Cameron	3,500.	50 ac. My of Et a OL
-				& executrix of Robert			
2511 t	R. S. Sale	15 Feb 1886	27 Apr 1886	William Burrows & wife	Janes Erwin	\$4,000.	485 ac. Pt. SES of KES
118.0	-				3	\$50.	ligac, Pt. NEW
3450 L	QC	23 May 1892	.13. Jan. 1893	Mary Ransay	Shautl Scott	230	100 acall theirs & each of
+()=-1	13.00			Jапея Вавягу		-	theirs estate, right, title,
				Martha Coultss			internation Wa
		si inches		Robert Coultas		-	* *
		-	-	Robert Scott		-	
			-	James McConnell			100000000000000000000000000000000000000
		-				-	de list de liste liste
				Agnes Simpson		-	
		10-19	-	Thomas Simpson		-	
				John Scott		-	
	-			James Scott			1-4-e
3538 1.	B & Sale	05 Aug 1693	13 Nov 1893	Colin Cameron, & wife	John Wright	\$4,100.	50 ac. NEW of EM & OL Subj.
4326 H	B & Sale	19 Mar 1901	09 Apr 1901	Samuel Scott	Walter R. Scott	\$6,050.	100 ac. Ws
4925 N	8 & Sale	14 Apr 1906	12 May 1906	Walter R. Scott	John Marshall	\$5,500.	100 ac. Ws
5028 N	B & Sale	18 Mar 1907		James Ervin & wife			
5196 N	B & Sale	26 Mar 1908	06 Apr 1907 18 Apr 1908	William R. Kitching 6	William R. Ritching	\$4,000.	50 ac. SEN of NEW
2130 %	B. & 5316	29 881 1990	16 MPL 1906		John wildne	54,000	30 ac. spq or pq
	3.00	01 Nov 1923	29 Nov 1923	wife		40.744.24	100 To 14
7410 Q	Grant	31 Jan 1929	29 Nov 1923 21 Feb 1929	John Marshall & wire	Camereon H. Scott	\$9,500.	50 ac. NWs of Es & OL
7929 Q Grant	. Grant	31 Van 1927	21 180 1922	Estate of John Wright Henrietta Wright, 2nd part	George Wright	185,500.	50 ac. awa or 54 6 00
				Robert H. Wright		-	111111-1-1-
			-	Margaret M. Turner			
	-	- templata interestint		Etta P. Boughner,			
		Teante P. Land		John L. Wright		-	
		Leaste E' Poci	er, Wilbert E	Wright, 3rd part			

200 20 10 000

Previous

01212

10

ext

# **Land Registry Office**

- HALTON COUNTY (20)
- NASSAGAWEYA
- Book 3
- Concession 3
- Lot 31

LOT 31 CONCESSION 3 NASSAGANEYA

RESISTRATION PLINOLS	неужинент	BATE OF	PATE DATE	DRANTUR	BRANTEE	CONSIDERATION COO.	LANG AND REMARKS
7931.0	Grant	31 Jan 1929	21 Feb 1929	Estate of John Wright	Wilbert E. Wright	Prom &	50 AC. SEA of EM & OL
				Renrietta Wright		\$550.	
				Robert-H. Wright			
				Margaret M. Turner			
				Etta F. Boughner			
				John L. Wright			
				Jessia E. Locker			
				George Wright			
9195 R	Grant	30 Mar 1944	01 Apr 1944	Cameron Hill Scott & wife	George W. Anos	\$6250.	W5 100 ac.
	-				Manda F. Anos, jt.	-	
9298 H	Grant	20 Mar 1945	31 Net 1945	George Wright & wife	Wallace A. Lasby	\$5,000	NWW of Ek & OL 50 acres
9AZO S	.Grant.	05 Apr 1946	13 Apr 1946	George. W. Ahos	Gordon Blacklock	\$7,000.	W <sub>2</sub> 100 ac.
				Wanda E. Amos	Phyllis Blacklock, jt.		
9494 8 .	Grant-	25 May 1946	16. Sep 1946	Wilbert E. Wright & wife	The Director, The Veterans	\$5,000.	SEN of Ebra OL 50 ac.
					Land Act		
10356 S	Grant	07 Mar. 1953	09 Mar 1953	Kenneth G. Watson & wife	Gilbert V. McKersie	\$7,600	SRM of RM & OL SO ac.
10368 S	Grant	09 Mar 1953 -	30 Mar 1953	.The Director, The Veterans	Kenneth G. Watson	\$5,000.	SEN OF EN & DL 50 ac.
				Land Act			
536	By-Law	28 Jul 1955	29 Jul 1955	Re: Planning Act		-	***************************************
44017	Grant	18 Oct 1955	10-Nov 1955	Wilbert V. McKernie & wife	Adrian Jarvie	15,000.	SEN OF EN & DL SO ac-
94001	Certificat	18 Feb 1959	25 Nov 1959	James N. Allen, Treasurer.	Estate of Wallace.		NW'S OF E'S & OL
	-	-		of Ontario	Alexander Lasby	-	
96346	Grant	06 Apr 1959	23 Apr 1959	Entate of Wallace A. Lasby	Charles W. Lasby	Pres 6	NH's of E's & OL 50 ac.
			-	deceased &		\$2.00	
	-			Joseph W. A. Lasby in his			
-				personal capacity			
115468	Grant to	19_Jul_1960	16 Sep 1960	Gordon S. Blacklock	Reginald J. T. Tuck	32,000.	W lot & OL 100 ac.
-	uses			Phyllis G. Blacklock		-	
126775	Grant	19 Jul 1961	01 Aug 1961.	Adrian Jazvis & Wife	Ivan Richardson	13,000,	SE's of E's & OL See recita
					Annie Richardson, jt.		
141888	Grant	06 Jul 1962	30 Aug 1962	Ivan Richardson	Alton J. Becker, Jr.	2,500.	Ft. NEW lot 10 ac.
			-	Annie Richardson	Nary A. Becker, jt.		see plan attached
145211	Grant	18 Oct 1962	03 Dec. 1962	Ivan Richardson	Laverne Secord	. \$2. A. G.	Pt. 1ot 10,004 acres
				Annie Richardson			

Previous

5

of 212

Next

# **Land Registry Office**

- HALTON COUNTY (20)
- NASSAGAWEYA
- Book 3
- Concession 3
- Lot 31

LOT 11 CONCESSION 1 NASSAGAWEYA

ACCIDITATES	- нетишност	DATE OF THE PROPERTY	BEGISTALTEN	DOTANTON	GRAWTER	CONSTRUCTATION	LAND AND REMARKS
166430.	Grant	15 Apr 1964	30 Apr 1964	Layerne Secord & Wife	Lady Joan Roberts	51. 6 0	Pt. 1ot See recital
182108	Grant	30 Mar 1965	15. Apr 1961	Ivan Richardson	George Arthur Lee	\$4,500,	Pt. NE's see sketch attached,
187920	Gtant	22 Jun. 1965.	04 Aug 1965	Ivan Richardson.	Engelbert W. Bernann	1	Pt. NEW lot 10,004 acres
237972	Grant	20 Sep 1967	05 Dec 1967	Annie Bichardson, his wife Reginald J. T. Turk & wife		SZ. A.C	Why lot 100 mores
292243	Grant	03 Mar 1970	51 kay 1930	Lady Joan Roberts	The Corporation Of The	\$498.50	See Plan Pt. Bt. lot 0.236 acres
305512	Probate	22 Feb 1965	23 Dec 1970		County of Halton my son, Joseph A. Lesby		Reserving right of May 180% of 2% lot & OS
323848	Certifica	te 15 Oct 1971	21 Oct 1971	Millian Lasby Eric A. Winkler, Minister	Farate of Charles William		NWI of Big
124339	Grant	12 Oct 1971	29 Oct 1971	of Revenue Estate of Charles W.	Joseph A. Lucby	Prem &	NWW of E's See recitals
				Lasby, deceased	Shirley I. Leeby, je.	\$1.	Subj. to life tenancy of Florence Lasby
344170	Grant	21 Jun 1972	24 Aug 1972	Lady Joan Roberts	Robert A. Hood Darothy L. Wood, jt.	mort back	Pt. lot 10.004 acres
344121	Mort	16. Aug 1972_	.24 Aug 1972	Robert A. Wood Dorothy L. Wood	Lady Joan Roberts (	40,000.	With right of way 10.004 Sc. Pt. lot/ with exception and
149384	AH	03 Oct 1972	03 Nov 1972	Lady Joan Roberts	Elizabeth Cera	\$2. a c	Pt. lot 10.004 ac. with
69288	Grant	12 Jul 1973	01 Aug 1973	Alton J. Becker, Jr.	Margaret R. McGaine	mort &	exception and right of way
6476	Grant.	15. Oct 1973	31 Oct 1973	Sprdon K. Tuck	Paul R. Spies, to uses	100,000,	Wh lot 100 ac.
6477	Mort	23 Oct 1973	31 Oct 1973		Victoria and Grey Trust :	75,000.	W's lot (100 ac.) see recital
8291 5557	100	20 Nov 1973	27 Nov 1973.				W lot as in 376476
-100-0	uees	nay 13 fe	28 Jun 1936.	Baul R. Soles	William R. Sterne, to uses	\$2. & c	lot (100 ac.) W
8808	Mort	25 Jan 1977	25 Jan 1977	Rillian R. Sterne, to uses	The Boyal Bank Of Canada	Pren & c	Wa lot (100 ag.)

9

Previous

of 212

-

# **Land Registry Office**

- HALTON COUNTY (20)
- NASSAGAWEYA
- Book 3
- Concession 3
- Lot 31

PEGISTRATION	тивинитент	DATE OF INSTRUMENT	REGISTRATION	GRANTOR	GRANYEE	DONEIDERATION ETC.	LAND AND REMARKS
474693	Agreement.	15 Nov 1977	28 Feb 1978	Elizabeth Cera	Robert A. & Dorothy L.	Prem &	Pt. lot (10.004 ac.)
	xtending.	ort 344121			Wood	\$1.	with exception (0.236 ac.)
				Commence of the Commence of th		Tarit - District Const.	with right of way see recita
475929	Mtge	20 Mar 1978	22 Mar 1978	William R. Sterne	Mavis L. Rowland	10,000.	Wy lot (100 ac.)
	THE CONTRACT OF THE CONTRACT O						With provisions
492083	Grant	23_Oct_1978	15 Nov 1978	Robert A. Wood	Robert J. & Mary E.	\$2. & c	Pt. lot 10.004 ac.
				Dorothy L. Wood	Carley, jt.		with exception & right of wa
	*		Transaction of the Control of the Co				subj. to mort.
524141	Mtge	02 Jul 1980	03 Jul 1980	William R. Sterne	Mavis L. Rowland	\$5,000.	W 1ot (100 ac.)
- 151 - 51 - 51	THE PART OF THE PART OF	7717 TUTOT I DO TOTAL TO THE TOTAL AND					
565528	м	***************************************	day/month/yr. 29 10 82	McLaine, Margaret E.	SINGER, Clara E.	16,000.	Pt. NE% 10 acres
				Hepburn, Donald J.,			
				spouse, 3rd part			
5.69006	М		30 12 82	STERNE, William R.	Continental Trust Company	595,000.	₩¼ {100 acres}
577770	Grant		31 05 83	LASBY, Joseph A.	GEHR, Karl	\$2. & c	NW of E's
-	(me ) 1 =		Salara Company	LASBY, Shirley I.	GEHR, Karen, it.		
	Fire & walled			LASBY, Florence, party of			
	1400			3rd part			
580439	. И		06 07 03	CARLEY, Robert J.	Scotia Mortgage	523.700.	Pt. Description does not comp
- to-user-uc-usa-	are the stage of the same	- mer Canter suppression of the Canter		CARLEY, Mary E.		HARGE	73267445T DEP. LAID 250 84
593646	Agreement		260184.	CARLEY Robert J.	Scotia Mortgage Compora-		Amending Mort No. 580439
				GARLEY, Mary 5.	tion		V.
595406	Court Orde	r	28 02 84	In The County Court of the		Presidential Company	W1 lot_(100 ac.)
			The state of the s	Judicial District of Halto	-		Re: 376477
595407	Deposit		28 02 84			(Harrison)	as in #435557
595408	Grant		28 02 84	Victoria and Grey Trust	TOWNSEND James A.	inanima uzu anan	Why 100 acres
		The contract of the contract o		Company	TOWNSEND, Linda B., jt.		130 acres
595409	Mort		28 02 84 _	TOWNSEND, James A.	Victoria and Grey Trust &	134.750.	₩'y-lot- (100 agres)
DISCHARGE	TH-78212	ASST. DEP. LAND	REG.	TOWNSEND, Linda B.			114 1195 1190 1191209
630884	Mort	- Warrant - Warrant	18 11 85	TOWNS END, James A.	The Royal Bank of Canada	\$30,000.	W1 3-4 /100 - 3 3 3
X X X X X X X X X X X X X X X X X X X	- T. E. C C C C C C C				The state of the s		The state of the s
680429			17.11.07	TOWNSEND, Linea E.		SCHARGED 9	
DISCHARCE	189 7821d	ASST. DEP. LAND		TOWNSEND, James A.	THE ROYAL BANK OF CANADA	\$100,000,	W1/2 (100 scres) (630084)
4,00(,741,14			1	TOWNSLIND, LINGS L.		<b></b>	

Previous

208

of 212

Next

CONCESSION 3 NASSAGANEYA





### MILTON L.A.C.A.C. HERITAGE INVENTORY

BUILDING TYPE: Rural Residential

INVENTORY #:

ADDRESS: 2737 No. 30 Side Road, NASSAGAWEYA (CON 3, LOT31 E2)

BUILDING NAME: Tantramar

CONSTRUCTION DATE: 1856

ORIGINAL USE: Farmhouse

PRESENT USE: House

SOURCE: Records of Mary

Carley.

Registry Office

DESIGNATION:

#### HISTORY

This house was built in 1854 for Henry Burrows and his family, possibly by John scott who owned the  $W_2$  of this lot. Henry acquired this land from the Crown in 1835 and it was in the Burrow family until 1886.

#### ARCHITECTURAL COMMENTS

WALLS: A one and one half storey cut stone house, broken course, quoins, 3 bay rear addition .

ROOF: A peaked gable roof with cedar shakes, and centre gable, projecting eaves and verges, plain fascia, moulded soffit and frieze, returned

WINDOWS: Double hung windows with stone ... lintels , plain stone lug sills, plain wood trim.

DOORWAYS: A centre doorway with moulde! wood trim and shaped panel.

PORCHES: A small closed board and batten porch, added by George Carley.

OTHERS: Front rectangular section of house was built first, rear section added shortly after 1856.



### MILTON L.A.C.A.C. HERITAGE INVENTORY

BUILDING TYPE: Agricultural

INVENTORY #:

ADDRESS:

2737 No. 30 Side Rd., NASSAGAMEYA (CON 3-LOT 31 E)

BUILDING NAME: Farm name: " Tantramar "

CONSTRUCTION DATE:

ORIGINAL USE: Barn estimate 1850's SOURCE: Oral source:

Mary Carley

PRESENT USE:

DESIGNATION:

Barn (cattle & sheep pens & storage)

Registry Office Ontario Archives Land

Record Index

### HISTORY

It is believed that this bank barn was built in the 1850's by Henry Burrows, land owner at that time.

#### ARCHITECTURAL COMMENTS

WALLS: A large bank barn with vertical wood plank walls, stone foundation and wood date sign on

ROOF: A peaked metal roof with projecting verges and eaves and plain fascia

WINDOWS:

DOORWAYS:

PORCHES:

OTHERS: Wood frame driveshed with a stone foundation adjoins barnside.



Page 67 of 393

West Elevation \_ Porch added 1996



# North Elevation \_ Cedar Roof Replacement, Cross Gable and Gothic Window added 1984



# East Elevation\_ Cedar Roof reinstallation, Cross Gable and Gothic window added 2014



# South Elevation \_ Additions 2016



# **Comparative Photographs**



North East Elevation - Circa 1994



Page 72 of 393



North Elevation - Circa 2006



18

# **Comparative Photographs**



South East Elevation 1994



South East Elevation 2023



East Elevation Circa 2006



Eastablevation39923



View from Guelph Line Circa 1994



View from Guelph Line 2023

# • Physical Attributes:

- One and a half story random stone Ontario Cottage Style building.
- . Medium cross gable roof with projecting eaves and plain fascia



North Elevation



**South Elevation** 



North West Elevation



Southgeast Eleygtion



West Elevation



West Elevation

# • Physical Attributes:

- One and a half story random stone Ontario Cottage Style building.
- . Medium cross gable roof with projecting eaves and plain fascia



South Elevation



**East Elevation** 



South East Elevation



FasteHsvations




"Tantramar " Mailbox along No. 30 Side road



"Tantramar " Sign along Guelph Line

# Comparative Pictures\_ Non Heritage Attributes : Wood Barn and House



# Non Heritage Attributes : Wood barn built 2008



North Elevation



South Elevation



West Elevation



Spattle Flevetign



**South West Elevation** 



South East Elevation

- Single leaf five panels wood entrance door with decorated wood pediment
- 1856 Date Stone





• Date Stone

Four panel door with moulded trims

• Two Sash, six-over-six windows with plain wood trim, stone lintels and stone lug sills







North Elevation Gothic Window 1984



North Elevation Window

Page 79 of 393

• Two Sash, six-over-six windows with plain wood trim, stone lintels and stone lug sills



South Elevation Upper Window



South North Elevation



South Elevation Lower Window

Page 80 of 393

• Two Sash, six-over-six windows with plain wood trim, stone lintels and stone lug sills



East Elevation Gothic and Six over Six Windows



East Elevation







**East Elevation Windows** 

• Two Sash, six-over-six windows with plain wood trim, stone lintels and stone lug sills







Second Floor Window

West Elevation

1st and 2nd Floor Windows

Page 82 of 393

• Three single stack Stone Chimneys











Chimney East End











Chimney West End





Chimney at South End

Page 83 of 393


• Interior splayed windows with decorative would mouldings and panels



**Interior View of Windows** 



**Interior View of Windows** 



**Interior View of Windows** 

Page 84 of 393

- Original Pine floors in the front of the house and original Maple floors in the tail.
- Original baseboards and the dado in the tail and storage pantry.




Original Pine Floor



"J.L.WRIGHT 1913" inscription



Original Baseboard



Orjejgaldaseggard



Original Maple floor



Dado Detail



### 9.5 Items for Consideration OPA & ZBA Milteron Developments Ltd LOPA 02/23 & Z 07/23

**Subject:** Website Delegation Request - Wayne Coutinho - Milteron Developments Limited

Hello Town Clerk's Staff,

Please note the following response to Delegate Request Application has been submitted at Thursday April 4th 2024 11:19 AM with reference number 2024-04-033.

https://forms.milton.ca/Management/Response/View/ba26f291-2944-41df-a2d1-b148db58c8b1

### **Application Information**

•	First Name:
	Wayne

- Last Name
   Coutinho
- Email Address:
- Phone number:
- Street Address:
- Town Oakville
- Postal Code:
- Are you representing a group?
   Yes

A Place of Possibility



### 9.5 Items for Consideration OPA & ZBA Milteron Developments Ltd LOPA 02/23 & Z 07/23

#### Group Name

Milteron Developments Limited

#### Street Address:

3625 Dufferin Street, Suite 200

#### Town

Toronto

#### Postal Code:

M3K 1Z2

### Council Meeting Date

4/15/2024

### Please indicate how you intend to participate during the Council Meeting

In person

### Please describe the issue you intend to present:

Applicant: Milteron Developments Limited

Site Address: 8010-8030, 8110-8150 Derry Road West

Files: LOPA-02/23 & Z-07/2

As the planner (agent) for the applicant, I am prepared to speak to the planning applications submitted and answer any questions Council may have.

### Please describe specific actions you want Council to take:

Applicant: Milteron Developments Limited

Site Address: 8010-8030, 8110-8150 Derry Road West

Files: LOPA-02/23 & Z-07/2

As the planner (agent) for the applicant, I am prepared to speak to the planning applications submitted and answer any questions Council may have.

### Staff Report Number (if known)

LOPA-02/23 & Z-07/2



9.5 Items for Consideration OPA & ZBA Milteron Developments Ltd LOPA 02/23 & Z 07/23

• Please provide your comments in support of or in opposition to the staff recommendation:

Applicant: Milteron Developments Limited

Site Address: 8010-8030, 8110-8150 Derry Road West

Files: LOPA-02/23 & Z-07/2

As the planner (agent) for the applicant, I am prepared to speak to the planning applications submitted and answer any questions Council may have.

Do you give your permission to be audio and video recorded on the Town of Milton's live Council meeting stream?

Yes I give my permission

-