

Report To: Council

From: Jill Hogan, Commissioner, Development Services

Date: May 29, 2023

Report No: DS-030-23

Subject: Technical Report: Proposed Plan of Subdivision, Official Plan

Amendment and Zoning By-law Amendment by Village Developments Inc. for lands in Ward 2 known as 485, 501 and 511 Ontario Street South (Town Files: 24T-20004/M, LOPA-04/20 & Z-

07/20).

Recommendation: THAT Town of Milton Council support the granting of Draft Plan

Approval by the Commissioner of Development Services for the

proposed plan of subdivision (Town File: 24T-20004/M);

AND THAT applications to the Town of Milton Official Plan and Zoning By-law 016-2014, as amended, to facilitate the development of a mid-rise residential apartment building BE

APPROVED;

AND THAT staff be authorized to bring forward Official Plan Amendment No. 73 in accordance with the draft Official Plan

Amendment attached as Appendix 2;

AND THAT staff be authorized to bring forward an amending Zoning By-law with a holding in accordance with the draft By-law

attached as Appendix 3;

AND THAT the Commissioner of Development services forward this report to the Provincial Ministers of Health, Education, Transportation and Infrastructure and Metrolinx with a request to review and plan for future Milton District Hospital, school, and

transportation expansions;

AND FURTHER THAT the Commissioner of Development Services forward a copy of this Report and Decision to the Region

of Halton for their information.

EXECUTIVE SUMMARY

The purpose of the proposed applications is to facilitate the development of a six (6) storey apartment building with 296 purpose built rental residential dwelling units. The proposed plan of subdivision, if approved, will create a block for the proposed residential development as well as the natural heritage system at the rear of the site. The Official Plan



Report #: DS-030-23 Page 2 of 10

EXECUTIVE SUMMARY

Amendment seeks to permit an increased density to 267 units per net hectare for the proposed development. The Zoning By-law Amendment seeks to rezone the lands to permit an apartment building, and further establish zone standards including building setbacks, lot coverage, building height and minimum number of parking spaces for visitors.

Conclusions and Recommendations

Staff is satisfied that the Plan of Subdivision attached as Appendix 1, subject to the requested conditions of Draft Plan Approval, the Local Official Plan Amendment attached as Appendix 2, and the site-specific Zoning By-law Amendment attached as Appendix 3, will conform to Provincial, Regional and Town planning policies and Conservation Halton regulations, and further achieves acceptable engineering and design standards. Planning staff is also satisfied that the proposed Official Plan Amendment and Zoning By-law Amendment are consistent with the land use policies of the Provincial Policy Statement and conforms to the Regional Official Plan. Therefore, staff recommends approval of the Official Plan Amendment and Zoning By-law Amendment, and the draft approval of the Plan of Subdivision as presented through this report.

REPORT

Background

Owner: Village Developments Inc. 7686 Appleby Line, Milton ON L9T 2Y1

Applicant: Michael Bissett, Bousfields Inc., 3 Church Street, Toronto ON M5E 1M2

Location: The subject lands are located in Ward 2 and municipally known as 485, 501 and 511 Ontario Street South, on the east side of Ontario Street, north of Laurier Avenue (see Figure 1 - Location Map).

Site Description: The subject lands are approximately 1.5 hectares in size with approximately 111 metres of frontage on Ontario Street South as identified on the Location map in Figure 1. The lands are currently comprised of three low density residential lots, which each contain a single detached dwelling to be demolished.

To the north of the subject lands is a medium density townhouse development. The lands across Ontario Street to the west are residential, with existing, established low-density residential dwelling units. Immediately to the east of the property is a watercourse and natural heritage features, followed by established, low-density residential dwellings. Immediately south of the property are lands comprised of commercial uses, including retail, medical clinic and office uses.

Proposal: The application seeks to facilitate the development of a six-storey apartment building consisting of 296 purpose built rental apartment units comprised of 1 bedroom, 1



Report #: DS-030-23 Page 3 of 10

Background

bedroom plus den, 2 bedroom and 3 bedroom units to accommodate a variety of housing needs. Figure 2 shows a concept plan for the proposed development. The development proposes 64 parking spaces at grade with 373 spaces underground, resulting in a parking rate of 1.0 space per residential unit and 0.25 visitor spaces per residential unit. A parking justification report was submitted and reviewed by staff who are in support of the proposed reduction in resident parking spaces, subject to a holding provision to ensure that the proposed Transportation Demand Management (TDM) measures are implemented on site. The proposed visitor parking space rate meets the requirements of the Town's Zoning By-law.

The plan of subdivision proposes to create a block for the development of the proposed apartment building, as well as a Natural Heritage System (NHS) block that will contain the identified NHS features as well as the associated buffers, which will be conveyed to the Town for the long-term protection of the features.

The Official Plan Amendment seeks to permit a six-storey building with a maximum density of 267 units per net hectare. The subject lands are designated as Residential Area within the Town's Official Plan. In this designation, high density residential uses are permitted to a maximum height of eight storeys with a maximum density of 150 units per net hectare. The proposed density is higher than initially proposed, but this is due to the development block now being smaller to accommodate the proposed Low Impact Development (LID) feature east of the apartment building, as well as increasing the NHS block to the rear of the site to incorporate all natural features and hazards as well as the associated buffers. The building itself includes one less unit than the initial proposal.

The Zoning By-law Amendment seeks to rezone the subject lands from the current Residential Low Density (RLD) zone to a site specific Residential High Density with a holding (RHD*336-H79) zone to permit the apartment use, and further identify site-specific provisions to facilitate the development. These site-specific provisions relate to the number of units, setbacks to existing property lines, lot coverage and parking requirements. The holding zone will be applied to the developable portion of the lands and not lifted until such time as the applicant is able to demonstrate that all proposed TDM measures outlined in the parking justification study are able to be met on site.

Planning Policy: The subject lands are designated as Urban Area in the Regional Official Plan. The Regional Official Plan includes a number of objectives that speak to providing a range of identifiable, inter-connected and complete communities of various sizes, types and characters for residence, work and leisure, and further encourages all levels of government to stimulate rental market housing construction within the Region to meet those needs.

The Regional Official Plan requires that all new development within the Urban Area be connected to Halton's municipal water and wastewater system. It is noted that the subject lands are within the Urban Boundary, and as a result, the Region's Allocation Program does not apply to the proposed development.



Report #: DS-030-23 Page 4 of 10

Background

The subject lands are located within the Urban Area of the Town of Milton. Official Plan Amendment No. 31 (OPA 31) is an amendment to the Town's Official Plan, which was adopted by the Town of Milton on June 14, 2010 and approved by Halton Region with modifications on November 22, 2018. On Schedule B, Urban Area Land Use Plan of OPA 31, the lands are designated as Residential Area with the Natural Heritage System overlay present at the rear of the site. The Residential Area policies of the Official Plan permit a full range of residential uses and densities, including high density apartment residential uses with a density range of 86 to 150 units per net hectare and a maximum height of eight storeys. Through this application, the applicant proposes a density of 267 units per net hectare to accommodate the proposed 296 rental apartment units contained within the proposed 6-storey apartment building.

The subject lands are located within the "Intensification Area" identified on Schedule K in the Town's Official Plan, with the east side of Ontario Street, where the subject lands are located, further identified as an "Intensification Corridor." Intensification Corridors are defined as "Intensification Areas identified along major roads, arterials or higher order transit corridors that have the potential to provide a focus for high density mixed use development consistent with planned transit service levels." One of the general objectives associated with the Intensification Areas is to promote higher densities than surrounding areas and to provide a diverse and compatible mix of land uses, including residential and employment uses, to support neighbourhoods.

Intensification is encouraged to take the form of medium and high density residential uses, generally guided by the following policies:

a) The character of adjacent established residential neighbourhoods shall be respected in terms of height, massing and setbacks

The Residential Area designation permits high density residential uses up to a maximum height of eight storeys, whereas the apartment building is proposed to be six storeys in height. The site is located immediately adjacent to an existing medium density townhouse development as well as an existing commercial development, and the existing low density neighbourhoods are buffered by a large natural heritage system block to the east and a large regional right-of-way (Regional Road 25) to the west.

b) Buildings shall be stepped back, terraced or setback to maintain an appropriate transition and relationship between different built forms

The mid-rise apartment building is proposed to be terraced at the fifth and sixth floors. It is proposed to be setback in line with the existing streetscape associated with the adjacent medium density development, and maintains and adequate building setback to adjacent uses.

c) Rear or side yards abutting existing residential development shall be designed to include fencing and landscaping and other design features to mitigate noise, light and visual impacts



Report #: DS-030-23 Page 5 of 10

Background

To the rear of the proposed apartment building is a large Natural Heritage System block that is to be conveyed to the Town. A chain-link fence is required to separate the development block and the Natural Heritage System, which contains a watercourse, floodplain and erosion hazards. Landscaping and natural vegetation are proposed along the property lines adjacent to the existing residential and commercial uses. Through the subsequent Site Plan Approval process, landscaping and fencing will be reviewed in further detail.

d) The development shall not cause traffic hazards or an unacceptable level of congestion on surrounding roads

A Traffic Impact Study and Parking Justification Impact Study were submitted as part of the application and deemed to be sufficient in addressing traffic and parking considerations, by both Regional and Town transportation staff. Ontario Street is a major arterial road, which is expected to carry the largest volumes of traffic through Town. Future improvements continue to be made and are planned for the future along Ontario Street as Milton continues to grow.

e) The site shall be easily accessible by public transit

Ontario Street is serviced by Milton public transit (bus) with bus stops within walking distance of the site. The site is also within close proximity to the Milton GO Station which provides public transit service to the Greater Toronto Area.

f) Site design shall take advantage of natural topography and vegetation to minimize the impacts of building height on adjacent land uses

The developable portion of the lands are located immediately adjacent to Ontario Street, maintaining an adequate setback to the slope hazard and river valley. The height is proposed to be six storeys whereas eight storeys is permitted as of right for high density uses. Landscaping is proposed along the lot lines, which will be reviewed in further detail through the subsequent Site Plan Approval process. Additionally, the NHS area to the rear of the site will be conveyed to the Town and maintained in a natural state for the long-term protection of the natural features. This will also provide a sufficient buffer to the existing neighbourhood to the rear of the site.

g) Surface parking shall be discouraged

Surface parking is proposed for visitor parking only. Resident spaces will be provided in underground parking areas.

h) Impacts on adjacent properties resulting from grading, drainage, service area locations, access and parking shall be minimized.

The site design proposes one access point to Ontario Street to minimize the amount of vehicles leaving and entering the site at one time. Transportation Demand Management measures, including providing both short term and long term secure bicycle parking spaces, and information packages advising of transit and active transportation opportunities in the area are required. Engineering plans, including site grading, drainage,



Report #: DS-030-23 Page 6 of 10

Background

stormwater management and functional servicing have been provided and reviewed by engineering staff and have been deemed to be satisfactory. Additional detailed design information relating to the civil engineering plans for the site will be required through a subsequent Site Plan Application.

Staff have reviewed the application and supporting documentation and is of the opinion that the proposed development is consistent with the Provincial Policy Statement, and conforms to the Growth Plan, the Halton Region Official Plan, and the Town of Milton Official Plan. The proposed Official Plan Amendment is appropriate for the development of the lands as proposed and it has been adequately demonstrated that the Amendment being sought meets the intent of the policies contained within the Town's Official Plan and provides for a much needed housing type to serve the residents of Milton.

Official Plan Amendment No. 73 and Special Policy Area 49 on Schedule I1 are attached to this report as Appendix 2.

Zoning By-law 016-2014, as amended:

The subject lands are currently zoned Residential Low Density (RLD) and Natural Heritage System (NHS), which do not permit the development as proposed. Approval of the Zoning By-law Amendment is required to facilitate the development of the proposed apartment building, identify the area to be used as an LID to address drainage concerns on site, and to refine the extent of the Natural Heritage System based on floodplain analysis and top of bank staking.

The lands on Block 1 are proposed to be zoned Site Specific Residential High Density with a Holding (RHD*336-H79). The development block will be comprised of one six-storey apartment building containing 296 rental apartment units. In addition to rezoning the lands to permit the use, site specific provisions to facilitate the development as proposed will be applied to the lands. These provisions relate to setbacks, height, residential parking rate, bicycle parking rate, privacy screens for ground level units and lot coverage,

In addition to the site specific provisions, a Holding will be applied to the lands to ensure the Transportation Demand Management (TDM) measures are implemented on the lands. The TDM measures include:

- The provision of a minimum of 90 long-term secure bicycle parking spaces plus 18 short-term visitor bicycle parking spaces. The long-term bicycle parking areas must be locked and have access permitted to residents only. The bicycle parking facilities must comply with the City of Toronto Bicycle Parking Guidelines. The bicycle parking spaces must be shown on the plans including the details of the lockers/racks;
- The Owner agrees to charge for parking as a separate cost to occupants. All units are to be unbundled from parking spaces. The purchase/rental agreement between



Report #: DS-030-23 Page 7 of 10

Background

the occupant and the property owner must be provided noting the cost of a parking space and the ability for occupants to opt in or out of having a parking space;

- The Owner agrees to provide active uses at-grade along street frontages via sidewalk connectivity; and
- The provision of information packages to tenants alerting them to transit and active transportation opportunities in the area.

In addition to the above, a small portion of Block 1 east of the proposed apartment building will also be zoned Site Specific Natural Heritage System (NHS*338). This is to accommodate a proposed LID which will assist with infiltration and drainage. The LID is to be located wholly on the developer's lands and the ongoing maintenance of this feature will be the responsibility of the property owner. A portion of the area the LID is located within is the 15m buffer associated with the adjacent slope valley. No development other than the LID is permitted within the lands zoned NHS*338.

The lands on Block 2 will be zoned Natural Heritage System (NHS).

The proposed site-specific Zoning By-Law Amendment and Schedule A are attached to this report as Appendix 3.

Should the application be approved, the applicant is required to obtain Site Plan Approval for the proposed apartment building prior to the issuance of Building Permits. Site Plan Approval will review the detailed design of the site, addressing matters such as building design and elevations, lot grading and drainage, lighting and landscaping.

Discussion

Public Consultation and Review Process: A Notice of Complete Application advising of the proposed development was provided in accordance with Town policies on June 4, 2020.

A virtual public information session was hosted by the applicant on October 27, 2020. Twenty-seven households attended the session, including Town Planning Staff and one Councillor. An overview of the proposed development was provided and the public was given the opportunity to ask questions of the developer and consultants directed.

Notice for the Statutory Public Meeting held on January 18, 2021, was provided pursuant to the requirements of the *Planning Act* and Town policies on December 19, 2020, through written notice to all properties within 200 metres of the subject lands, as well as an ad in the Milton Canadian Champion. A number of residents spoke in opposition to the proposed development and letters of objection were also received from residents within the vicinity of the development, citing concerns including height, privacy, traffic and parking. A discussion of the issues raised by the public is included in this report.

Agency Consultation: The proposed Draft Plan of Subdivision, Official Plan Amendment and Zoning By-law Amendment as well as all supporting documentation has been



Report #: DS-030-23 Page 8 of 10

Discussion

circulated to internal and external commenting agencies for review and comment. Halton Region, Conservation Halton, Town Departments and School Boards have offered no objection to the applications and requested standards conditions of Draft Plan Approval be applied. The agencies and Town departments will continue to work with the applicants through the detailed draft plan approval process as well as the Site Plan Approval process prior to the development of the site.

Summary of Issues:

Principle of Land Use and Amendments Sought:

The principle of land use and uses permitted on this site are determined through the Town's Official Plan. In the case of this particular development, as previously noted, the lands are designated Residential Area, and are also located within an Intensification Area, and located on an Intensification Corridor (Ontario Street). The Intensification Corridor expects residential intensification to take place, and is an ideal place to do so, within close proximity to public transit and commercial uses. The proposed development meets the policies of the Town's Official Plan and provides for a dwelling type (purpose built rental apartment units) that will assist in addressing a current gap in Milton's housing stock. The amendments sought through the Local Official Plan Amendment and Zoning By-law Amendment are considered suitable for the purpose of supporting the proposed development as depicted on the concept plan.

Transition to Adjacent Uses, Building Height, and Privacy:

Concerns have been raised regarding high density development in the form of a six-storey apartment building adjacent to residential development. It is noted that high density residential adjacent to existing medium density residential and within the vicinity of low density residential development is considered to be compatible. Consideration has been, and will continue to be, considered as it relates to the built form and urban design through ongoing development approvals (i.e. Site Plan Approval). To the north of the proposed development is an existing medium density townhouse development. Fencing and landscaping will provide a transition to the 3-storey townhouses, and it is separated from the proposed building by the driveway and parking spaces. To the south of the proposed development is commercial development, which again will be buffered by fencing and landscaping, and will provide convenient amenities to future residents of the building. The two existing low density neighbourhoods are located to the west and east of the proposed site. To the west, the building is set back significantly from the rear yards on Valleyview Crescent by the large Ontario Street Right-of-Way. To the east, the building is setback significantly from the rear yards on Gowland Crescent by the large natural heritage system which will be conveyed to the Town.



Report #: DS-030-23 Page 9 of 10

Discussion

Property Values:

The value of a property is dependent on a number of factors including the size and type of property, market trends, location, etc., and is not limited to the impact of surrounding land uses. As a result, case law has demonstrated that property value is not considered to be a planning issue.

Traffic Impacts:

An increase in traffic as a result of the proposed development is expected as the lands are currently used for three single detached dwellings, and intensification of the site is proposed. Additionally, Ontario Street is a major arterial road that is built to accommodate large volumes of traffic, including additional traffic from other development areas in Milton, regardless of this development.

A Traffic Impact Study has been submitted and reviewed by both Regional and Town Engineering Staff, which includes forecasted traffic volumes associated with the proposed development, as well as existing and proposed development within the vicinity. Staff are satisfied that Ontario Street can accommodate the proposed traffic volumes anticipated from this site.

As noted above, a Parking Justification Study was also submitted and reviewed by Town Engineering Staff, which found the parking rates proposed to be sufficient. Among the conclusions identified in the report, it is noted that the resident parking spaces will be unbundled, which means that residents of the apartment building will be required to purchase/rent parking spaces separate from their unit. This means that residents will be aware of the parking spaces available to them at the time of leasing their units, and should a parking space not be required by the resident, will be available to other tenants in the building.

Noise and Noise Attenuation along Ontario Street:

A petition was circulated to Town Staff and Councillors regarding a noise wall along the exterior lot lines of the properties backing on to Ontario Street from Valleyview Crescent. It is noted that a noise wall to address noise from Ontario Street traffic is beyond the scope of the proposed development. As noted above, Ontario Street is a major arterial road that is expected to accommodate large volumes of through Town.

Conclusion: Staff is satisfied that the Plan of Subdivision as shown in Appendix 1, subject to the required conditions of Draft Plan Approval, Local Official Plan Amendment No. 73 and Special Policy Area 49 attached as Appendix 2, and the site-specific Zoning By-law Amendment and associated provisions attached as Appendix 3, will conform to Provincial, Regional and Town land use planning policy and achieves acceptable engineering and design standards. The proposed development will offer purpose built rental apartment dwelling units that will assist in accommodating housing needs and filling a gap in Milton's



Report #: DS-030-23 Page 10 of 10

Discussion

current housing stock. Therefore, staff recommends approval of the Official Plan and Zoning By-law Amendments as well as the granting of Draft Plan Approval by the Commissioner of Development Services for the proposed Plan of Subdivision.

Financial Impact

None arising from this report.

Respectfully submitted,

Jill Hogan

Commissioner, Development Services

For questions, please contact: Mollie Kuchma, MSc, MPA, Phone: Ext. 2312

MCIP, RPP, Senior Planner

Attachments

Figure 1 - Location Map

Figure 2 - Site Concept Plan

Figure 3 - Proposed Elevation

Appendix 1 - Draft Plan of Subdivision

Appendix 2 - Official Plan Amendment & Schedule I1

Appendix 3 - Zoning By-Law Amendment & Schedule A

Appendix 4 - Public Comments

Approved by CAO Andrew M. Siltala Chief Administrative Officer

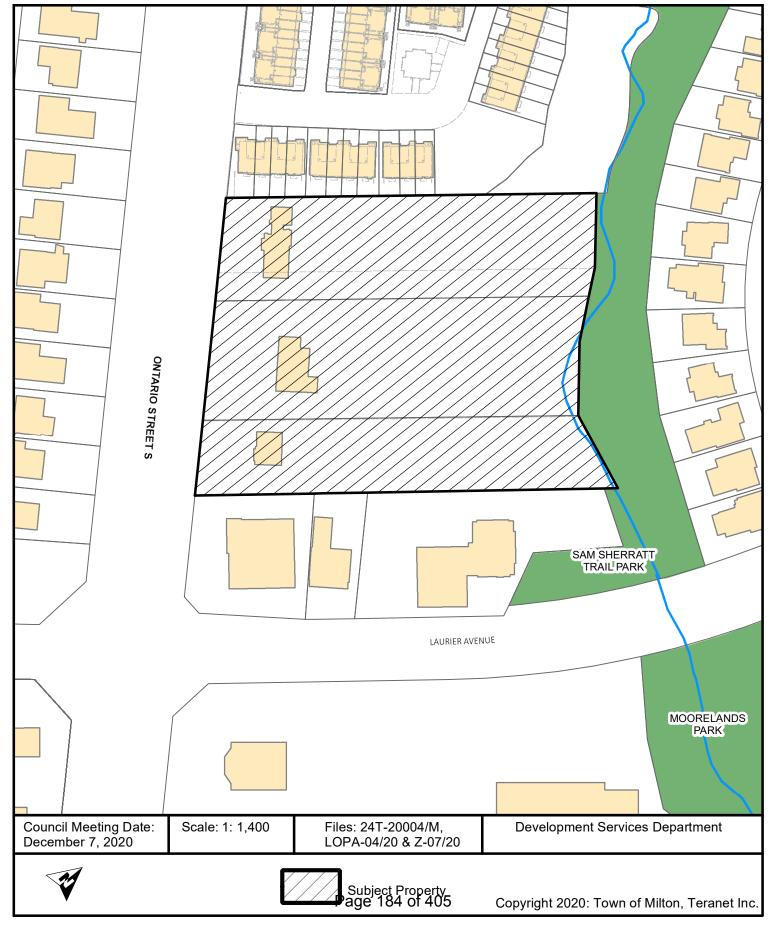
Recognition of Traditional Lands

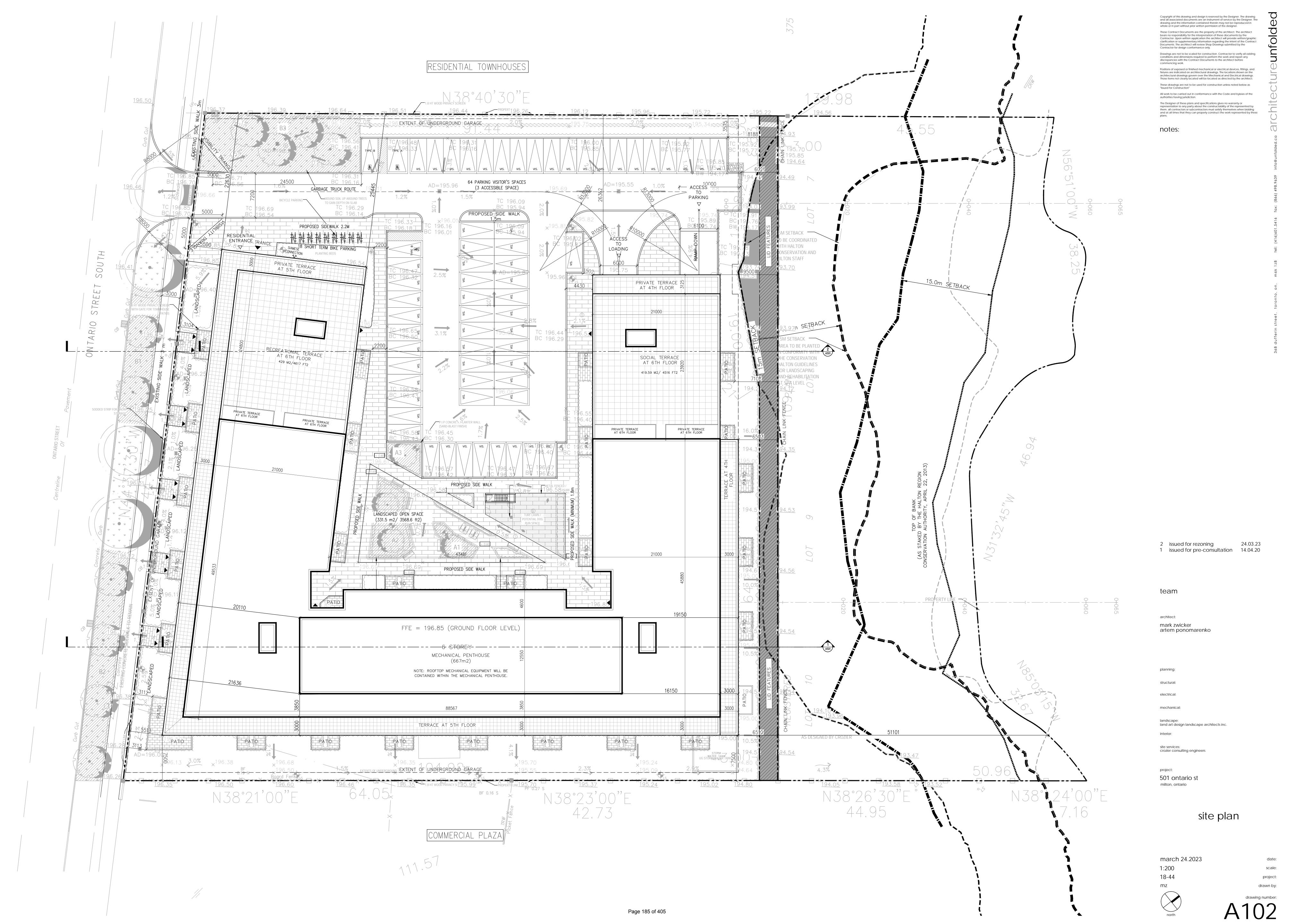
The Town of Milton resides on the Treaty Lands and Territory of the Mississaugas of the Credit First Nation. We also recognize the traditional territory of the Huron-Wendat and Haudenosaunee people. The Town of Milton shares this land and the responsibility for the water, food and resources. We stand as allies with the First Nations as stewards of these lands.



FIGURE 1 LOCATION MAP









2 issued for rezoning 24.03.23 1 issued for pre-consultation 14.04.20

team

architect: mark zwicker artem ponomarenko

> anning: ructural:

lectrical:

landscape: land art design landscape architects inc.

site services: crozier consulting engineers

project:
501 ontario st
milton, ontario

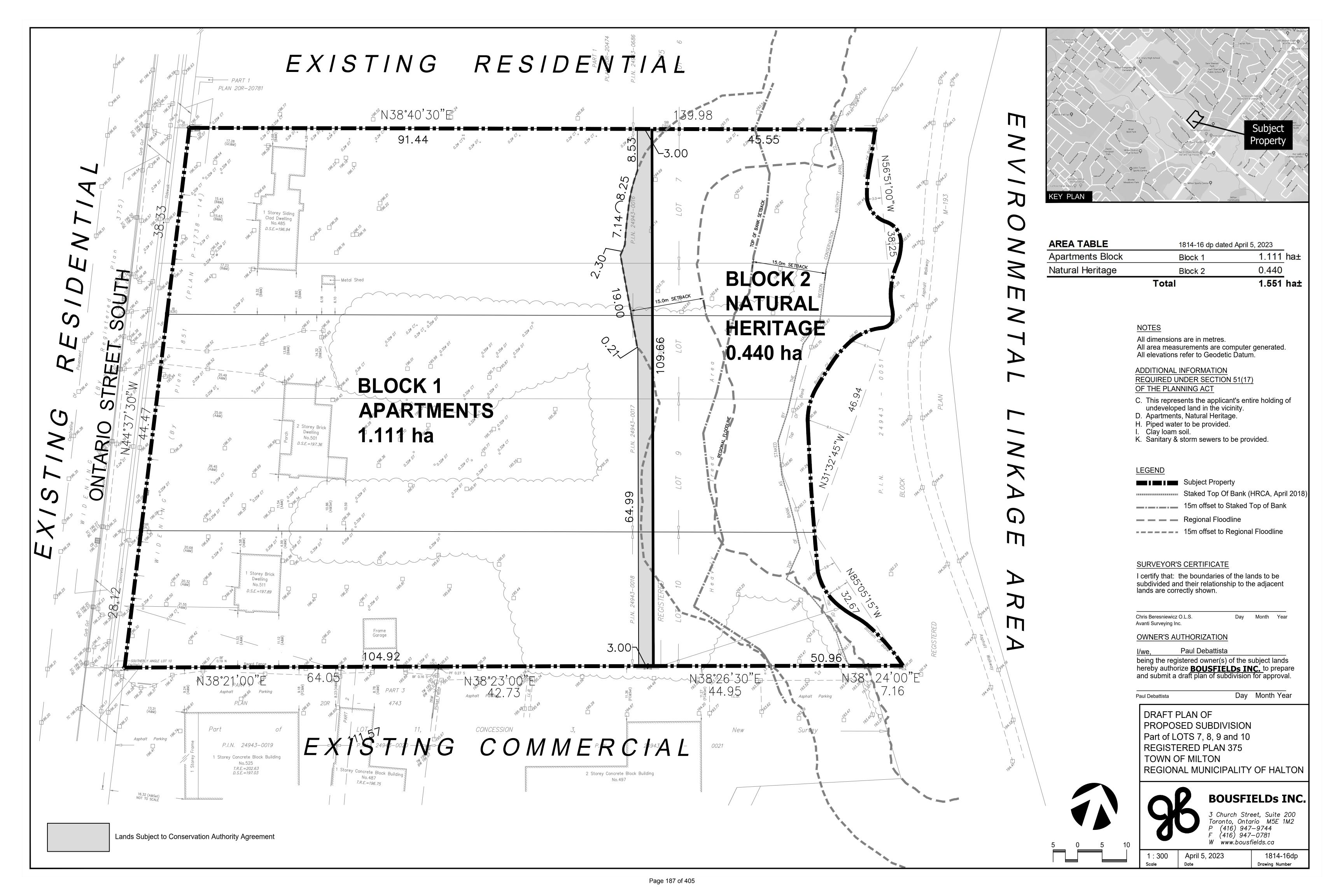
south west view rendering

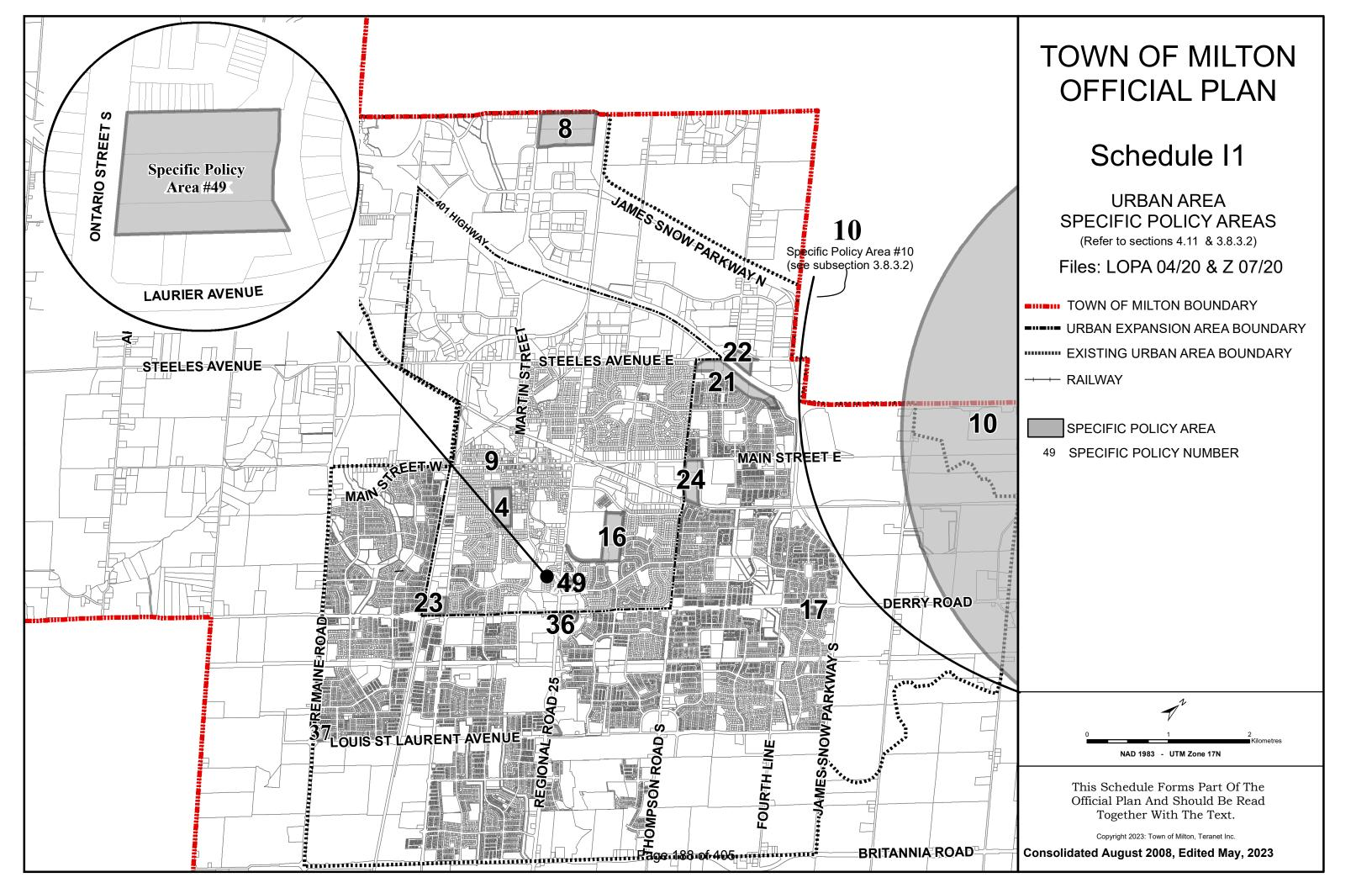
march 24.2023

n.t.s

18-44

pro
drawing num



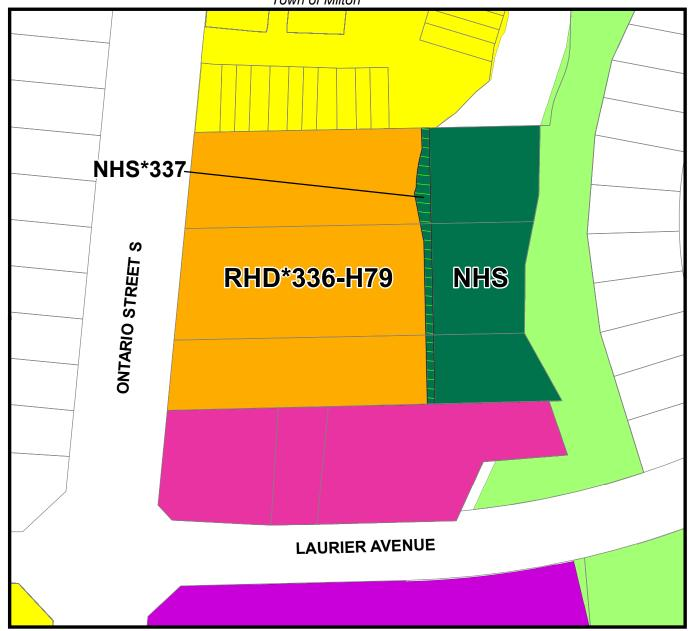


SCHEDULE A TO BY-LAW No. -2023

TOWN OF MILTON

PLAN 375 LOT 7, 9 & 10 TOWN OF MILTON

Town of Milton



THIS IS SCHEDULE A
TO BY-LAW NO.______ PASSED
THIS __ DAY OF ______, 2023.

RHD*336-H79 - High Density Residential 1
Zone Special With a Holding

NHS - Natural Heritage System

NHS*337 - Natural Heritage System
Zone Special

24TLOPA-04

24T-20004/M, LOPA-04/20 & Z-07/20

THE CORPORATION OF THE TOWN OF MILTON

BY-LAW XXX-2023

BEING A BY-LAW OF THE TOWN OF MILTON TO ADOPT AN AMENDMENT TO THE TOWN OF MILTON OFFICIAL PLAN PURSUANT TO SECTION 17 OF THE PLANNING ACT, AS AMENDED, IN RESPECT OF THE LANDS LEGALLY DESCRIBED AS PART OF LOTS 7, 8, 9 & 10, REGISTERED PLAN 375, TOWN OF MILTON, REGIONAL MUNICIPALITY OF HALTON (FILE NO. LOPA 04/20).

The Council of the Corporation of the Town of Milton, in accordance with the provisions of Sections 17 and 21 of the *Planning Act* R.S.O.1990, c. P.13, as amended, hereby enacts as follows:

- 1. Amendment No. 73 to the Official Plan of the Town of Milton, to amend Schedule I1 of the Town of Milton Official Plan to provide for permission to allow for an increase in density, at lands legally described as Part of Lots 7, 8, 9 & 10, Registered Plan 375, Town of Milton, consisting of the attached maps and explanatory text, is hereby adopted.
- 2. Pursuant to Subsection 17(27) of the *Planning Act*, R.S.O. 1990, c. P. 13, as amended, this Official Plan Amendment comes into effect the day after the last day for filing a notice of appeal, if no appeal is filed pursuant to Subsections 17 (24) and (25). Where one or more appeals have been filed under Subsection 17 (24) or (25) of the said Act, as amended, this Official Plan Amendment comes into effect when all such appeals have been withdrawn or finally disposed of in accordance with the direction of the Ontario Land Tribunal.
- 3. In the event that the Regional Municipality of Halton, being the Approval Authority, has declared this Official Plan Amendment to not be exempt, the Clerk is hereby authorized and directed to make application to the Approval Authority for approval of the aforementioned Amendment Number 69 to the Official Plan of the Town of Milton.

PASSED IN OPEN COUNCIL ON MAY 29, 2023

	Mayoı
Gordon A. Krantz	
	Town Clerk
Meaghen Reid	

AMENDMENT NUMBER 73

TO THE OFFICIAL PLAN OF THE TOWN OF MILTON

Part of Lots 7, 8, 9 & 10, Registered Plan 375

Town of Milton

(Town File: LOPA-04/20)

AMENDMENT NUMBER 73

TO THE OFFICIAL PLAN OF THE TOWN OF MILTON

- PART 1 THE PREAMBLE, does not constitute part of this Amendment
- PART 2 THE AMENDMENT, consisting of the following text constitutes Amendment No. 73 to the Official Plan of the Town of Milton

PART I: THE PREAMBLE

THE TITLE

This amendment, being an amendment to the Official Plan of the Town of Milton shall be known as:

Amendment No. 73
To the Official Plan of the Town of Milton
(Part of Lots 7, 8, 9 & 10, Registered Plan 375 Town of Milton
Town File: (LOPA 04/20)

PURPOSE OF THE AMENDMENT

The purpose of this amendment is to add Specific Policy Area 49 to the lands legally described as Part of Lots 7, 8, 9 & 10, Registered Plan 375, Town of Milton.

LOCATION OF THE AMENDMENT

The subject lands are located on the east side of Ontario Street South, and are known municipally as 485, 501 and 511 Ontario Street South. The lands are legally described as Part of Lots 7, 8, 9 & 10, Registered Plan 375, Town of Milton.

BASIS OF THE AMENDMENT

The proposed amendment would permit an increase in density for the subject lands. The developable portion of the lands are approximately 1.11 ha in size, and located on the east side of Ontario Street South, within an Intensification Area and along an Intensification Corridor. The application proposes a maximum residential density of 267 units per net hectares, based on the proposed 296 apartment units. The current allowable density in the residential area for high density development is 150 units per net hectare.

PART II: THE AMENDMENT

All of this part of the document entitled Part II: THE AMENDMENT consisting of the following text constitutes Amendment No. 73 to the Town of Milton Official Plan.

DETAILS OF THE AMENDMENT

The Official Plan of the Town of Milton is hereby amended by Official Plan Amendment no. 73 pursuant to Section 17 and 21 of the Planning Act, as amended, as follows:

1.0 Map Change

1.1 Amending Schedule I1 – "Urban Area Specific Policy Areas" by adding Special Policy Area No.49 to the lands known legally as Part of Lots 7, 8, 9 & 10, Registered Plan 375, Town of Milton.

2.0 Text Change

- 2.1 Adding the following text to Section 4.11 "Specific Policy Area":
 - 4.11.3.49 The land identified as Specific Policy Area No. 49 on Schedule I1 of this Plan, being the lands legally known as Part of Lots 7, 8, 9 & 10, Registered Plan 375, on the east side of Ontario Street South, north of Laurier Avenue, are permitted to allow up to 267 units per net hectare for the purpose of high density residential development.

End of text

Tammy Howe

From: William Barlow

Sent: Sunday, February 7, 2021 3:28 PM

To: Barb Koopmans

Cc: Debbie Johnson; insidehalton@metroland.com; bsadewo@metroland.com; Gordon A.

Krantz; Kristina Tesser Derksen; Rick Malboeuf; Mike Cluett;

Rick DiLorenzo; Zeeshan Hamid; Sameera Ali; John Challinor II

Subject: Proposed development 501 Ontario Street

Dear all,

While I have previously written about the proposed apartment building development at 501 Ontario Street and I spoke at the statutory meeting of the Milton Council on January 18th, 2021, I would like to add some additional thoughts and opinions. I understand that the recommendations and decisions about this project will be made soon.

The main thoughts that I previously expressed still stand, that the height, density and character of the proposed building are not appropriate to this site and will detract from the generally very pleasant mature neighbourhoods of Bronte Meadows and Timberlea.

As you are no doubt aware, in this current pandemic many people are migrating from Toronto to the surrounding areas including Milton. The reason is to get more indoor space to work from home and outside space, as even High Park is now overcrowded. These migrants are not seeking small apartments in highly concentrated living quarters, what they are seeking is a place with more space and their own entrance door, not hallways and elevators where risk of infection is high. While this pandemic is hopefully a temporary situation it will not be the last one and likely not a hundred years until the next one as many draw parallels from the Spanish flu of a century ago. We did have close calls with SARS and MERS in the recent past and the Polio epidemic was a very serious situation 60 odd years ago. Things will not go back to the way they were, it will be a new normal as this experience will stay in our mind for many years to come.

I still cannot understand the consideration of this density, 297 units on 1.3 hectares in low density neighbourhoods. On the assumption of 1.5 residents per unit, 445 total residents, this is 343 residents per hectare (297 X 1.5 / 1.3 = 343). If the justification is the wishes of the Province of Ontario, Places to Grow legislation, then why is it that Maplehurst, a Provincial Institution, set on 43 hectares for 1,500 residents is 35 residents per hectare, about one tenth of the density proposed for 501 Ontario Street? I am not suggesting that anyone take away space from the residents of Maplehurst but I really question our priorities when we propose a rental for profit building adjacent to two low rise low density protected mature neighbourhood should be ten times the density of this Province of Ontario Correctional institution. The other Province of Ontario residential facility in Milton is the E. C. Drury School for the Deaf which is a fraction of the density of Maplehurst. Again, I don't wish to take away space from either institution but I just want to show this for density comparison purposes. To house regular citizens at this very high density is unwise, especially in a low rise low density neighbourhood and is clearly unnecessary! We do not need to ruin the character of our nice residential areas for this high density apartment building. Perhaps Milton should push back at the Ontario Government as this appears to be a double standard in terms of population density.

It also annoys me to no end that there is no infrastructure contribution by these infill developments. The Developers of the existing mature neighbourhoods and newer greenfield developments had to provide space for parks, trails, drainage ponds, schools, etc. and the price was passed on to the home purchaser. The infill

development residents will essentially use what we paid for in the price of our houses without any contribution at all. While this isn't High Park, the walking trails and taboggan slopes are really busy these days. Just take a look at the crowds near Food Basics or by 16 Mile Creek on Commercial Street these days.

So, again, please do not approve a density increase or allow the Milton Official Plan be violated with this proposed development. Perhaps the developer can be moved to making another townhouse development proposal rather than what is currently tabled.

Whatever development is approved for this area please ensure that a good buffer of trees are planted that may shield some of the noise, light and vision for the residents of the adjacent houses. The "Social or Recreation deck on the roof" is not something that should be allowed for noise, lighting and neighbours privacy. At the adjacent Bucci development that has been an ongoing construction site for more than 5 years, only a few trees have been planted near the children's recreation area and the promised fence to the creek has still not materialized. At least a large crane was not required to build the Bucci townhouses but it will be required for the proposed structure at 501 Ontario Street if approved, not something we want towering over us.

All we want is the continued quiet and peaceful enjoyment of where we have lived for more than 40 years.

Sincerely, Bill & Sandra Barlow

From: William Barlow

Sent: Monday, December 14, 2020 8:46 PM

To: insidehalton@metroland.com;

bsadewo@metroland.com; Gordon A. Krantz

<Gordon.Krantz@milton.ca>; Colin Best

<Colin.Best@milton.ca>; Kristina Tesser Derksen

<Kristina.TesserDerksen@milton.ca>; Rick Malboeuf

<Rick.Malboeuf@milton.ca>; Mike Cluett

<Mike.Cluett@milton.ca>; Rick DiLorenzo

< Rick.DiLorenzo@milton.ca >; Zeeshan Hamid

<Zee.Hamid@milton.ca>; Sameera Ali

<Sameera.Ali@milton.ca>; john.challinor@milton.ca

Cc: Barb Koopmans < <u>Barb.Koopmans@milton.ca</u>>

Subject: Proposed development 501 Ontario Street
As many of you are working from home
due to the COVID-19 pandemic I have
chosen to email my letter of concern
regarding this development proposal. I
would be delighted if this or an edited
version of it, were published in the
Canadian Champion. Please also feel
free to share this letter with any interested
party.

William T Barlow

November 17, 2020

To: Mayor Krantz, Milton Councillors & Milton Champion c.c. Barb Koopmans, Commissioner Of Planning Development Town of Milton Dear All.

I was glad to read in the November 12, 2020 Milton Canadian Champion piece by Bambang Sadewo that in October of this year that the Interim Control By-law was passed by Milton Council to protect the mature neighbourhoods of Milton including Downtown, Dorset Park, Bronte Meadows and Timberlea. Essentially this legislation is a temporary measure to prevent more inappropriate buildings that are not in character with these neighbourhoods. This will give time to draft better and more permanent legislation so that we can live in these areas of our town without the threat of it being assaulted by monstrous buildings that take away the charm of these pleasant residential areas of our town. Well done town planners, Mayor and Councillors to represent the values of the town that most residents have. In this article Barb Koopmans, Commissioner of Planning Development is quoted, "So by maintaining the existing heights, we're not creating any new situation that would be contrary to the new provisions that we may be bringing forward."

Unfortunately in this same month we saw a proposal for a new development at 501 Ontario Street, a 6/7 storey, (6 storey at the street and 7 storey near the creek), apartment building of 297 small rental units where currently three detached houses are now. This is a 99 time density increase proposal right in between Bronte Meadows and Timberlea, predominantly low rise residential housing. The proposed building is much higher than

anything in these residential areas. If this is built the residents of the upper floors will be able see into the backyards of the houses on the Ontario Street side of Valleyview and the valley side of the Gowland Crescent houses. For comparison the adjacent Bucci development of townhouses and stacked townhouses is 151 units on 8 house lots, less than 20 times the density but approaching 70 units per net hectare. As fate would have it the east side of this proposed structure includes a social deck on top of the building which will overlook the backyards of some Gowland Crescent residents including the backyard of our local Councillor John Challinor II. Now one may think that a member of the council would push back on such an intrusive development, however, as John lives so close to the proposed development he is deemed to be in conflict of interest on this proposal and will not be able to weigh in on this matter or vote on it when the statutory meeting comes to the Milton Council on January 18th, 2021. So if anyone has objections to this proposal then you should voice your opinion to the planning department and the other members of Milton Council. While it may seem like this is a straightforward issue that the Planning Department and the Council can just vote against and that life would just move on without anything being built to replace these three houses, but it is not that simple. Several years ago the Ontario Government required our Town and others to increase the density of housing within the existing developed area of town which required the planning department and the Council to approve areas of development intensification. The subject area has been designated for development intensification, so

developers have bought these houses with the expectation that they can build to support this intensification. So just saying no to this development will not prevent development as the land is already earmarked for development.

So what is a reasonable compromise? From my perspective the development should not be any higher than any building in the area, so no more than 4 Storey and that the density should not exceed the existing zoning of 70 units per net hectare.

The Planning Department and Council should tell the developer to go back to the drawing board to propose something in keeping with the character of the neighbourhood as the planning guideline of the Town requires. Please, please, please do NOT approve the increase in height and density for this development. Interestingly, the developer seems so confident of the plan that a google search on 501 Ontario Street, Milton shows pictures of what is proposed as a fait accompli, 297 rental apartments targeted to seniors.

Proceeding with this building would seem to fly in the face of protecting our neighbourhoods, now we cannot build a huge house on our lot but we can take out three houses and put in a 7 storey apartment building with 297 units adjacent to our protected neighbourhoods. This just seems so inconsistent and wrong! If other residents of the neighbourhood think that this development proposal is inappropriate then please let the Planning Department and Milton Council members know ASAP. I do not know the format of the statutory council meeting in these COVID-19 times, I do not know if public attendance will be permitted. So please write, call or email these decision makers.

Sincerely	,		
William T.	. Barlow		

Tammy Howe

From: caramel 3

Monday, June 8, 2020 1:18 PM Sent:

To: Natalie Stopar

Notice of Complete Application - 485, 501, 511 Ontario Street Subject:

The proposal is for 297 units, increased from 230, accessed from Ontario Street. That's a lot of traffic in that intersection already for 230, never mind an additional 25%. If it's only access from Ontario street, I can foresee a lot of accidents, a lot of U-turns being done, and a huge backlog on Ontario Street where there are quite a few stoplights with little space between, especially from Laurier to Derry.

I can see that getting in and out of Town at the south will be a mess in the future.

Tammy Howe

From: JEMCOR

Sent: Wednesday, January 6, 2021 9:52 AM

To: Mollie Kuchma

 Subject:
 24T-20004/M & Z-07/20 & LOPA-04/20

 Attachments:
 Milton Delegate form001.pdf; ATT00001.htm

Importance: High

Ms. Mollie Kuchma Senior Planner Town of Milton

Dear Ms. Kuchma,

We are registering our intention to participate in the proceedings and discussion concerning the application of the Village Development Inc. to construct a U-shaped six (6) storey apartment building in 485, 501 & 511 Ontario Street South.

Our reason for participating in the proceedings regarding this specific project is that our property is located in Laurier Avenue which is directly abutting with the proposed apartment building and as such our property consists of a 2-storey Medical and Dental building will be adversely affected by the intended construction.

Initially, we would like to request for copies of the associated planning report; proposed Plan of Subdivision; Official Plan Amendment and Zoning By-Law Amendment.

Furthermore, we were trying to fill out the "delegate form" and click on SUBMIT, but it gave us this message - Oops! Something is not right Sorry, a CSRF error has occurred. Your request cannot be processed.

Because our request cannot be processed, we are providing you copy of our filled out DELEGATE FORM application.

Kindly take note that we are expressly requesting the Town of Milton to remove our personal information. Thank you for your consideration.

Stay safe. God bless.

Cornelio & Jemelisa Azarcon Property Owner January 26, 2021

Barbara Koopmans
Commissioner, Planning & Development
The Corporation of the Town of Milton
Victoria Park Square
150 Mary Street
Milton, Ontario
L9T6Z5

Dear Barbara,

My name is Bruce Mayer. I live at ______. I am writing you this letter regarding the development being proposed by Village Developments Inc. at 485, 501 and 511 Ontario Street South. I would like the following suggestions to be proposed to support the integrity of our community.

- Maximum height (4) storeys to keep with existing tree line.
- Roof type flat.
- All of residence parking be under ground, visitors parking above ground only.
- No rooftop access for tenants. (Deck, Patio, lounging area)
- Exterior brick and covering grey or black.
- Building set as close to Bronte as possible to keep as much of existing trees as possible on back of property.
- Shielded parking lot lighting.
- Restriction on waste management bins and timing of weekly pick-up.
- Noise restriction and posting of same outside building.
- Posted restrictions on access to conservation property and creek.
- Additional tree plantings around property. (As much as possible)
- Berm width and berm height. (As high as possible)
- Fencing on berm. Tree line on berm.
- Tree line and fencing on berm.
- Addition of a traffic light due to the influx of development within the Ontario and Derry area

In closing, I hope that these suggestions will be considered in the proposed development. I look forward to hearing from you.

Sincerely,

Bruce Mayer

Tammy Howe

From: Sent:	L Peresan Monday, January 25, 2021 3:06 PM	
To:	John Brophy	
Cc:	Kristina Tesser Derksen; Meaghen Reid;	Colin Best;
	Mollie Kuchma	

Re: Valleyview Cres Resident petition for road noise abatement

Hello everyone,

Subject:

My name is Laura Peresan and I reside at regards to the sound wall concern.

In 2019, Milton approved a sound wall along Steeles Ave East. This project was estimated to cost just over \$1 million dollars. https://www.miltonnow.ca/2019/07/17/noise-wall-project-approved-in-milton/ Who paid for the completion of this project as I feel this would be similar to what the residents on Valleyview are requesting? Furthermore, what were the findings of a noise study for this project? Have there been any follow-up noise studies completed after the wall was created to compare the noise level?

Has the town of Milton explored other options for noise management? Many other municipalities have changed the type of asphalt used in high traffic areas such as upgrading to rubberized asphalt. Using upgraded rubberized asphalt, some road ways have seen a 12-decibel reduction in noise.

I also would be interested to know if a by-law will be created to manage the speed and type of traffic along Ontario street. Will there be a weight limit to the vehicles allowed to traverse Ontario St? Will there be restrictions on air braking?

The proposal to change the zoning from low to medium density is on the shoulders of the town. The residents should not be asked to bear the cost of this collateral damage.

Moreover, Milton purports to be progressive in environmental initiatives, however the decimation of all the trees along Ontario street runs counter to this ideal. Is there any recourse available with Conservation Halton that would allow these trees to be saved? Killing these trees is contributing to the death of Milton's character.

I think we all understand that towns grow and things change but this project is too much - there is no proper infrastructure or neighborhood protection in place. Ontario and Laurier will be too busy and frankly, it will be extremely dangerous. I am petrified to let my children even cross that intersection as it is. I can't even imagine what it will be like in 2 years if this project goes as planned.

-Laura Peresan

On Mon, Jan 25, 2021 at 10:52 AM John.Brophy@milton.ca < John.Brophy@milton.ca > wrote:

It's a good point. I will ask how the noise experts have been dealing with that.

Thanks,



John Brophy, P.Eng. Director, Infrastructure 150 Mary Street, Milton ON, L9T 6Z5 905-878-7252 x2516 www.milton.ca

Confidentiality notice: This message and any attachments are intended only for the recipient named above. This message may contain confidential or personal information that may be subject to the Municipal Freedom of Information Act and must not be distributed or disclosed to unauthorized persons. If you received this message in error, please notify the sender immediately. Thank you for your assistance.

From: Kristina Tesser Derksen < Kristina. Tesser Derksen@milton.ca >

Sent: Monday, January 25, 2021 10:42 AM

To:

John Brophy

<<u>John.Brophy@milton.ca</u>>; Colin Best <<u>Colin.Best@milton.ca</u>>; Meaghen Reid <<u>Meaghen.Reid@milton.ca</u>>;

Mollie Kuchma

<Mollie.Kuchma@milton.ca>

Subject: Re: Valleyview Cres Resident petition for road noise abatement

Okay, that's a fair point. But aside from waiting until things are back to normal, I am not sure how to fix that. May e we can factor in historical traffic volumes to get a true picture.

John, do you have any thoughts on how to address the decrease in traffic during COVID, seeing as it may result in a misleading conclusion on the noise level?



Hi Steve and all,

Kristina Tesser Derksen

Town Councillor Ward 1 150 Mary Street, Milton ON, L9T 6Z5 905-691-8988 www.milton.ca

From: Sent: January 24, 2021 5:49 PM	
To: Kristina Tesser Derksen	
Cc:	; John Brophy; Colin Best; Meaghen Reid;
	; Mollie Kuchma
Subject: Re: Valleyview Cres Resid	dent petition for road noise abatement
Kristina,	
My other concern is they are d know the sound is 10 x worse?	oing a noise study during covid while the country is locked down. Do they
Melanie Porter	
Sent from my iPad	
On Jan 24, 2021, at 4:51 PM, "I wrote:	Kristina. Tesser Derksen@milton.ca" < Kristina. Tesser Derksen@milton.ca >

Firstly, we are all troubled by the CN decision, but there are avenues that are being explored and it does not seem that this is the end of the road for this journey. That being said, not only are Colin and I the counsillors for the Tremain area, but we also both live a stone's throw from Tremaine Road, so we are well aware of the potential impacts.

A few points I want to address, because I don't want you to think we are ignoring you.

Back to the Ontario St. noise: Colin and I did meet with John and our commissioner of planning to go over what the options are. As John spelled out in his email, there are regulations that dictate how this type of work is addressed. And as I mentioned in a previous email to you all, there is going to be some cost born by homeowners. Those are the realities we all need to face if we want to move ahead. Melanie, you mentioned that there was a previous discussion with the developer and that he offered to cover the cost. I'd like some more details on that conversation, so if whoever spoke to him could get in touch with me, I'd appreciate it.

The Developer's offer aside, one of the concerns I raised to John was the material of the fence. Firstly, I wonder if there's any actual scientific evidence that shows concrete mitigates soundwaves better than wood. I've done a little bit of initial research, and while masonry is described as "ideal", wood is listed as also an excellent option. John explained to me directly, and also in his email, that once a noise study is carried out, we will know what material is required to bring the sound within the acceptable decibel level.

As John also explained, there has to be an agreement from home owners to accept sharing of the cost. John is working to get some dollar amounts together for you. I understand that you will not commit to something if you don't know the amount. That is reasonable, and I fully support that.

I expect that, within the coming weeks, we will have some numbers to share from which you can make a more informed decision on the revised petition. Until then, if someone can provide me with the information I've asked for above (details on conversation with developer, and evidence in material suitability), that'd be appreciated.

Thanks,
-Kristina

<esig_cb7daa72-4770-4979-b68f-eed4c3985ef2.png>

Confidentiality notice: This message and any attachments are intended only for the recipient named above. This message may contain confidential or personal information that may be subject to the Municipal Freedom of Information Act and must not be distributed or disclosed to unauthorized persons. If you received this message in error, please notify the sender immediately. Thank you for your assistance.

From:

Sent: January 24, 2021 10:52:30 AM

To:

Cc: John Brophy; Colin Best; Kristina Tesser Derksen; Meaghen Reid;



Subject: Re: Valleyview Cres Resident petition for road noise abatement

So Mr. Brophy, Mr. Best, Ms. Tesser-Dirksen and Mr. Gill,

Now what!

https://www.insidehalton.com/news-story/10314445-controversial-cn-intermodal-hub-inmilton-gets-green-light-from-federal-government

Already, trucks carrying rail containers are the worst for noise and vibration impact to our homes. Now we are going to have a steady stream of them through the Town and behind our homes on the way to the 401. Wait you say, these trucks will be diverted to to Tremaine Road? Let's bring in the Councillors from the Wards bordering Tremaine and see what they have to say?! After all, there appears to be some disparity from what new Miltonian neighbourhoods receive verses long standing residential areas?

And just an FYI Mr. Brophy when is the last time the Town, Region etc. Used red cedar for fences? It would appear it's time for your bi-law to be updated!

No more B.S.!

Steven Porter

On Jan 22, 2021, 4:12 PM -0500,

Hi Melanie and all,

This is disgusting! The town of Milton is responsible for containing sound pollution when they continually create it. They have zero respect for their long standing residence/tax payers and seem to be quite happy to just drive us out of town. This is the only town I know of that allows full truck traffic through residential areas and they do not care about the safety concerns this presents. This is not about just sound mitigation, this is also about protecting our families. Milton politicians do not care!.... lets just allow over a 1,000+ trucks a day to barrel through a residential road at 60-80 km h at all hours of the day, and add thousands of more cars with new high rise buildings that do not have proper road management. The concrete fence is not only to protect our health, it is also to protect our property from cars and or trucks from coming through our yards if there is an accident. Again Milton politicians

do not care! They do not seem to care that the sound levels in our yards is pushing 110db, which will absolutely increase by putting a 6 storey wall (building) across the street, which
their engineers/city planners have not figured out that sounds bounces off buildings yet and
can add another 10-20db's and this is on the builder!

I do not feel we need to amend the petition at all! This needs to be paid in full by the town and or combined with the builder and this needs to happen before building starts.

We need to talk about signs on the back sides of our fences in protest, we need to look at getting the press involved and we may need to look at expanding this petition beyond our street and look for support from all ontario street residences regarding the truck traffic, which creates massive safety concerns and sound pollution on all of Ontario Street.

Again, if anyone is interested in a sign, I will get some pricing in the coming weeks.

Colin and Kristina, please do your jobs and fight for your people! Do not just push paper across the desk and say your job is done. This building will set a precedent for all other buildings that will be put up in your neighborhood. Do the work now! before it gets more out of control.

Thank you

On Thu, Jan 21, 2021 at 8:29 PM Melanie Porter <

· wrote:

Dear neighbors of Valleyview Cres,

Important please read...

The town of Milton is asking us again to pay 25% of the cost of the wall. Again with no estimate of cost. Further, stating any premium materials, IE; concreteattenuation wall, will be born by the residents with additional costs of engineering acoustics study??? This alone could cost thousands of dollars. Why are we paying for this for the builder? ...

I find it very difficult to say I will pay 25% if I don't understand how much I will be paying. This is the same thing that happened last time. I am asking all of you to send your thoughts to Mollie, Megan and John attached to this email. The builder came to our houses to see what we thought about the building, and OUTRIGHT, said he'd be willing to pay for the sound wall... I think the town needs to ask the builder for the 25%.. did the builder tell any of you? I know he told my husband, and I and said it again with our neighbors Trevor and Stephanie Hogan. Also, please note; "Currently the standard is western red cedar, however if premium materials are agreed upon by all participants, 100% of the premium costs will be apportioned to residents".... we are asking for concrete this could DOUBLE the cost to the residents... My thoughts are WHY are we paying for this when the TOWN is asking us to infringe on our privacy rights, with apprx 450 cars headlights, per day going into our backyards. As we heard on the town council meeting on Monday night, it is in the bi-laws that they wanted to preserve the character of older Milton. The councillors Kristina Dirksen and Colin Best are asking the BI-law be changed so that it conforms to meet the demands of current and future growth of Milton. This should include concrete vs red cedar. PLEASE stress you opinions and concerns. I will amend the petition, and see how many homes will be willing to pay the 25% +++++Please see below the message I received today from John Brophy. Wondering if anyone has the builders card or phone number. I would like send this email to him. He was very nice and willing to help. **Thanks** Melanie

Melanie Porter

Sent from my iPad

On Jan 21, 2021, at 9:06 AM, "John.Brophy@milton.ca" < John.Brophy@milton.ca > wrote:

Melanie, I am writing to advise that your petition for the installation of a noise wall along Ontario Street needs to be amended in order to move this forward. The policy of the Town of Milton complies with the Local Improvement section of the Municipal Act and as such needs to comply with the prescribed process outlined in the regulations.

- The Town's policy and the Local Improvement section of the Municipal Act deals with shared cost projects and your petition deals with full cost apportionment to the Town of Milton. Residents in favour of the petition need to be informed of cost sharing and sign with this in mind.
- The types of material used for the local improvement is determined during the design process to deliver the results needed to do the job. Your petition indicates a concrete wall.

I have prepared suggested wording for the petition that meets the requirements of the Act and The Town of Milton policy;

This petition is to request that the Town of Milton undertake a technical study to assess the need for a noise attenuation wall along the reverse frontage of properties on Valleyview Cres., adjacent to Ontario Street. Subject to the results of that study, that the Town design and construct said noise attenuation wall. It is understood that this project (including the initial assessment study) would be undertaken in accordance with the Local Improvement section (O. Reg. 586/06) of the Municipal Act and would be cost shared with The Town of Milton (75%) and land owners (25%) as per the legislation and Town Policy No. 68 (re: Installation – Noise Attenuation Features).

Cost sharing will include;

Engineering costs including the acoustic study, design of the wall, construction contract administration and all costs associated with construction.

Material components of the wall will be determined during the design phase of the project. Currently the standard is western red cedar, however if premium materials are agreed upon by all participants, 100% of the premium costs will be apportioned to residents.

It is understood that the approval of the project is subject to the results of an acoustic study and, if warranted, the inclusion of the required funding in the Town's Capital Budget process.

This petition will be filed with the Clerk of The Town of Milton for certification.

I have discussed this petition with the Town Clerk, Meaghen Reid and she has provided the following protocol for petitions;

"Best practices for a petition would be to have the purpose of the petition at the top of the document and space for the inclusion of the name, address and signature of each person signing the petition. Each page of the petition document should be formatted the same, so that each person signing the petition is aware of the purpose of the petition that they are signing and they know to include the required information. If you are using an electronic document or program, you will want to make sure that there is a way to include a validated or confirmed signature of each person."

I am still investigating a budget level cost for this project and will inform you when done.

Thanks,
<pre> <esig_cb7daa72-4770-4979-b68f-eed4c3985ef2.png></esig_cb7daa72-4770-4979-b68f-eed4c3985ef2.png></pre>

Tammy Howe

From:

Sent: Monday, January 18, 2021 9:01 PM

To: Mollie Kuchma

Subject: Re: Valleyview Cres Resident petition for road noise abatement

Yes please include, this is a representative of the Valleyview residents concerns. This comes from most of the 17 residents. 2 have not been included as they were renters.

Thank you Sincerely, Melanie

Melanie Porter

Sent from my iPad

On Jan 18, 2021, at 8:28 PM, "Mollie.Kuchma@milton.ca" < Mollie.Kuchma@milton.ca> wrote:

Thank you Melanie.

Just to clarify – would you also like the letter below included as part of the public record? If included as part of the public record it will be attached to the final planning report in the appendices (lesser private information). Alternatively I can speak to the questions and concerns within the letter without attaching it as an attachment. I just want to be sure to include it if that is your intention.

Thank you, Mollie



Mollie Kuchma, M.Sc. MPA MCIP RPP Senior Planner, Development Review 150 Mary Street, Milton ON, L9T 6Z5 905-878-7252 x2312 www.milton.ca

Please note that all Town of Milton administrative offices are closed from Dec. 24, 2020, and will reopen on Jan. 4, 2021. For more information regarding Town programs and services during this closure, please visit the <u>Town's website</u>.

Confidentiality notice: This message and any attachments are intended only for the recipient named above. This message may contain confidential or personal information that may be subject to the Municipal Freedom of Information Act and must not be distributed or disclosed to unauthorized persons. If you received this message in error, please notify the sender immediately. Thank you for your assistance.

From: Melanie Porter

Sent: Monday, January 18, 2021 8:22 PM

To: Mollie Kuchma < Mollie.Kuchma@milton.ca>

Subject: Fwd: Valleyview Cres Resident petition for road noise abatement

Mollie.

This is the original email including the petition of residents of Valleyview. I just want to be sure that all of our concerns are brought to council. John Barlow address most of it but I was a few mins late for the meeting so I did not know how to get a voice on the meeting.

Thank you for adding this to the meeting.

Sincerely, Melanie

Melanie Porter

Sent from my iPad

Begin forwarded message:

From: Melanie Porter <

Date: September 28, 2020 at 9:47:46 PM EDT

To: robert.thompson@pc.ola.org, parm.gill@pc.ola.org, john.brophy@milton.ca,

ombudsman@adr.ca

Cc: , kristina.tesserderksen@milton.ca, colin.best@milton.ca.

Subject: Valleyview Cres Resident petition for road noise abatement

Re: Valleyview Crescent Resident's Petition for Road a Noise Abatement

Dear Parm Gill, Robert Thompson, and Milton Ombudsman,

Further to my facebook conversation with Robert Thompson from the office of Parm Gill, MPP For Halton, we appreciate the opportunity to meet with Mr. Gill to discuss the continuing concerns of the residents of Valleyview Crescent whose homes back on to Ontario Street South. It is our opinion that for years the Region of Halton and the Town of Milton has placed a low priority on the health and safety concerns and the growing traffic noise emitted from Ontario Street South of these residents affected residents. More so now with the Town of Milton's exponential growth in it's industrial base, residential and high density residential development, there would appear to be continued disregard for the preservation of the private property rights and enjoyment of existing homeowners in areas directly affected by this growth.

In 2018 Bucci Homes started construction on 154 unit, medium density townhouse complex behind homeowners on Valleyview Crescent. At that time the residents publicly voiced their concerns to Milton Council including traffic signals for safe ingress and egress and light and sound protection from increased

traffic flow. No such controls were implemented by the town. Further, Bucci Homes (AKA- Abbey on Sixteenth) appeared to exploit the lack of infill building bylaws for infill development and even after repeated complaints to the Town's Building departments about site safety and protection (no perimeter safety fence or dirt and dust mitigation barriers). For growing on three years, dirt and use from the site ended up in our homes, in our swimming pools and on our windows and patio furniture. Further, due to the absence of policy dealing with wildlife, our street has become infested with rats, mice, skunks and the like. This is also brought about the concern of health due to the increased potential of rabies.

As previously mentioned, both the Town of Milton and the Region of Halton has made a number of attempts and petitions for a sound mitigation wall. Unfortunately, responsibility for the road known as Hwy 25 or Ontario street south, was transferred to the Town of Milton from the Region of Halton and with it any chance of sound protect. During our own 30 year residency on the street the buck has been passed from region to town and has continued for 30+ years.

In 2019 a plan of subdivision for a property at the corner of Derry and Ontario Street was approved for Briarwood (AKA Milton Towers). As part of the development proposal a noise feasibility study was conducted. See report drive.google.com/file/d/13feRr5bZ4w_t5b36eWTI2hvgrah3_BAE/view?usp-drivesdk. dated Sept 29, 2017.

In our opinions, reports like this one and 2012 traffic studies referenced by real estate developers are severely outdated and in no way reflect 2020 traffic volumes and noise levels on a major arterial road such as Ontario Street (Hwy 25) that services other major transportation routes used by both Milton residents and and businesses.

The noise feasibility report above specially demonstrates that the Decibel levels recorded were far in excess of the MOE allowable limits. Far in excess for a resident to have "Right of quiet enjoyment of our property" for which I believe is a right under law. In the study the consultant recommend a height of 5 meters for noise at the south of the development. In our observation this is most likely due to transport trucks braking and starting from a stopped position caused by the traffic lights a Derry Road and Ontario. We would like to point out that the residents of Valleyview Crescent are also subjected to the same noise levels from south bound traffic from two intersections (Laurie Avenue and Ontario Street as well as Derry and Ontario Streets).

Now, as residents we have been notified of another project going in across from our back yards for a 5-8 story high rise apartment building, with more traffic noice and light entering onto Ontario Street and coming into our backyards. Reading the developers proposal https://www.milton.ca/en/business-and-development/resources/501-Ontario/Planning--Urban-Design-Rationale-02-June-20.pdf, it has come to our attention that although all streets adjacent to the development were referred to by name when sating there would be no negative impact to these streets, Valleyview a Crescent was only referred to as "existing low rise" with NO reference to the impacts of this development.

Point of note. Guelph, Burlington and Mississauga have installed "Noise

Attenuation Barriers on Major all Roadways through residential neighbourhoods. As an example, Guelph line in Burlington, a 10ft concrete wall was installed the entire length of Guelph line to the QEW. For all property owners.

On the city of Mississauga website in 2009, the city approved 100% city funding changes to the noise attenuation. Why not Milton?

At the beginning of September 2020, following the notice of the apartment building proposal we approached all the affected residences of Valleyview Crescent and presented the option to sign a petition (attached) for the municipally fund installation of a proper sound protection (mitigation) wall in accordance with MOE guidelines for sound mitigation. There are 17 homes that back onto Ontario Street, 15 signatures by ALL owner occupied residents signing. Two owners we could not get at home.

In the petition we are requesting a concrete or resin noise barrier wall behind our homes to replace the current, town (or region) owned a 4ft chain-link fence. which collects garbage and refuse and serves no sound protection. Every wood fence seen currently facing Ontario Street, on the 17 Valleyview Cres. homes were installed paid for by the residents with no assistance from the town or Region. As we have installed our own wood fences in some cases reinstalled, we are not willing to pay for another ineffective Town, share funded WOOD fence. We want sound proofing.

Current sound levels in our back yards have been measured, by us with our own equipment, at average levels of 116 db's. The maximum guideline from the MOE is 45 dbs. We understand these are not official measurements but request the town/region provide up to date traffic studies and request an independent noise pollution study.

With Milton's continued growth plan, both commercially and residentially, the potential CN Intermodal, as well as more high density residential development and expanded industrial development that includes millions of square feet of warehousing (more transport trucks); we are asking for your help at the Provincial level to fight with us against the Town's apparent disregard and real estate developers over simplification of provincial and ministry guidelines. Our hope is you will assist us in obtaining a 100% municipally funded, noise barrier wall behind our properties and maintain the values of our properties to the same values as all other Valleyview Cres. property owners.

Respectfully, Melanie and Steve Porter , Stephanie and Trevor Hogan

<image001.jpg>

<image002.jpg>

<image003.jpg>

Melanie Porter

Sent from my iPad

October 22, 2020

To whom it may concern,

As residents of Valleyview Crescent, Milton, a residential street/neighbourhood with 17 lowrise, single family homes with rear yards immediately across Ontario Street South from the proposed development 485, 501 and 511 Ontario Street South and directly affected by this development, we have the following questions/concerns:

1) First and foremost, as one on the <u>most</u> impacted streets by the development, why has "Valleyview Crescent" not received specific mention in your Planning and Urban Design Rationale dated June 2020 other than a slight mention to "low-rise homes" in the area? Note: We two property owners of 17 home owners directly across the Ontario Street, to the west. These 17 single family, detached, low-rise homes will be directly affected by the proposed, mid-rise, apartment building.

Already existing concerns:

- Heavy traffic noise and air pollution and damaged roads. A large portion of which
 is attributed to diesel tractor trailers and tractor trains which are steadily
 increasing relative to the intense commercial/industrial growth in Milton's new
 north and east industrial corridors.
- Pedestrian safety. There is currently 0.8 km between signaled intersections and crosswalks causing pedestrian crossing in non-designated areas.
- Issues with displaced wildlife, rodents and concerns for rabies from neighbouring development(s)
- We anticipate added vehicle noise, parking overflow which will end up on our street, added light pollution into our bedroom windows and loss of any privacy in our backyards due to the overlooking height of the building.
- 2) Please clarify if this proposal is for a 6, 7 or 8 storey building as there appears to be mixed information even in your own proposal.
- 3) Where is there an existing precedent on Ontario Street or in Milton for an infill, apartment project of this magnitude as infill within an existing residential neighbourhood?
 - The existing low-rise apartments on Ontario Street north (mostly 3.5-4.5 stories) existed prior to the subdivision known as Dorset Park where proper buffering etc. was considered in the plan of subdivision. Not the other way around.
- 4) How does a 6, 7/8 story building with 297 units fit with the current Milton Official Plan together with policies 84 & 85 (4) of the Regional Official Plan? (both are below).

Milton Official Plan

"3.2.1.2 Further provides that residential intensification should be guided by the character of adjacent established neighbourhoods; be stepped back or setback; and rear or side yards abutting existing residential development shall be designed to include fencing and landscaping and other design features to mitigate noise, light and visual impacts."

Policy 84 & 85 (4) of the Regional Official Plan

"Seeks to make more official use of developed lands, housing stock and available services to increase the supply of housing while maintaining the fiscal characters of existing neighbourhoods."

- 5) Understanding that the Province's Urban Intensification Plan focuses on intensification within urban boundaries, where is the justification for going from three, low density, detached home lots to a high density, mid-rise apartment building with little regard to fitting into the surrounding residential areas?
- 6) Does the developer plan to provide protection in the form of a privacy / noise abatement wall that meets the Ministry of the Environment's recommended policies for noise and light protection for the residents directly affected by the development?

On page 40 of the report it states that the low-rise dwellings on the west (Valleyview Crescent) of Ontario Street South will not be negatively impacted for privacy, overlook or shadow.

This statement alone shows a total disregard for property owners of Valleyview Crescent. There is an existing, dilapidated, Town owned, 4ft chain link fence separating the property owners from Ontario Street South and beyond in the east. Existing wood fences on these properties are privately owned by the residents. The developer nor the Town should have the expectation of the residents to provide further adequate protection. Noise levels in the area already exceed MOE guidelines by twice the recommended levels. With a building of the proposed height and it's proximity to Ontario Street South, traffic noise will reverberate off the building and be amplified into the rear yards of the affected Valleyview Crescent property owners. An existing Complaint with Town and Provincial representatives has been put forth.

7 in existing complaint with rown and rrownicial representatives has seen put for the

7) What site protection measures for debris and dust control are to be implemented and maintained during construction?

On the Bucci Homes development to the immediate north, there has been no site protection from the construction, dust and noise whatsoever, and still doesn't. Our widows, garden furniture, plantings and pools have been riddled with dust from the site for in excess of two years without any support or investigation from Town officials and a total disregard from the builder.

8) What is proposed to control ingress and egress from the development onto an already congested and busy road?

Traffic studies do not appear to account for the exponential commercial/industrial growth, the percentage of heavy vehicle traffic using Ontario Street South as a link to the QEW, 407 and 403 in the south and vehicular traffic from the proposed high rise apartments at the SE of Derry and HWY 25 that will obviously use this route to the 401 to the north.

- 9) What protection will be provided to mitigate the light from headlights of vehicular traffic exiting the building, beaming into the bedroom and rear windows of affected Valleyview Crescent homeowners?
- 10) What measures will be implemented to protect Valleyview Crescent from overflow parking in the development?

The catwalk between Valleyview Crescent and Ontario Street in addition to and Laurier Avenue provide the most convenient (shortest) routes to the development.

We thank you in advance for addressing our concerns.

Respectfully,

Steven and Melanie Porter – Trevor and Stephanie Hogan,

c.c. Colin Best, Milton Town Council, Kristina Derksen, Milton Town Council

THE CORPORATION OF THE TOWN OF MILTON

BY-LAW NO.XXX.2023

BEING A BY-LAW TO AMEND THE TOWN OF MILTON COMPREHENSIVE ZONING BY-LAW 016-2014, AS AMENDED, PURSUANT TO SECTION 34 OF THE PLANNING ACT IN RESPECT OF THE LANDS DESCRIBED AS PART OF LOTS 7, 8, 9 & 10, REGISTERED PLAN 375, TOWN OF MILTON, REGIONAL MUNICIPALITY OF HALTON (VILLAGE DEVELOPMENTS INC.) – TOWN FILE - Z-07/20

WHEREAS the Council of the Corporation of the Town of Milton deems it appropriate to amend Comprehensive Zoning By-law 016-2014, as amended;

AND WHEREAS the Town of Milton Official Plan will provide for the lands affected by this By-law to be zoned as set forth in this By-law upon the approval of Official Plan Amendment Number 73.

NOW THEREFORE the Council of the Corporation of the Town of Milton hereby enacts as follows:

- 1. THAT Schedule A to Comprehensive Zoning By-law 016-2014, as amended, is hereby further amended by changing the existing Residential Low Density (RLD) zone and Natural Heritage System (NHS) zone symbol to the to a new site-specific Residential High Density with a Holding (RHD*336-H79), site specific Natural Heritage System (NHS*337) and Natural Heritage System (NHS) zone symbols on the lands shown on Schedule A attached hereto.
- **2. THAT** Section 13.1 of Comprehensive By-law 016-2014, as amended, is hereby further amended by adding subsection 13.1.1.336 as follows:

Notwithstanding any provisions of the By-law to the contrary, for lands zoned site-specific Residential High Density (RHD*336) zone, the following standards and provisions shall apply:

- a) Special Zone Standards:
 - i. Maximum number of units 296
 - ii. Maximum lot coverage 42%
 - iii. Minimum front yard setback 5.5 metres
 - iv. Minimum rear yard setback 6.5 metres
 - v. Minimum interior side yard setback 7.5 metres

Page 1 of 5 of By-law XXX-2023

- vi. Maximum building height 6 storeys to a maximum height of 22.0 metres, as measured from established grade to the top of parapet and exclusive of a mechanical penthouse with a maximum height of 6 metres above the roof surface.
- vii. Minimum residential unit parking rate of 1.0 spaces per residential unit
- viii. Minimum visitor parking rate of 0.25 spaces per residential unit
- ix. Grade related patios shall be permitted within the minimum front yard setback, minimum side yard setback and minimum rear yard setback
- x. A privacy screen no higher than 1.5 metres may be permitted within the front yard
- xi. The underground parking structure is permitted to be setback a minimum 0.2 metres from a property line.
- xii. Waste storage facilities are permitted so long as they are contained within a main building
- xiii. A garbage loading space is permitted to be located partially within a building
- xiv. A loading space is permitted to be setback a minimum 17.0 metres from a side yard
- xv. One parallel parking space is permitted to be set back 1.5 metres from the main wall of a building
- xvi. A minimum of 108 bicycle parking spaces must be provided, including:
 - i. 18 short-term bicycle parking spaces located at grade
 - ii. 90 long-term bicycle parking spaces located below grade
- xvii. Notwithstanding any provisions of the By-law to the contrary, permanent window awnings and canopies are permitted to encroach a maximum of 2.5 metres into a required yard.
- **3. THAT** Section 13.1 of Comprehensive By-law 016-2014, as amended, is hereby further amended by adding subsection 13.1.1.337 as follows:

Notwithstanding any provisions of the By-law to the contrary, for lands zoned site-specific Natural Heritage System (NHS*337) zone, the following standards and provisions shall apply:

- a) The only development permitted within this zone shall be for the purpose of the installation and maintenance of the approved LID feature.
- **4. THAT** Section 13.2.1.125 of By-law 016-2014, as amended, is hereby further amended by adding the following conditions for removal of this "H79" Holding Provision:

"H79" shall not be removed until:

- a. The Owner demonstrates to the satisfaction of the Town of Milton that they will be able to achieve all proposed TDM measures outlined in the 501 Ontario Street South Parking Justification Study Update dated March 2023 by C.F. Crozier & Associates including any ongoing programming or management that may be required for program success. All costs associated with the implementation of the TDM measures are the responsibility of the Owner. The TDM measures are as follows:
 - i. The provision of a minimum of 90 long-term secure bicycle parking spaces plus 18 short-term visitor bicycle parking spaces. The long-term bicycle parking areas must be locked and have access permitted to residents only. The bicycle facilities must comply with the City of Toronto Bicycle Parking Guidelines. The bicycle parking spaces must be shown on the plans including details of the lockers/racks;
 - ii. The Owner agrees to charge for parking as a separate cost to occupants. All units are to be unbundled from parking spaces. The purchase/rental agreement between the occupant and the property owner must be provided noting the cost of a parking space and the ability for occupants to opt in or out of having a parking space;
 - iii. The Owner agrees to provide active uses at-grade along street frontages via sidewalk connectivity; and
 - iv. The provision of information packages to tenants alerting them to transit and active transportation opportunities in the area.
- **THAT** if no appeal is filed pursuant to Section 34(19) of the *Planning Act*, R.S.O. 1990, c. P.13, as amended, or if an appeal is filed and the Ontario Land Tribunal dismisses the appeal, this by-law shall come into force on the day of the passing. If the Ontario Land Tribunal amends the by-law pursuant to

Section 34(26) of the *Planning Act*, as amended, the part or parts so amended come into force upon the day the Tribunal's Order is issued directing the amendment or amendments.

PASSED IN OPEN COUNCIL ON MAY 29, 2023.

	Mayor
Gordon A. Krantz	
	Town Clerk
Meaghen Reid	