

Report To:	Council
From:	Doug Sampano, Commissioner, Community Services
Date:	June 24, 2024
Report No:	COMS-006-24
Subject:	Supporting Safe Roads In Milton - Update - 40 km/h Neighbourhoods Financial Impact, Traffic Calming Policy, Automated Speed Enforcement
Recommendation:	THAT Council endorse the exploration of a pilot turnkey solution to enable a timely roll out of the Automated Speed Enforcement program;
Recommendation:	enable a timely roll out of the Automated Speed Enforcement

EXECUTIVE SUMMARY

Our roads must provide safe passage not only for vehicles, but also pedestrians and cyclists. Staff continues to implement road safety initiatives.

This report provides an update on several traffic safety initiatives including:

- 1. Implementation plan for 40 km/h Neighbourhoods Town wide along local and minor collector roads
- 2. Implementation of Raised Crosswalks along Major Collector Roads at school Pedestrian Crossovers (PXO's)
- 3. Automated Speed Enforcement (ASE) Progress
- 4. Update to Traffic Calming Policy (updates based on approval of 40 km/h Neighbourhoods)



REPORT

Background

Further to DS-050-23 Supporting Safe Roads in Milton-2023 Update as recommended, traffic engineering staff has prepared a four-year plan for the implementation of 40 km/h Neighbourhoods within the urban area and rural hamlets of Milton. Along with the 40 km/h Neighbourhoods, raised crosswalks are planned to be installed at school PXO's along Major Collector Roads. As these roads will remain posted at 50 km/h except where school zone flashers are in use where the speed limit is reduced to 40 km/h during school entrance, dismissal and nutritional break times, the Traffic Calming Policy will be updated upon approval of the implementation plan.

Discussion

Implementation of 40 km/h Neighbourhoods and Raised Crosswalks

As indicated in DS-050-23 Supporting Safe Roads in Milton - 2023 Update, the pilot 40 km/h Neighbourhood bordered by Derry Road, Bronte Street South, Louis St Laurent Avenue and Regional Road 25 within Ward 4 is being converted to four permanent 40 km/h Neighbourhood Zones this summer.

With respect to the expansion of this program, staff are recommending the implementation of 40 km/h Neighbourhoods over a four-year period (2025 - 2028) pending budget approval. The rural hamlets will also be included in the 40 km/h Neighbourhoods plan (see Appendices I and II).

The yearly plan would include a number of zones in each ward being converted to 40 km/h on all local and minor collector roads.

As the 40 km/h Neighborhood Zones are implemented, Raised Crosswalks would also be installed in conjunction with this work, along Major Collector Roads at school Pedestrian Crossovers (PXO's).

Raised crosswalks at PXO's create a safe, slow-speed crossing at minor intersections. Similar to speed humps and other vertical speed elements, they reinforce slow speeds to encourage motorists to stop for pedestrians at the crosswalk.

The following charts detail the number of 40 km/h Neighbourhood Zones and Raised Crosswalks planned to be installed in each ward over the next four years. It should also be



noted that if the 40 km/h Neighbourhoods are supported by Council, staff would work with the development community to ensure that the Neighbourhood Zones are implemented as part of the subdivision approval process, for future implementation, beyond those areas identified in the four-year implementation plan.

Implementation Plan by Year (see Appendices II-VI for associated maps)

Year	Ward 1	Ward 2	Ward 3	Ward 4
2025	3 - 40 km/h Neighbourhood Zones + Moffat	4 - 40 km/h Neighbourhood Zones + 1 Raised Crosswalk	4 - 40 km/h Neighbourhood Zones	4 - 40 km/h Neighbourhood Zones + 5 Raised Crosswalk
2026	3 - 40 km/h Neighbourhood Zones + Brookville + 2 Raised Crosswalks	Neighbourhood Zones + 1 Raised	3 - 40 km/h Neighbourhood Zones + 2 Raised Crosswalk	3 - 40 km/h Neighbourhood Zones
2027	2 - 40 km/h Neighbourhood Zones + Campbellville	3 - 40 km/h Neighbourhood Zones + 4 Raised Crosswalk	3 - 40 km/h Neighbourhood Zones + 2 Raised Crosswalk	3 - 40 km/h Neighbourhood Zones + 1 Raised Crosswalk
2028	2 - 40 km/h Neighbourhood Zones	5 - 40 km/h Neighbourhood Zones + 1 Raised Crosswalk	3 - 40 km/h Neighbourhood Zones + 2 Raised Crosswalk	3 - 40 km/h Neighbourhood Zones

*These zones may be adjusted yearly based on future road construction and the Asphalt Overlay program.



The following is a detailed list by year where Raised Crosswalks would be installed:

2025

- Woodward Avenue and Wilson Drive Ward 2
- Farmstead Drive and 745 Farmstead Drive Ward 4 (from 2024 change from pilot to permanent)
- Farmstead Drive and McFerran Crescent Ward 4 (from 2024 change from pilot to permanent)
- Savoline Boulevard and Union Gas Trail Ward 4
- Savoline Boulevard and Merkley Gate Ward 4
- Scott Boulevard and Finney Terrace Ward 4

2026

- Scott Boulevard and Athlone Drive Ward 1
- Scott Boulevard and Farrington Crossing Ward 1
- Tupper Drive and 201 Bussel Crescent Ward 2
- Yates Drive and Symons Crossing Ward 3
- Yates Drive and Union Gas Trail Ward 3

2027

- Woodward Avenue and Robarts Drive Ward 2
- Dixon Drive and Hatton Crossing Ward 2
- Dixon Drive and Sprucedale Lane Ward 2
- Dixon Drive and Cobban Road Ward 2
- Bennett Boulevard and Lee's Gate Ward 3
- 659 Sauve Street and Pathway Ward 3
- Leger Way and Hinton Terrace Ward 4

2028

- Coxe Boulevard and Sam Sherratt Trail Ward 2
- Bennett Boulevard and Wickson Way Ward 3
- Bennett Boulevard and Hepburn Road Ward 3

Staff will coordinate internally regarding planned capital road improvements, and as a result of this coordination, there may be minor adjustments to the locations and timing outlined above.



The implementation of the 40 km/h Neighbourhoods will be completed over four years and the following estimated annual costs are based on unit rates that reflect recently received preliminary quotes for sign and crosswalk installations.

The following chart is a cost estimate per year:

Year	Installation of signs/posts and cost of posts	Cost of installing Raised Crosswalks and related signs	Estimated Cost per year (excluding HST
2025	\$47,000	\$30,000	\$77,000
2026	\$51,000	\$25,000	\$76,000
2027	\$55,000	\$35,000	\$90,000
2028	\$47,000	\$15,000	\$62,000
TOTAL	\$200,000	\$105,000	\$305,000

The total cost to implement the 40 km/h Neighbourhood Program with Raised Crosswalks throughout Milton over a four-year period would be approximately \$350,000 including contractual costs, noted above, as well as contingency and project management. This program will result in additional operating impacts to the Town associated with lifecycle replacement costs and annual line painting in the total estimated amount of \$20,000.

If the implementation of the 40 km/h Neighbourhoods and Raised Crosswalks is approved, this new program will be considered in the development of the 2025 Capital Budget and Forecast.

Traffic Calming Policy Update

Should Council support the implementation of 40 km/h neighbourhoods throughout the Town the existing Traffic Calming Policy would require updating regarding the threshold to warrant a traffic calming review. The policy presently states:



Section 2.2 Data Collection and Analysis, Section 2.2.1 Data Collection:

Once collected and summarized, the data will be utilized in the point assessment system to determine a total point value (See Section 2.2.2.). This assessment will be used to determine the need for traffic calming and assist in setting priority for locations of consideration. The 85th percentile must be 10km or more over the posted speed limit to be considered for traffic calming.

This will be updated to read, Once collected and summarized: the data will be utilized in the point assessment system to determine a total point value (See Section 2.2.2.). This assessment will be used to determine the need for traffic calming and assist in setting priority for locations of consideration. The 85th percentile must be 10km or more over the posted speed limit within a 50 km/h zone and 15 km/h or more over the posted speed limit within a 40 km/h zone to be considered for traffic calming.

Further to the memo dated May 24, 2024 to Mayor Krantz and Members of Council regarding the change from temporary speed cushions to asphalt speed cushions, due to the damage caused to roads and the financial impact, Section 2.12 Implementation of Temporary Traffic Calming Measures will be deleted from the policy:

Upon approval of Council, resident notification, and sufficient funding, temporary traffic calming measures will be implemented. Temporary traffic calming measures will be implemented from April to November of that year. This will allow time to examine the impact of the measures and their effectiveness before committing funding to permanent treatments.

The Flow Chart within the Traffic Calming Policy will also be updated to reflect this change.

Automated Speed Enforcement (ASE)

The Town continues to explore options related to implementing ASE through the working group that consists of Infrastructure (Traffic) and By-law Enforcement staff. Halton Regional Police have recently advised they would like to join the working group as well.

The Toronto Joint Processing Centre continues to have capacity issues and unable to take on additional municipalities for the processing of tickets. As a result, some municipalities have begun to explore opening their own joint processing centres. However, no other joint processing centres have opened, and there is uncertainty if, or when other municipalities will be able to join until processing capacity has been determined.

Alternatively, several municipalities are at various stages of implementing an ASE turnkey solution with a third party provider. Under this scenario a third party provider would provide



cameras that could be rotated between various locations as well as a Provincial Offences officer for the ticket processing portion of the program. Tickets that are contested would then be managed internally through the Town's existing screening and hearing review processes. The volume of infractions remains unknown at this time, but may result in additional resourcing requirements based on the volume of infractions.

The financial structure of these agreements can vary but typically includes the third party provider covering all initial capital costs in addition to a revenue sharing component. A turnkey solution may be the most viable option for enabling the Town of Milton to continue to move forward with the implementation of ASE on a timely basis.

The time period from when a turnkey solution contract is awarded to when a camera is out on the road is approximately six months. Under a turnkey solution it is anticipated that the Town could have cameras operational by September 2025 based on the following timeline:

Summer 2024	Staff continue to investigate turnkey solution including a review of all expected operational and financial impacts, which will inform development of the 2025 budget.
Late Fall 2024	RFP expected to be issued for a turnkey provider, subject to 2025 budget approval.
Early Q12025	Expected award to turnkey provider.
Spring/Summer 2025	Work with turnkey provider to establish cameras and process. Town signage to be installed.
	Communications plan to be developed.
	Agreements to be developed with Ministry of Transportation (MTO) and the Ministry of Attorney General (MAGS).
September 2025	Launch ASE program



Staff are seeking Council endorsement to proceed as outlined above to investigate a turnkey solution for ASE, while concurrently keeping discussions open with municipalities regarding the joint processing center route.

Progress of Other Traffic Safety Initiatives

In addition to the school crossing guard locations being upgraded to PXO's and the two PXO's being upgraded to include Rectangular Rapid Flashing Beacon as per COMS-004-24, the following will be completed:

Type of Installation	Location	Completed By or Before
Intersection Pedestrian Signal	Louis St Laurent Avenue and Hamman Way/Diefenbaker Street	August 30, 2024
Red Flashing Beacons above All-Way Stops	 Commercial Street and Pine Street 5 Side Road and Boston Church Road Clark Boulevard and Bennett Boulevard Farmstead Drive and McLaughlin Boulevard 	August 30, 2024
School Zone Flashers - Secondary Schools	 Main Street between Thompson Road North and Harris Boulevard/Pearson Way Louis St Laurent Avenue between Thompson Road South and Fourth Line Louis St Laurent Avenue between Bronte Street South and Leger Way 	August 30, 2024
Speed Cushions	 Woodward Avenue between Ontario Street North and Woodward Avenue Fourth Line between Derry Road and Louis St Laurent Avenue 	August 20, 2024



Type of Installation	Location	Completed By or Before
Upgrade PXO's with RRFB's	 Louis St Laurent Avenue and Kennedy Circle (east intersection) Commercial Street south of Parkway Drive Laurier Avenue at Laurier Park Laurier Avenue at Sam Sherratt Trail 	August 30, 2024

Financial Impact

The total estimated capital costs of \$350,000 for the implementation of the 40 km/h Neighbourhoods along with raised crosswalks will be considered in the development of the 2025 Capital Budget and forecast. Once fully implemented, this program will result in annual operating costs of approximately \$20,000 associated with lifecycle replacement and annual line painting. This will represent an additional future pressure on property tax rates of approximately 0.02%.

The 2024 Operating Budget provided for \$72,000 in one time start up costs associated with the Automated Speed Enforcement program, funded from the Tax Rate Stabilization Reserve. As this budget was associated with the Toronto Joint Processing Centre process it is expected that the costs will no longer be incurred in 2024. The financial impact associated with the implementation of ASE through a turnkey solution will continue to be analyzed through the balance of 2024 in order to inform the development of the 2025 budget.

The costs associated with the other traffic safety initiatives outlined within this report including Intersection Pedestrian Signals, Red Flashing Beacons, School Zone flashers, Speed Cushions and upgrading PXO's with RRFB's are provided for within existing approved capital projects.

Respectfully submitted,

Doug Sampano Commissioner, Community Services

For questions, please contact: Heide Schlegl, C.E.T., MITE. Dipl. M.M. , Manager Traffic Phone: Ext. 2506



Attachments

Appendix I - 40 km/h Neighbourhood Zones Urban Area

Appendix II - 40 km/h Neighbourhood Zones Rural Hamlets

Appendix III - 40 km/h Neighbourhood Zones Implementation Plan 2025

Appendix IV - 40 km/h Neighbourhood Zones Implementation Plan 2026

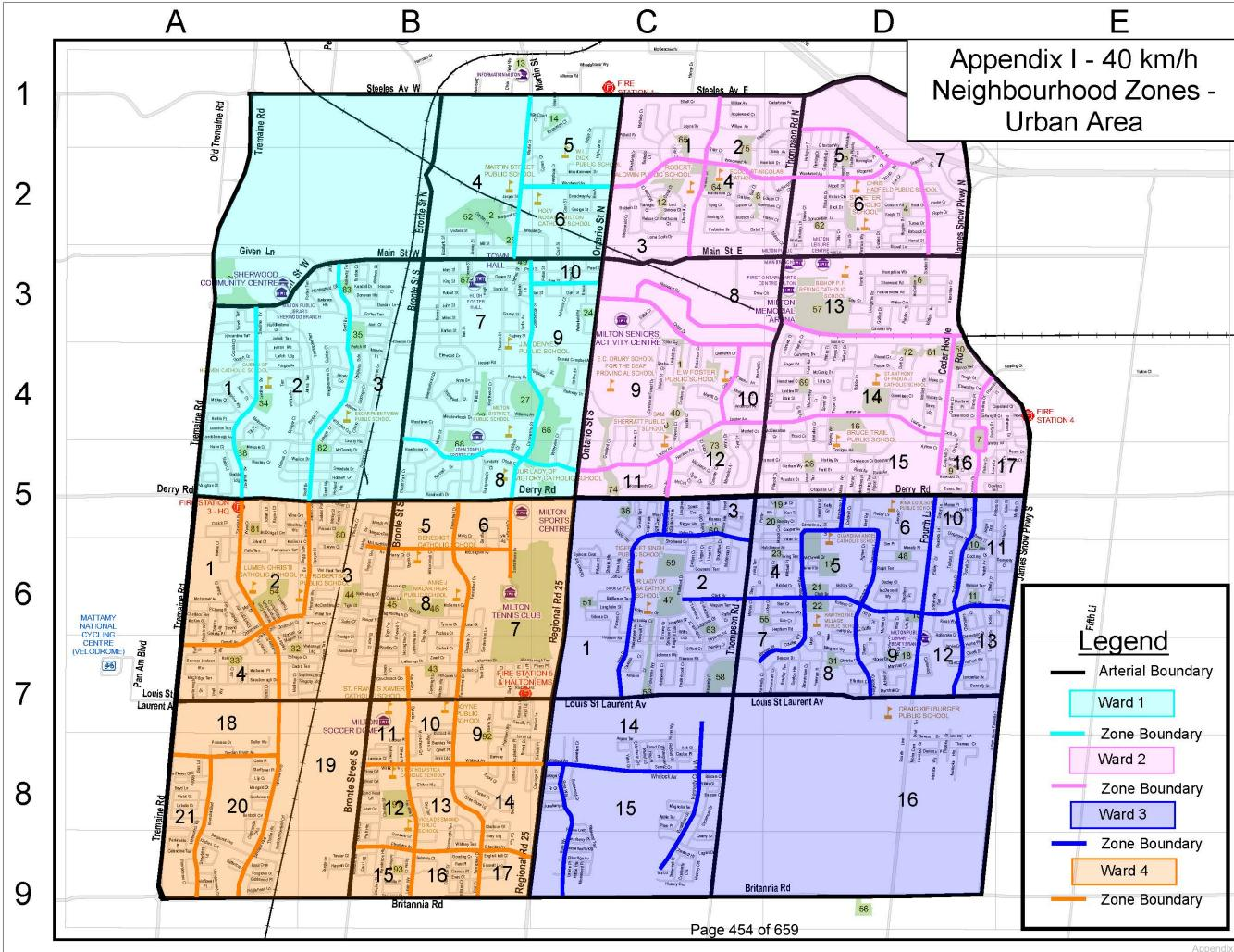
Appendix V - 40 km/h Neighbourhood Zones Implementation Plan 2027

Appendix VI - 40 km/h Neighbourhood Zones Implementation Plan 2028

Approved by CAO Andrew M. Siltala Chief Administrative Officer

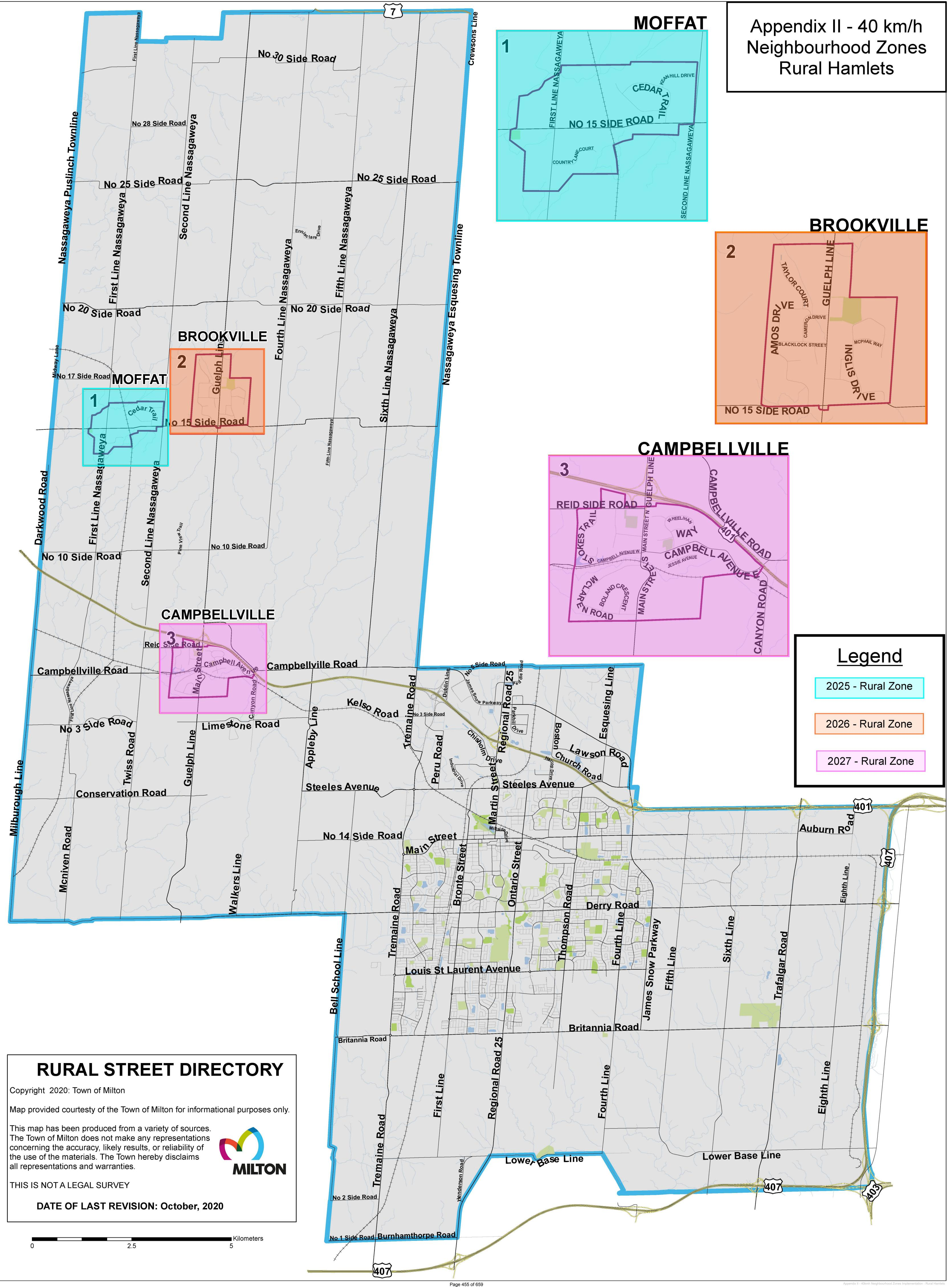
Recognition of Traditional Lands

The Town of Milton resides on the Treaty Lands and Territory of the Mississaugas of the Credit First Nation. We also recognize the traditional territory of the Huron-Wendat and Haudenosaunee people. The Town of Milton shares this land and the responsibility for the water, food and resources. We stand as allies with the First Nations as stewards of these lands.

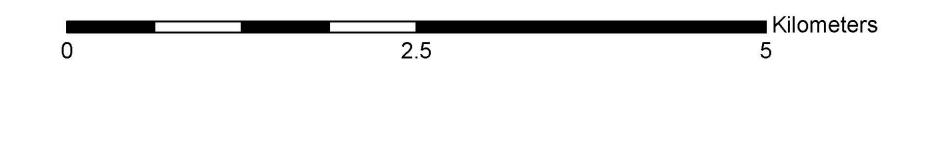


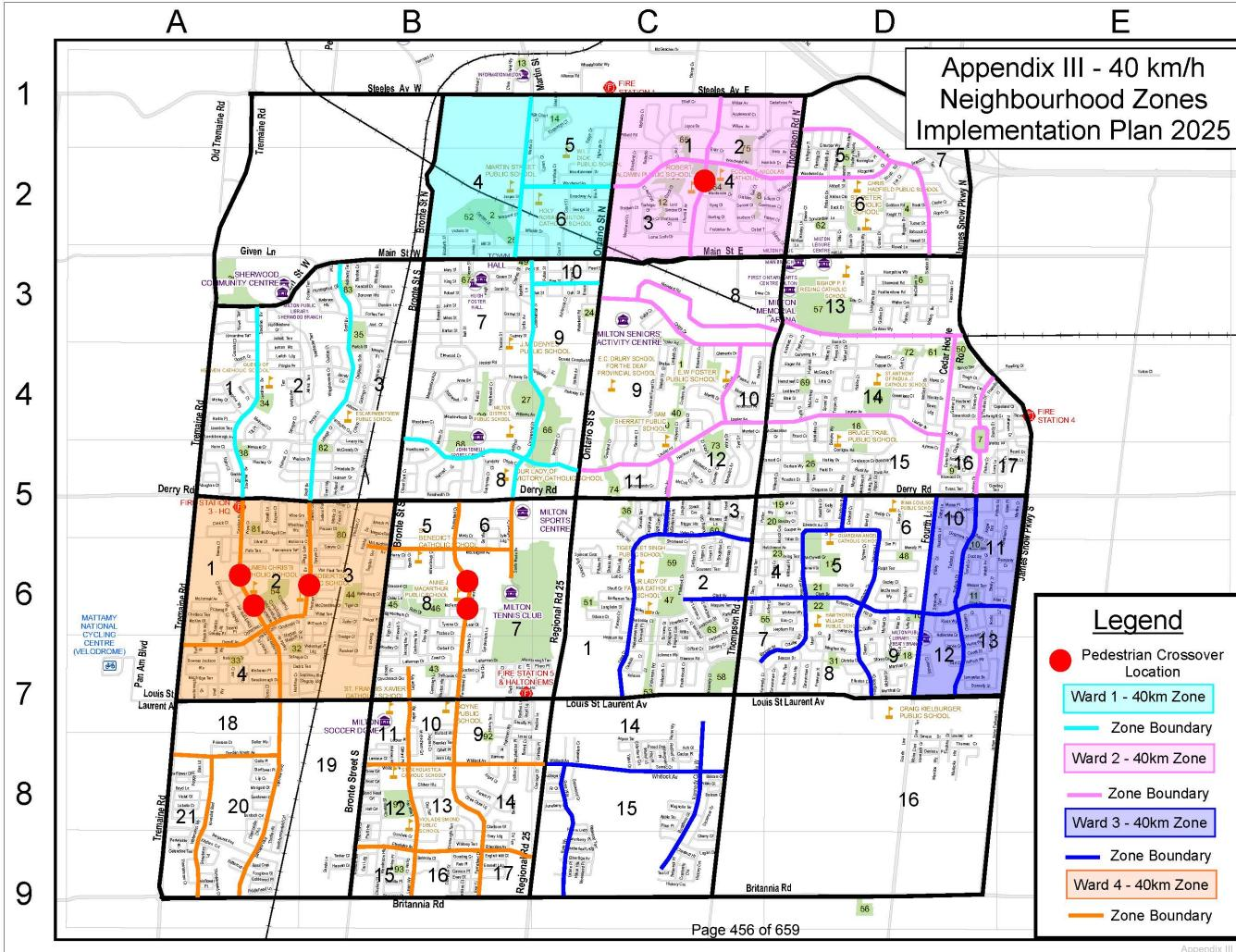
Zone	Boundary
_0110	Boarraary

PARKID	PARK NAME	Grid Location
1	SAM SHERRATT TRAIL PARK	C3, C4, C5
2		82
4		D2
	FITZGERALD PARK	02
5	SIN CLAIR PARK	D3 D4, D5
8	CENTRE PARK	C2
9	HARWOOD PARK	05
	BEATY TRAIL PARK	05, D6
121.5.5	WATSON PARK	05
12	COURT PARK	C2
	CHRIS HADFIELD PARK	81
	KINGSLEIGH PARK	C1
15	MCDUFFEPARK	05
16		05
	BEATY NEGHBOURHOOD PARK - NORTH DAKVIEW PARK	05, D6 07
	WALLBROOK PARK	05
	BARCLAY PARK	05
21	BEATY NEIGHBOURHOOD PARK - SOUTH	05
22	BENNETT PARK	05
29	HUTCHINSON PARK	05
	WAKEFIELD PARK	C3
/ 7.5	CENTENNIAL PARK	82
12375	FIELD PARK	05
27	BRIAN BEST PARK	84, C4 84
	DAVID THOMPSON PARK MEIGHEN PARK	07
	GASTLE PARK	A7, B7
	HARRISON PARK	A7
	SCOTT NEIGHBOURHOOD PARK - WEST	A4
95	SCOTT NEIGHBOURHOOD PARK - EAST	83, 84
96		C5
38		A5
	SHERWOOD DISTRICT PARK	A3
	COULSON PARK	C4
42		86, 87, C6, C7
43	LEITERMAN PARK WILLMOTT NEIGHBOURHOOD PARK	87 86
45		85
	SUNNY MOUNT PARK (OFF LEASH DOG PARK)	86
	COATES NEIGHBOURHOOD PARK SOUTH	C5
48	MENEFY PARK	06
49	SPICE OF LIFE PARKETTE	83
50	CEDAR HEDGE PARK - EAST	03, 04
51	FEATHERSTONE PARK	C5
	ROTARY PARK COATES LINEAR PARK	82
	OPTIMIST PARK	C6, C7 A6
6,2,5,6,5	LUXTON PARK	C5, D6
56	OMAGH PARK	09
57	LIONS SPORTS PARK	03
58	BRISTOL DISTRICT PARK	C7
	COATES NEIGHBOURHOOD PARK NORTH	C5, C6
	BURLING PARK	C5
61		04
62	SPRUCEDALE PARK MAQUIRE PARK	D2 C5
63		C5
	FAY COURT PARK	C1, C2
	16 MILE CREEK PARK - NORTH	85, 64, 65
	VICTORIA PARK	83
	BRONTE MEADOWS PARK	84, 85
69	LAIDLAW PARK	04
70		C4, C5
72		04
	LAURIER PARK	C4, C5
		cs c1, c2
	MELANIE PARK CLARKE NEIGHBOURHOOD PARK	04
77		C2
	DEMPSEY NEIGHBOURHOOD PARK	02
	16 MILE CREEK PARK - SOUTH	85, CS
	SPEYER PARK	85, 86
81	MCDOUGALL PARK	A5
82		85
83	HOLLOWAY PARK	83
0.2000		C4
86	DEMER COULDE DADY	C4
86 87	BEAVER COURT PARK	
86 87 91	FORD NEIGHBOURHOOD PARK	86
86 87 91 92		

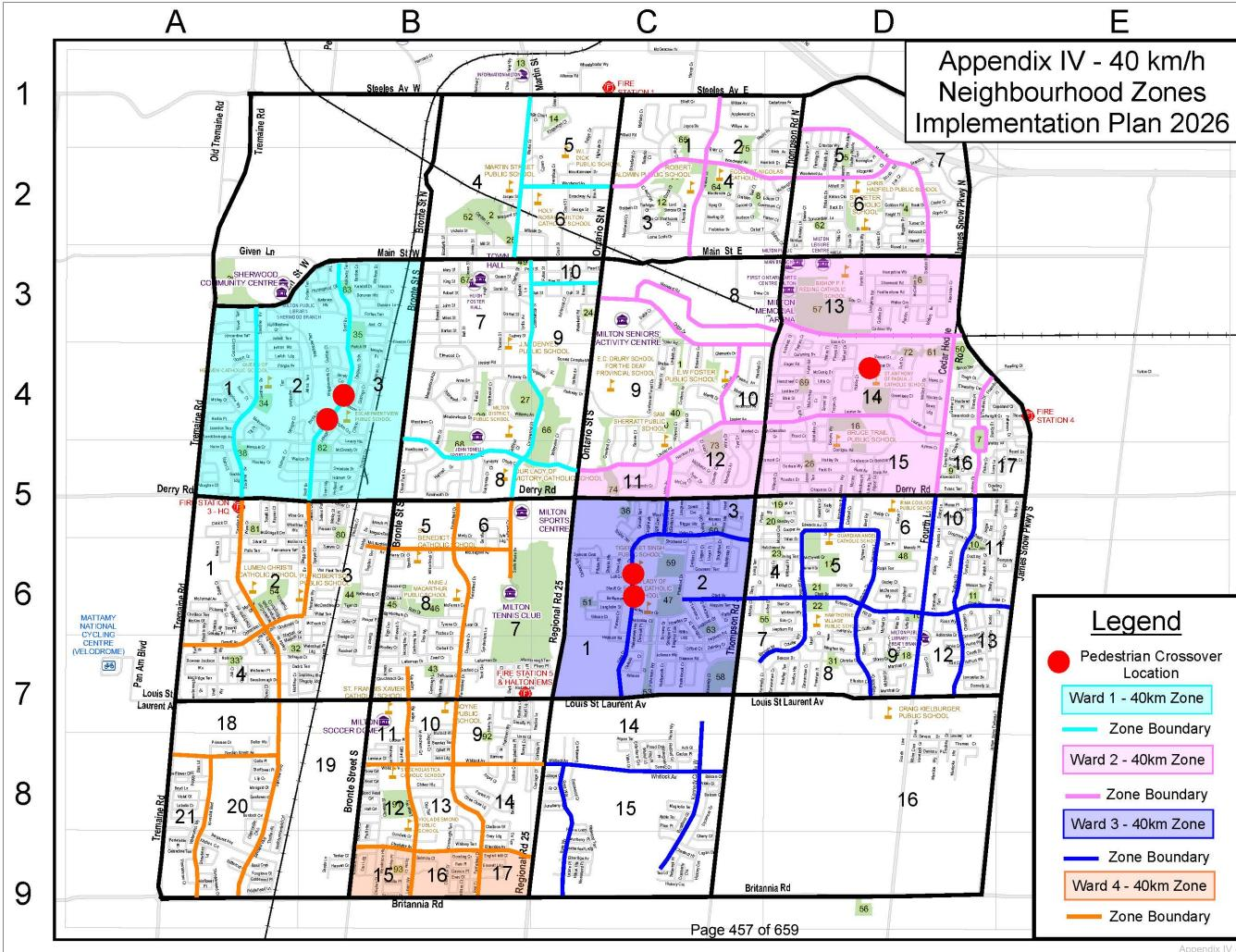






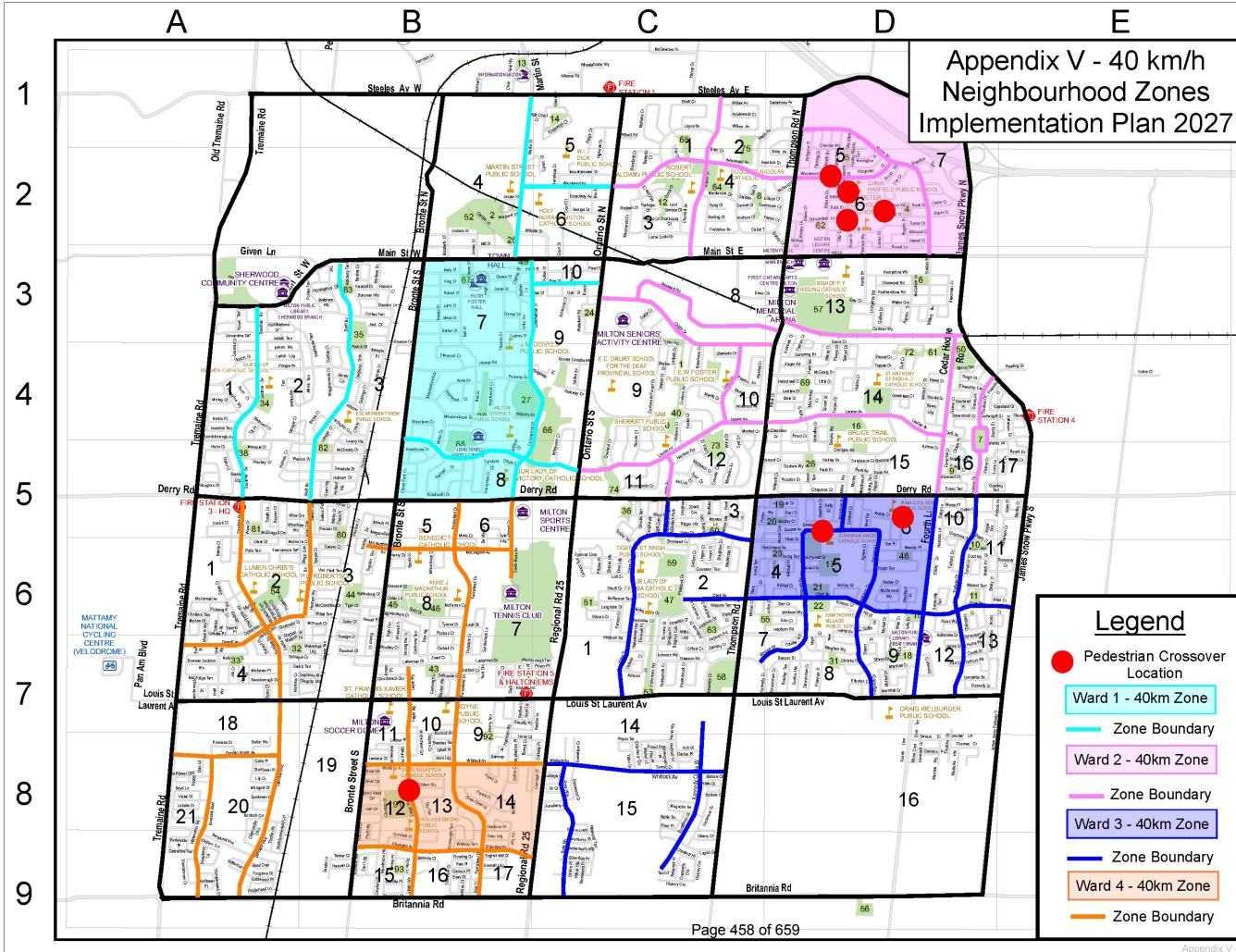


PARK NAME SAM SHERRATT TRAIL PARK	Grid Location
SAM SHERRATT TRAIL PARK	
LIVINESTON PARK	C3, C4, C5
KNIGHTTRAIL PARK	02
FITZGERALD PARK	02
SIN CLAIR PARK	03
	04, D5
	C2 D5
	05, D6
WATSON PARK	05
COURT PARK	C2
	81
	C1 D5
	05
BEATY NEGHBOURHOOD PARK - NORTH	D5, D6
DAKVIEW PARK	07
	05
	05
BENNETT PARK	05
HUTCHINSON PARK	05
WAKEFIELD PARK	C3
CENTENNIAL PARK	82
	05 84, C4
	84, C4
MEIGHEN PARK	07
GASTLE PARK	A7, B7
	A7
	A4
	83, 84 C5
	AS
SHERWOOD DISTRICT PARK	EA
COULSON PARK	C4
	86, 87, C6, C7
	87
	85
SUNNY MOUNT PARK (OFF LEASH DOG PARK)	86
COATES NEIGHBOURHOOD PARK SOUTH	C5
	06
	83 03, D4
	C5
ROTARY PARK	82
COATES LINEAR PARK	C5, C7
	AG
	C5, D6 D9
	03
BRISTOL DISTRICT PARK	C7
COATES NEIGHBOURHOOD PARK NORTH	C5, C6
BURLING PARK	C5
	04 02
	CS CS
BALDWIN PARK	C2
FAY COURT PARK	61, 62
16 MILE CREEK PARK - NORTH	85, C4, C5
Second and the second	83
	84, 85 04
SAM SHERRATT PARK	C4, C5
BUSSEL PARK	04
LAURIER PARK	C4, C5
MOORELANDS PARK	cs
	C1, C2 04
KINSMEN PARK	C2
DEMPSEY NEIGHBOURHOOD PARK	02
16 MILE CREEK PARK - SOUTH	85, CS
SPEYER PARK	85, 86
MCDOUGALL PARK MCCREADY PARK	AS
	85
HOLLOWAY PARK COXE BOULEVARD PARK	83 C4
HOLLOWAY PARK	83
HOLLOWAY PARK COXE BOULEVARD PARK BEAVER COURT PARK FORD NEIGHBOURHOOD PARK	83 C4 C4 88
HOLLOWAY PARK COXE BOULEVARD PARK BEAVER COURT PARK	83 C4 C4
	TRUDEAU PARK CENTRE PARK HARWOOD PARK ERAT TRALE PARK WOTSON PARK CENTRE PARK MATSON PARK COURT PARK CARLES HADFIELD PARK KINSSLEIGH PARK CALRES FLANDFELD PARK KINSSLEIGH PARK CALRES FLANDFELD PARK CALRES PARK CALRES PARK PARK BACLAF PARK BEATT NEEHBOURHOOD PARK - SOUTH BEATT PARK SOUTH DEGREGURHOOD PARK - SOUTH BEATS PARK SOUTH DEGREGURHOOD PARK - SOUTH MEIGHEN PARK SOUTH DEGREGURHOOD PARK - SAST WINN PARK SYERWOOD DISTRICT PARK COULSON PARK SYERWOOD DISTRICT PARK SHERWOOD DISTRICT PARK COULSON PARK WILLMOTT NEIGHBOURHOOD PARK - SAST WINN PARK SYERWOOD PARK SUCT NEIGHBOURHOOD PARK SOUTH MENEFY PARK SHERWOOD DISTRICT PARK COULSON PARK SHERWOOD PARK SUCT NEIGHBOURHOOD PARK SOUTH MENEFY PARK STOC DISTRICT PARK COATES NEIGHBOURHOOD PARK SOUTH MENEFY PARK STOC DISTRICT PARK COATES NEIGHBOURHOOD PARK SOUTH MENEFY PARK COATES NEIGHBOURHOOD PARK NORTH JURTON PARK COATES NEIGHBOURHOOD PARK NORTH JURTON PARK COATES NEIGHBOURHOOD PARK NORTH SAN SHERANT PARK BALDWIN PARK COATES NEIGHBOURHOOD PARK NORTH SAN SHERANT PARK CIANEE NEIGHBOURHOOD PARK CIANEE PARK CIANEE PARK CIANEE PARK CIANEE NEIGHBOURHOOD PARK CIANEE NEIGHBOURHOOD PARK CIANEE NEIGHBOUR



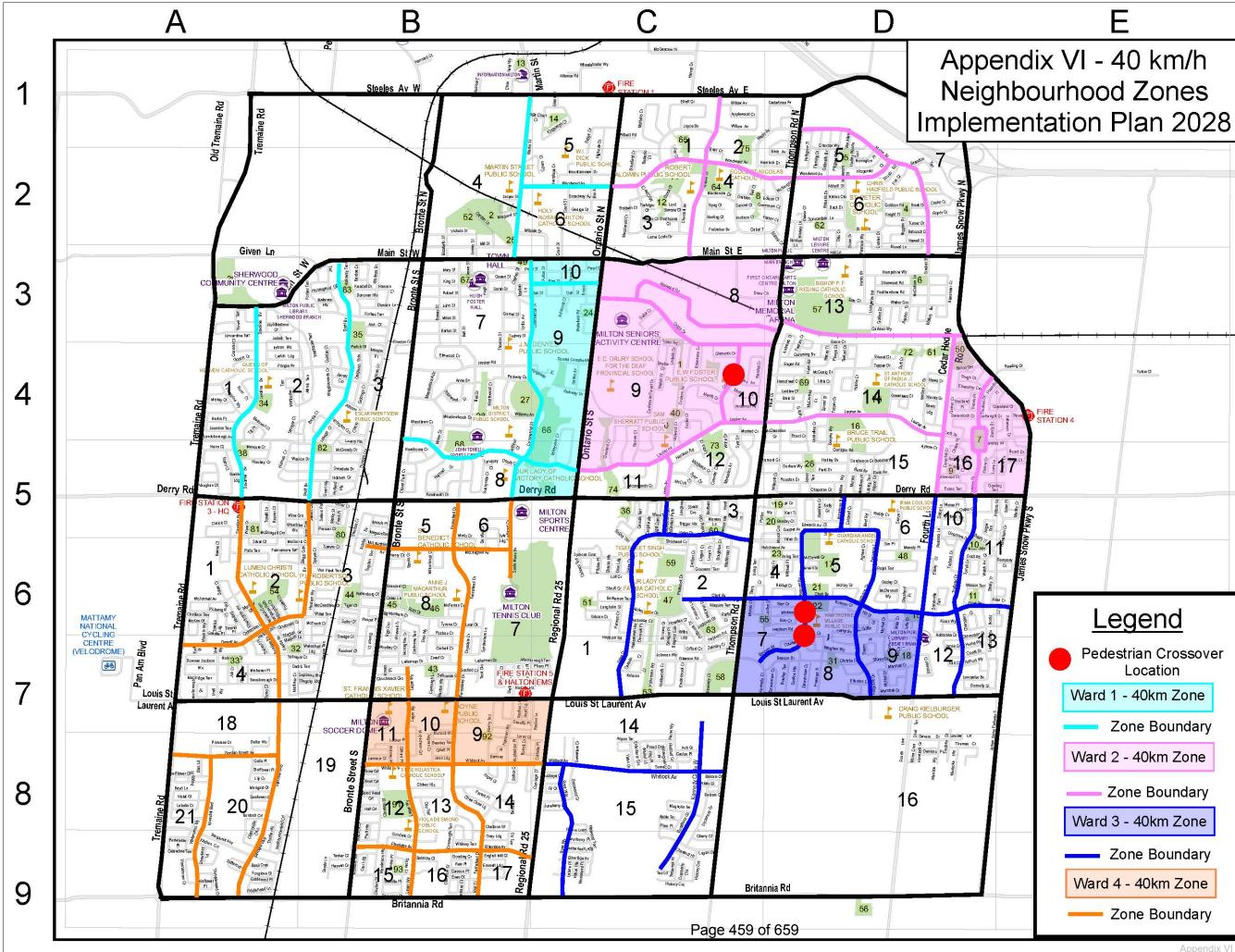
URBAN STREET DIRECTORY Ø

PARKID	PARK NAME	Grid Location
1		C3, C4, C5
	LIVINESTON PARK	82
4	KNIGHT TRAIL PARK	D2
5	FITZGERALD PARK	02
6	SIN CLAIR PARK	03
7	TRUDEAU PARK	04, D5
8	CENTRE PARK	C2
9	HARWOOD PARK	05
10	BEATY TRAIL PARK	05, D6
11	WATSON PARK	06
12	COURT PARK	C2
19	CHRIS HADFIELD PARK	81
14	KINGSLEIGH PARK	C1
100 C 100	MCDUFFE PARK	05
	CLARKE NEIGHBOURHOOD PARK	05
	BEATY NEGHBOURHOOD PARK - NORTH	05, D6
16.34	OAKVIEW PARK	07
19	WALLBROOK PARK	05
20	BARCLAY PARK	05
21	BEATY NEIGHBOURHOOD PARK - SOUTH	06
	BENNETT PARK	05
29	HUTCHINSON PARK	05
		C3
25		82
26	FIELD PARK	84, C4
	BRIAN BEST PARK DAVID THOMPSON PARK	84, C4
	MEIGHEN PARK	07
1000	GASTLE PARK	A7, B7
99	HARRISON PARK	A7
33 94	SCOTT NEIGHBOURHOOD PARK - WEST	A4
35	SCOTT NEIGHBOURHOOD PARK - EAST	83, 84
35		C5
	SAVOLINE PARK	A5
	SHERWOOD DISTRICT PARK	EA
40		C4
42	MILTON COMMUNITY PARK	86, 87, C6, C7
43	LEITERMAN PARK	87
44		85
	WILLMOTT LINEAR PARK	85
	SUNNY MOUNT PARK (OFF LEASH DOG PARK)	85
	COATES NEIGHBOURHOOD PARK SOUTH	C5
48	MENEFY PARK	05
49	SPICE OF LIFE PARKETTE	83
50		03, D4
51	FEATHERSTONE PARK	C5
52	ROTARY PARK	82
59	COATES LINEAR PARK	C5, C7
54	OPTIMIST PARK	AG
55	LUXTON PARK	C5, D6
56	OMAGH PARK	09
57	LIONS SPORTS PARK	03
	BRISTOL DISTRICT PARK	C7
	COATES NEIGHBOURHOOD PARK NORTH	C5, C6
60	BURLING PARK	C5
61	CEDAR HEDGE PARK - WEST (OFF LEASH DOG PARK)	04
62	SPRUCEDALE PARK	02
63	MAQUIRE PARK	CS
64		C2
	FAY COURT PARK	C1, C2
66		85, C4, C5
67	VICTORIA PARK	83
68	BRONTE MEADOWS PARK	84, 85
69		04
	SAM SHERRATT PARK	C4, C5
	BUSSEL PARK	04
	LAURIER PARK MOORELANDS PARK	C4, C5
		CS
	MELANIE PARK	C1, C2
	CLARKE NEIGHBOURHOOD PARK	04
	KINSMEN PARK DEMPSEY NEIGHBOURHOOD PARK	C2
	16 MILE CREEK PARK - SOUTH	02
19270		85, C5
	SPEYER PARK	85, 86
81		A5
	MCCREADY PARK HOLLOWAY PARK	85
		83
	COXE BOULEVARD PARK BEAVER COURT PARK	C4 C4
	FORD NEIGHBOURHOOD PARK	88
	RASPBERRY PARK	
92		87, 88 89
		142



URBAN STREET DIRECTORY

ARKID	PAICK NAME	Grid Location
1		C3, C4, C5
	LIVINESTON PARK	82
4	KNIGHTTRAIL PARK	D2
5	FITZGERALD PARK	02
6	SINCLAIR PARK	03
7	TRUDEAU PARK	D4, D5
8	CENTRE PARK	C2
9	HARWOOD PARK	05
10	BEATY TRAIL PARK	D5, D6
11	WATSON PARK	05
12	COURT PARK	C2
19	CHRISHADFIELD PARK	81
14	KINGSLEIGH PARK	C1
15	MCD UFFE PARK	05
16	CLARKE NEIGHBOURHOOD PARK	05
17	BEATY NEGHBOURHOOD PARK - NORTH	D5, D6
18	OAKVIEW PARK	07
19	WALLBROOK PARK	05
20	BARCLAY PARK	05
21	BEATY NEIGHBOURHOOD PARK - SOUTH	05
22	BENNETT PARK	05
	HUTCHINSON PARK	05
24		C3
25		82
25	FIELD PARK	05
20		84, 64
	DAVID THOMPSON PARK	84
	MEIGHEN PARK	07
	GASTLE PARK	A7, B7
99	HARRISON PARK	A7
94	SCOTT NEIGHBOURHOOD PARK - WEST	A4
35	SCOTT NEIGHBOURHOOD PARK - EAST	83, 84
35		C5
	SAVOLINE PARK	A5
	SHERWOOD DISTRICT PARK	AS EA
33		C4
40		
42	MILTON COMMUNITY PARK	86, 87, C6, C7
43		87
		85
	WILLMOTT LINEAR PARK SUNNY MOUNT PARK (OFF LEASH DOG PARK)	85
		85
	COATES NEIGHBOURHOOD PARK SOUTH	C5
48	MENEFY PARK	05
49	SPICE OF LIFE PARKETTE	83
50		03, D4
	FEATHERSTONE PARK	C5
52	ROTARY PARK	82
53		C6, C7
55		A6
	LUXTON PARK	C5, D6
56	OMAGH PARK	D9
	LIONS SPORTS PARK	03
	BRISTOL DISTRICT PARK	C7
	COATES NEIGHBOURHOOD PARK NORTH	C5, C6
60	BURLING PARK	C5
61	CEDAR HEDGE PARK - WEST (OFF LEASH DOG PARK)	D4
62	SPRUCEDALE PARK	D2
63	MAQUIRE PARK	CS
64	BALDWIN PARK	C2
		C1, C2
66		85, C4, C5
67	VICTORIA PARK	83
68	BRONTE MEADOWS PARK	84, 85
69		04
	SAM SHERRATT PARK BUSSEL PARK	C4, C5
	BUSSEL PARK	And a station of the second
	LAURIER PARK MOORELANDS PARK	C4, C5
		C5
	MELANIE PARK	C1, C2
	CLARKE NEIGHBOURHOOD PARK	04
	KINSMEN PARK	C2
	DEMPSEY NEIGHBOURHOOD PARK	02
	16 MILE CREEK PARK - SOUTH	85, CS
	SPEYER PARK	85, 86
81		A5
	MCCREADY PARK	85
	HOLLOWAY PARK	83
86	COKE BOULEVARD PARK	C4
87	BEAVER COURT PARK	C4
91	FORD NEIGHBOURHOOD PARK	86
	RASPBERRY PARK	87, 88
99	BRONSON PARK TIMBERLEA TRAIL	89 C3



PARKID	PARK NAME	Grid Location
1	SAM SHERRATT TRAIL PARK	C3, C4, C5
	KNIGHT TRAIL PARK	02
	FITZGERALD PARK	02
	SINCLAIR PARK	03
7	TRUDEAU PARK	D4, D5
8	CENTRE PARK	C2
9	HARWOOD PARK	05
	BEATY TRAIL PARK	D5, D6
	WATSON PARK	05
	CDURT PARK CHRIS HADFIELD PARK	C2 81
119.56	KINGSLEIGH PARK	C1
15		05
16	CLARKE NEIGHBOURHOOD PARK	05
	BEATY NEGHBOURHOOD PARK - NORTH	D5, D6
18	OAKVIEW PARK	07
19	WALLBROOK PARK	05
20	BARCLAY PARK	05
21	BEATY NEIGHBOURHOOD PARK - SOUTH	06
10/001	BENNETT PARK	D5
	HUTCHINSON PARK	05
	WAKEFIELD PARK	C3 82
(17.5	FIELD PARK	02
20	BRIAN BEST PARK	84, C4
27		84
	MEIGHEN PARK	07
	GASTLE PARK	A7, B7
	HARRISON PARK	A7
94	SCOTT NEIGHBOURHOOD PARK - WEST	A4
95	SCOTT NEIGHBOURHOOD PARK - EAST	83, 84
96		C5
98		A5
	SHERWOOD DISTRICT PARK	AJ
1010	COULSON PARK	C4
42	MILTON COMMUNITY PARK	86, 87, C6, C7
43	LEITERMAN PARK	87
44		86
	WILLMOTT LINEAR PARK SUNNY MOUNT PARK (OFF LEASH DOG PARK)	85
	COATES NEIGHBOURHOOD PARK SOUTH	C5
	MENERY PARK	05
49	SPICE OF LIFE PARKETTE	83
50	CEDAR HEDGE PARK - EAST	D3, D4
51	FEATHERSTONE PARK	C5
52	ROTARY PARK	82
	COATES LINEAR PARK	C6, C7
	OPTIMIST PARK	AG
10000	LUXTON PARK	C5, D6
56	OMAGH PARK	D9
57	LIONS SPORTS PARK	03
	BRISTOL DISTRICT PARK COATES NEIGHBOURHOOD PARK NORTH	C7 C5, C6
	BURLING PARK	C5, C6
61	CEDAR HEDGE PARK - WEST (OFF LEASH DOG PARK)	04
62	SPRUCEDALE PARK	02
63	MAQUIRE PARK	CS
64		C2
	FAY COURT PARK	C1, C2
	16 MILE CREEK PARK - NORTH	85, C4, C5
1000	VICTORIA PARK	83
68		84, 85
69	LAIDLAW PARK	04
70		C4, C5
72	BUSSEL PARK	04 C4, C5
	MOORELANDS PARK	C5
	MELANIE PARK	C1, C2
76		04
77		C2
	DEMPSEY NEIGHBOURHOOD PARK	02
	16 MILE CREEK PARK - SOUTH	85, CS
	SPEYER PARK	85, 86
	MCDOUGALL PARK	AS
82		85
83	HOLLOWAY PARK	83
	COXE BOULEVARD PARK	C4
87	BEAVER COURT PARK	C4
	FORD NEIGHBOURHOOD PARK	88
91		
91 92	RASPBERRY PARK	87, 88
91 92 93		87, 88 89 C3