

Report To:	Council
From:	Jill Hogan, Commissioner, Development Services
Date:	March 25, 2024
Report No:	DS-019-24
Subject:	Public Meeting and Information Report: Plan of Subdivision, Local Official Plan Amendment and Zoning By-law Amendment by Anatolia Real Estate Corp. for the lands known as 6728 Sixth Line (Files: 24T-24001/M, LOPA-01/24, and Z-02/24)
Recommendation:	THAT Report DS-019-24, BE RECEIVED FOR INFORMATION.

EXECUTIVE SUMMARY

The property owner, Anatolia Real Estate Corp. is proposing to construct a prestige business park with light industrial warehouses and office uses, in accordance with the Derry Green Corporate Business Park Secondary Plan. To facilitate the proposed development, the applicant has submitted a Draft Plan of Subdivision, Official Plan Amendment, and Zoning By-law Amendment applications.

The proposed Plan of Subdivision consists of 4 development blocks of a variety of shapes and sizes to allow for the future development of light industrial warehouses and office uses, and includes the extension of Clark Boulevard to Derry Road.

The proposed Official Plan Amendment seeks to modify the Derry Green Secondary Plan to permit parking between the buildings and the street along Derry Road. All other policies of the Official Plan and the Derry Green Corporate Business Park Secondary Plan are proposed to remain the same.

Lastly, the proposed Zoning By-law Amendment seeks to rezone the lands from the existing Golf Course (GC) zone and Natural Heritage System (NHS) zone to the Business Park (M1) zone, the Natural Heritage System (NHS) zone, and the Open Space-Stormwater Management (OS-2) zone, with site specific provisions.

The applications are complete pursuant to the requirements of the Planning Act and are being processed accordingly. Upon completion of the consultation and review process, a technical report including recommendations, will be prepared and brought forward for consideration by Council. The technical report will address any issues raised through the consultation and review process.



REPORT

Background

Owner: Anatolia Real Estate Corp.

Applicant: Glen Schnarr & Associates Inc.

Location/Description:

The subject property known municipally as 6728 Sixth Line currently contains a Golf Corse and is located at the south west corner of Derry Road and Sixth Line in Ward 3. The subject property borders employments plans to the north, west and south. The existing Enbridge Gas corridor runs directly South of the site. See Figure 1 for the Location Map.

Proposal:

The applicant is proposing to construct a prestige business park with light industrial and office uses, in accordance with the Derry Green Corporate Business Park Secondary Plan. Figures 2 and 3 illustrate the proposed concept plans. The proposal consists of 4 development blocks to accommodate the construction of 4 buildings. The buildings are proposed to consist of a total of approximately 184,000 square metres (1,980,559 square feet) of building floor area.

Plan of Subdivision Application (24T-24001/M)

The proposed Plan of Subdivision consists of 4 development blocks of a variety of shapes and sizes to allow for the future development of light industrial and office uses. The proposed plan also includes a stormwater management block, natural heritage system blocks, and the future extensions of Clark Boulevard to Derry Road. A copy of the Draft Plan of Subdivision can be found in Appendix 1.

Official Plan Amendment (LOPA-01/24)

The proposed Official Plan Amendment seeks to modify the Derry Green Secondary Plan to permit parking between the buildings and the street along Derry Road. All other policies of the Official Plan and the Derry Green Corporate Business Park Secondary Plan are proposed to remain the same. Attached to this report in Appendix 2 is the Draft Official Plan Amendment.

Zoning By-law Amendment (Z-02/24)

Lastly, the proposed Zoning By-law Amendment seeks to rezone the lands from the existing Golf Course (GC) zone and Natural Heritage System (NHS) zone to the Business Park (M1) zone, the Natural Heritage System (NHS) zone, and the Open Space-Stormwater Management (OS-2) zone. Additional site specific provisions are also



Background

proposed related minimum parking spaces required and minimum lot area. Attached to this report as Appendix 3 is the Draft Zoning By-law Amendment.

Documents Submitted with Application:

The following documents have been submitted by the applicant in support of the Plan of Subdivision, Official Plan Amendment, and Zoning By-law Amendment applications. These documents are available on the Town's website for review:

- Draft Plan of Subdivision, prepared by Glen Schnarr & Associates Inc. and dated Feb 1, 2024
- Draft Plan of Subdivision Block 4, prepared by Glen Schnarr & Associates Inc. and dated Feb 5, 2024
- Draft Official Plan Amendment, prepared by Glen Schnarr & Associates Inc. and dated Feb 4, 2024
- Draft Zoning By-law Amendment, prepared by Glen Schnarr & Associates Inc. and dated Feb 7, 2024
- Arborist Report, prepared by Dillon Consulting and dated Oct 2023
- Archeological Assessment, prepared by The Archaeologists Inc and dated Jan 22, 2020
- Architectural Drawings, prepared by Ware Malcomb and dated Jan 11, 2024
- Functional Servicing and Stormwater Management Report, prepared by Stantec Consulting Ltd and dated Dec 22, 2023
- Geotechnical Investigation Report, prepared by GEI Consulting and dated June 14, 2023
- Hydrogeological Investigation Report, prepared by GEI Consulting and dated Jan 17, 2023,
- Landscape Concept Plan, prepared by Stantec Consulting Inc and dated Jan 11, 2023
- Noise Impact Study, prepared by Aercoustics and dated Dec 15, 2023
- Phase One Environental Site Assessment, prepared by Envision Consultants Ltd and dated Nov 15, 2023
- Phase Two Environmental Site Assessment, prepared by Envision Consultants Ltd and dated Jan 18, 2024
- Letter of Reliance, prepared by Envision Consultants Ltd and dated Jan 18, 2023
- Planning Justification Report, prepared by Glen Schnarr & Associates Inc. and dated Jan 2024
- Slope Stability Analysis, prepared by GEI Consulting and dated Sept 29, 2023
- Topographical Survey, prepared by Stantec Geomatics Ltd. And dated April 12, 2023
- Traffic Impact Study and Parking Justification, prepared by BA Group and dated Dec 2023



Background

- Trail Feasibility Study, prepared by Anatolia Capital Corporation and dated Dec 20, 2023
- Urban Design and Sustainability Brief, prepared by Anatolia Investments Corp and dated Jan 2024

Discussion

Planning Policy

The subject lands are designated Business Park Area and Natural Heritage System on Schedule B in the Town of Milton Official Plan. The Business Park Area designation permits primarily employment uses, including a full range of office uses and light industrial uses such as warehousing. Commercial uses are limited and residential uses are not permitted. A portion of the lands is also designated as Natural Heritage System. The purpose of the Natural Heritage System designation is to define and protect areas that have environmental significance and to improve and restore the quantity and quality of ground and surface water.

Additionally, the lands are located within the Derry Green Corporate Business Park Secondary Plan. This plan forms part of the Official Plan and identifies the lands as Business Park Area. Portions of the lands are also identified as Gateway, Street Oriented Area and Natural Heritage Oriented Area overlay designations. These designations further define the types of employment uses permitted within each designation.

Within the Business Employment area designation, a full range of light industrial and office uses are permitted. The Business Park Street Oriented Area and the Gateway overlay designations include additional policies related to urban design including requiring that buildings be a minimum of two storeys in height and that no parking shall be located between the building and the street. These overlay designations also require that light industrial uses include a significant office component. Additionally, the Natural Heritage Oriented Area Overlay designation includes specific policies to ensure that developments are designed to be sensitive to and limit impacts on the surrounding Natural Heritage System.

An Official Plan Amendment is required, as the applicant is proposing to provide parking in front of the buildings along Derry Road within the Business Park Street Oriented Overlay designation.

A full review of the applicable Provincial, Regional and Local planning policies will be undertaken as part of the review of the applications.

Zoning By-law

The subject lands are currently zoned Golf Course (GC) and Natural Heritage System (NHS). A zoning by-law amendment is required as only a Golf Course and a Detached Dwelling is currently permitted in the GC zone.



Discussion

This application seeks to rezone the lands the Business Park (M1) zone, the Natural Heritage System (NHS) zone, and the Open Space-Stormwater Management (OS-2) zone. Additional site specific provisions are also proposed related to minimum parking spaces required and minimum lot area. A copy of the draft By-law is attached as Appendix 3 to this report.

Planning staff note that additional site specific provisions have typically been required for similar development proposals in the Derry Green Secondary Plan Area. Additional site specific provisions will be considered related to permitted uses, building heights, landscaped open space, and minimum office area components.

A full review of the proposed amendments to the Zoning By-law will be undertaken to ensure that the proposed regulations appropriately implement the policies of the Official Plan and Derry Green Corporate Business Park Secondary Plan, and are consistent with other developments approved in the Derry Green Secondary Plan Area.

Site Plan Control

Should the applications be approved, the developer is required to obtain site plan approval prior to building permit issuance. Detailed site plan drawings addressing such matters as building design, lot grading and drainage, lighting and landscaping will be required to be submitted. Details of each development block, including internal driveways, parking areas, garbage disposal, utilities, and water and sanity sewer connections, will be reviewed as part of the site plan.

Public Consultation and Review Process

Public notices have been provided pursuant to the requirements of the Planning Act and the Town's Official Plan. Notice of the Complete Application was provided on February 5, 2024 and notice of the Statutory Public Meeting was provided on February 28, 2024.

With regard to the proposal, staff have identified the following items for further consideration:

- Urban design, particularly along Derry Road;
- Building and site design including building setbacks, building height, and landscaping;
- Proposed uses, including proposed ancillary uses; and
- Traffic impacts and the alignment of the Clark Boulevard extension.

The items above, as well as any public comments received throughout the course of the application review, will be reviewed by staff and discussed in the future technical report. The technical report will include a copy of all written comments received from the public. The technical report with staff recommendations will be brought forward for Council consideration upon completion of the evaluation of the application.



Discussion Key Milestones	
Milestone	Date
Pre-Consultation Meeting	7/7/2021
Pre-Submission Review	6/19/2023
Application Deemed Complete	1/23/2024
Statutory Public Meeting	3/25/2024
Date Eligible for Appeal for Non-Decision	5/23/2024

Financial Impact

None arising from this Report.

Respectfully submitted,

Jill Hogan Commissioner, Development Services

For questions, please contact: Natalie Stopar,	Planner	Phone: Ext. 2297
--	---------	------------------

Attachments

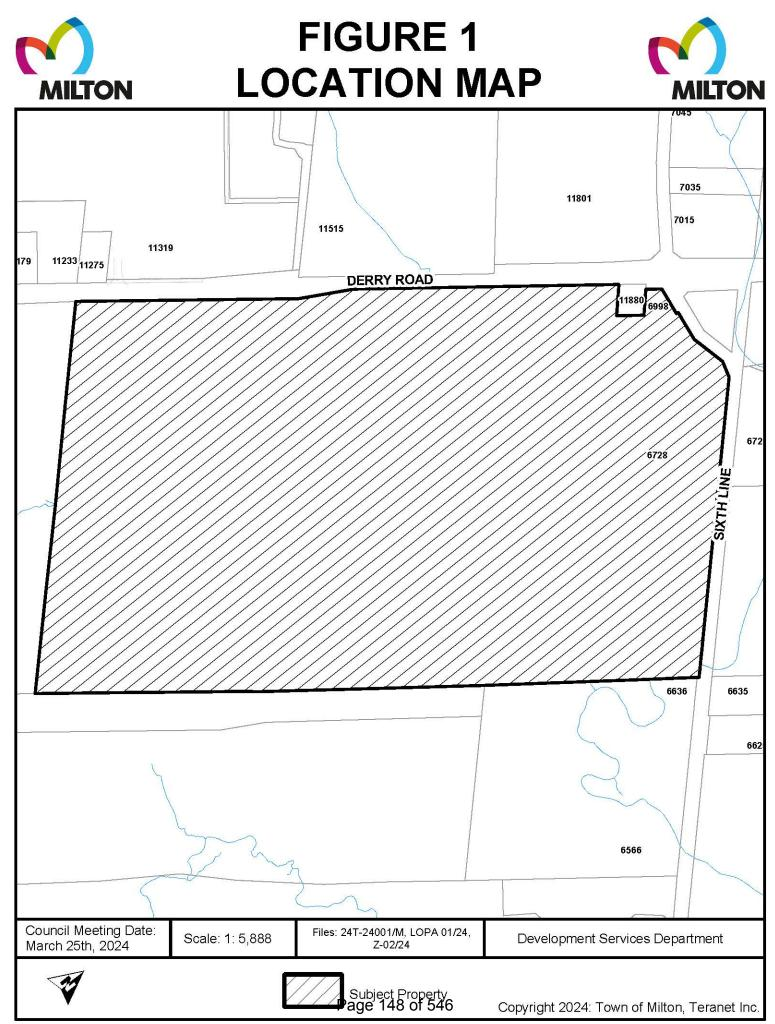
Figure 1 – Location Map Figure 2 – Concept Plan Blocks 1-3 Figure 3 – Concept Plans Block 4 Appendix 1 – Draft Plan of Subdivision Appendix 2 – Draft Official Plan Amendment Appendix 3 – Draft Zoning By-law Amendment

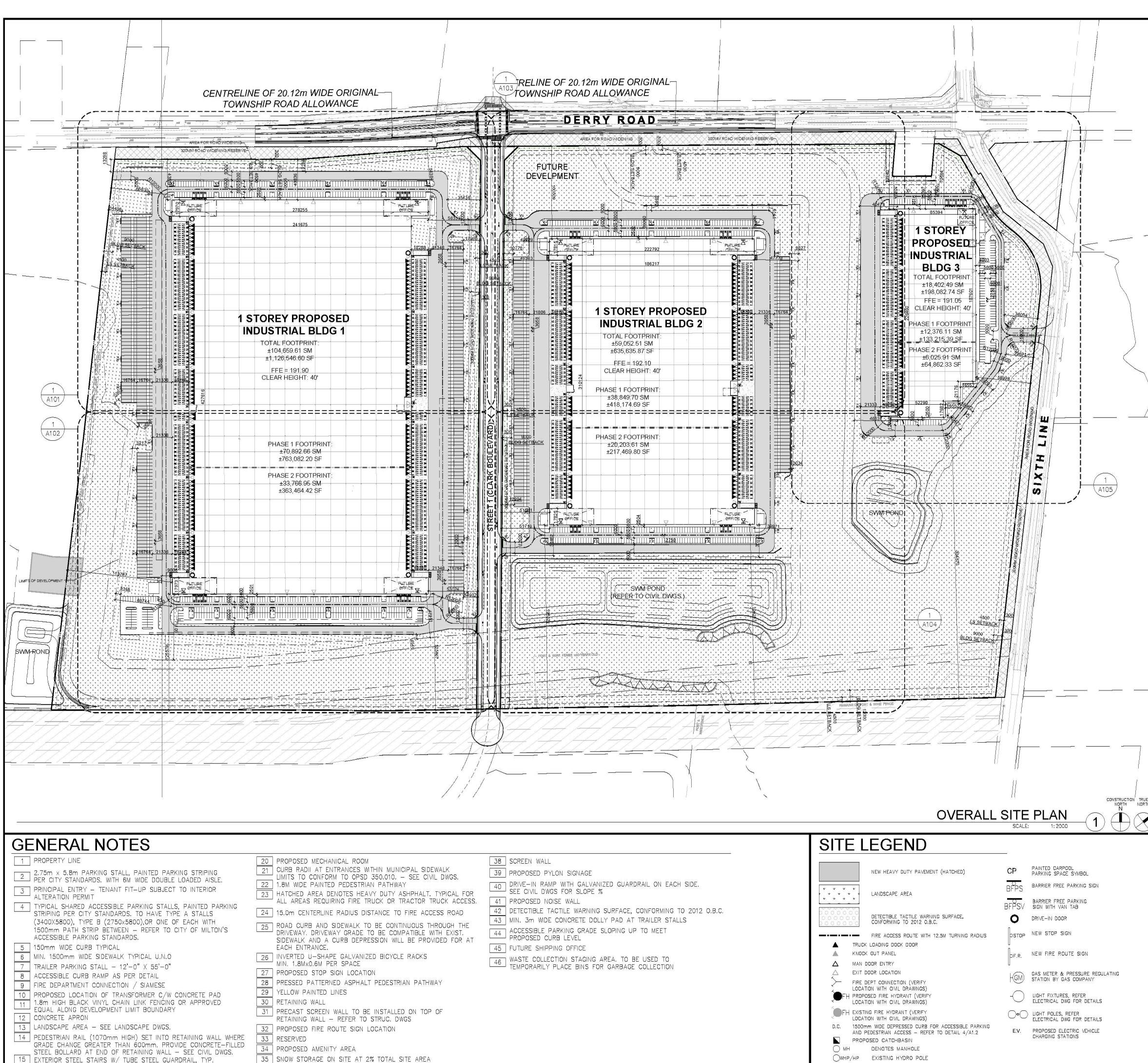
Approved by CAO Andrew M. Siltala Chief Administrative Officer



Recognition of Traditional Lands

The Town of Milton resides on the Treaty Lands and Territory of the Mississaugas of the Credit First Nation. We also recognize the traditional territory of the Huron-Wendat and Haudenosaunee people. The Town of Milton shares this land and the responsibility for the water, food and resources. We stand as allies with the First Nations as stewards of these lands.

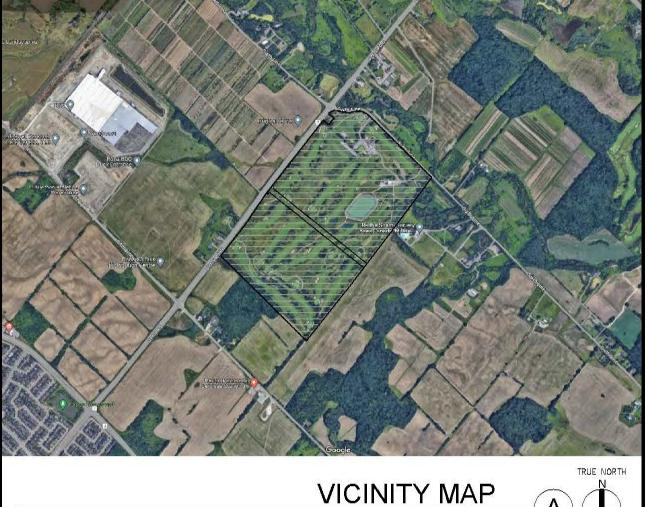




EXTERIOR STEEL STAIRS W/ TUBE STEEL GUARDRAIL, TYP. 16 TRUCK LOADING DOCK (TYPICAL) 36 PROPOSED CHAIN-LINK FENCE LOADING SPACE - L.S. (MIN. 12.0m X 3.5m) 19 PROPOSED ELECTRICAL ROOM

- 37 CONCRETE/STEEL SAFETY BOLLARD

BLC	CAU		N: IF	TH	IS SH	EE	IS N	012	4°X36	' IT IS A REDUCED PRI
	DG 1-Zoning Matrix		T			h.				
Prov	vision		Requ	ired (M	l1 Zone)	Ргоро	sed (M1-	XX Zone)		
Zoni	ing Category		M1 Z	one	995	M1-XX	(76		ad 122
	Frontage (min)		40.0	and the second sec		388.53	0			Suite 300 . Canada
Lot Area (Block 1)		0.80	ha		211,95	anota elle segui			hway 7, Suite 300 L4H 0R1, Canada P 905.760.1221	
Gross Floor Area		N/A		0.94	104,66	ALIMAL STATE			5220 Highway 7, an, ON L4H 0R1 P 905	
Lot Coverage (with municipal services) Front Yard Setback (Min)		10000000000000	No maximum		Contractor and a second	49.38%				
			9.0 m		-	43.84 m		- P		
Interior Side Yard Setback (Min)		3.0 m			NUCLEUR CONTRACTOR	66.63 m			Vaughan,	
Exterior Side Yard Setback (Min)		9.0 m	9.0 m			53.02 m				
Rear Yard Setback (Min)			m		Second in the second	125.58 m				
	dscape Open Space (min)	·	10%			16.859	6			
	nber of Parking Spaces (min)		572 in) 14			469			- 00	
	nber of Accessible Parking Sp nber of Loading Spaces (min)					16 155				
	rcle Parking (min)			14			18			
NUT TO A	ding Height (max)		15 m	i		2010 CALCON 101007-21	im			
						1.3.7.10	13.716 m			
BLC	DG 2-Zoning Matrix									ASU ASU
	vision		Root	ina d 7 NA	1 7000)	Brono	cod (NA1	XX Zone)		
NUV 0	9 - 200 M			Required (M1 Zone) M1 Zone				AA Zonej	- P	
	ing Category Frontage (min)		40.0			M1-XX	N			REE N
	Frontage (min) Area (Block 2)		0.80	7)7 m ²			
an enancement of the state	area (Block 2) ss Floor Area		0.80	112			154, 107 m² 59,053 m²		u	
	ss Floor Area Coverage (with municipal set	rvices		naximun	'n	38.329				
(t Yard Setback (Min)	ivices)	9.0 m			100.51				
And in case of the local division of the loc	rior Side Yard Setback (Min)		3.0 m	what is a second s		39.97	Hafahara			
	rior Side Yard Setback (Min)		9.0 m			49.23				r ₹⊑≤
	r Yard Setback (Min)		12.01			194.29				
	dscape Open Space (min)		12.0	ener:		15.26%	10000 A 2			
Number of Parking Spaces (min)		344			296					
Number of Accessible Parking Space (min)		territe nite	and the second						ASSO-	
Number of Loading Spaces (min)		9			12 109				poor la	
Bicycle Parking (min)		10			12				8° ° 10	
	ding Height (max)		15 m			13.716	ām			O ARCHITECTS Z
										Ang Pacha.
BLC	OG 3-Zoning Matrix									ANA CATALINA ROCHA
0.558	vision		Regu	lired (M	1 Zone)	Propo	sed (M1-	XX Zone)		THE LICENCE HART
40.400.0000	ing Category		10.0 T152046.00.5	M1 Zone			M1-XX			ANA CATALINA ROCHA
Lot Frontage (min)		40.0				96.51m(66.05+30.51)				
Lot Area (Block 3)		24.50A - 50450707173845	0.80 ha			60,346 m ²				
	ss Floor Area		N/A	a construction of the second			18,402 m²			σ
	Coverage (with municipal se	rvices)					30.49%			
Front Yard Setback (Min)			9.0 m			m				
Interior Side Yard Setback (Min)		3.0 m	1		40.48	40.48 m			<u>o</u> ⁺	
Exte	erior Side Yard Setback (Min)		9.0 m				14.18 m		0	
Rear Yard Setback (Min)		12.0	12.0 m			304.87 m			7	
	dscape Open Space (min)		10%			39.60%	/a			
	nber of Parking Spaces (min)		140			132				1
	nber of Accessible Parking Sp					6			_	1
Number of Loading Spaces (min)		and the second sec	5			51		— -		
	cle Parking (min)		4			1.040	4		-	
Buil	ding Height (max)		15 m			13.716	o M			I LLL
	536 · · · ·			<i>16</i>	41. · ·			1.1.1.1.1.1.1.1.1.1.1.1.1.1.1.1.1.1.1.		
	ĺ		â	t -	g	t .	BLD	<u>t</u>	Propased	ک ا
ZBL	Minimum ZBL Requierments	Requirement BLD 1 (M1 Zonel	Proposed BLD 1	Requirement BLD 2 (M1 Zone)	Praposed BLD 2	Requirement BLD 3 (M1 Zone)	sed BI	Total Requîrement	oposed	
Sec.	wannum zou kequierments	quìrem SLD 1 (M Zonel	sodi	quĩrem 3LD 2 (N Zone)	Sodi	quìrem SLD 3 (N Zone)	Proposed 3	P Linb	Proposed	
		Å "	Ρr	а "	Å	Å,	ă	a a		
N/A	Warehouse Building GFA Approx	(1956) a transfer	104,660 m²	1 1 1970 (1970)	59,053 m²	Station was a	18,402 m²		0	
NLTA	Office Space GFA (5% of	N/A	E 222 2	N/A	2002	N/A	070 2	1		
N/A	warehouse)		5,233 m²	ļ	2,953 m²		920 m²		2 M	
	For the first 1,000m2; 1 parking space per 30m2 of gross floor area									
									(HI)	
	For gross floor area between 1,001m2 to 5,000m2 1 parking								T You	
	space per 100 m2 of gross floor	page at the part of the second	- Maria e c				210 March 1	1.00 million		
	area	520	46 9	315	296	131	132	966	897	
014	Gross floor area greater than									
016-2014	5,000m2 ; 1 parking space of 200m2 of gross floor area.								10	
	(As per section 5.2, 10% decucted									
Βγ-l	from GFA)								, in the second s	
<u>60</u>	Number of Accessible Parking	13	16	9	12	5	6	27	34	
nin	Spaces Bioxele Parking	1873.	0159	(43) (1293	\$ 	1029	64	AP6755	67, 6728 MILT
Zoning By-law	Bicycle Parking 3% of the required parking spaces	16	18	9	12	4	4	28	34	
Zonin	Loading Spaces									
Zonin	3 Loading space +1 additional	14	155	9	109	5	51	28	315	
Zonir	1.241 and Million and a second difference of the second difference o	14	CCT	9	103	5	10		10 10 10	
Zonir	loading space for each additional 9,300 m2 or fraction thereof in						ļ			
Zonin	loading space for each additional			<u>.</u>						
Zonin	loading space for each additional 9,300 m2 or fraction thereof in								2	
Zonir	loading space for each additional 9,300 m2 or fraction thereof in			and the second		(12)	- Al			
Zonir	loading space for each additional 9,300 m2 or fraction thereof in	- Charles					A			PLAN
Zonir	loading space for each additional 9,300 m2 or fraction thereof in	-					R		897 34 34 315 315	
Zonir	loading space for each additional 9,300 m2 or fraction thereof in						R			
Zonir	loading space for each additional 9,300 m2 or fraction thereof in									LL SITE PLAN REMARKS ED FOR SPA



SCALE:

A

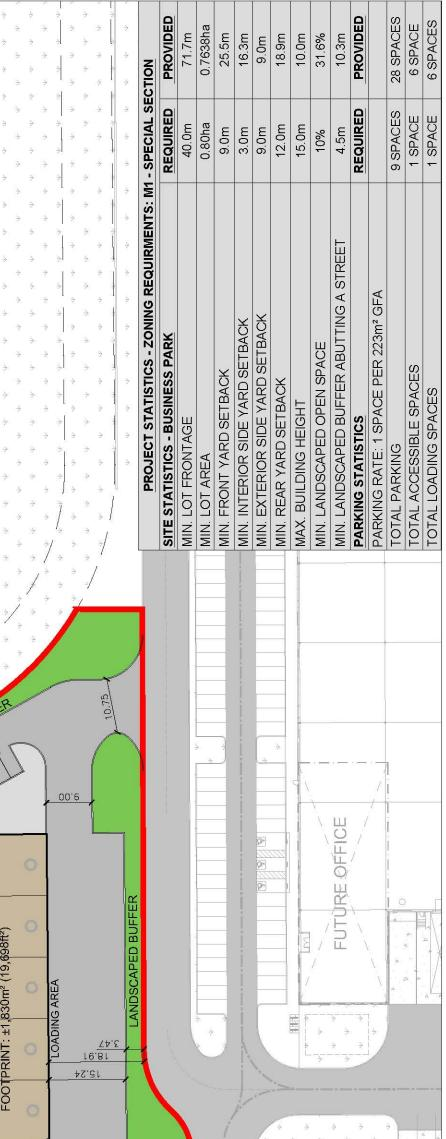
N.T.S.

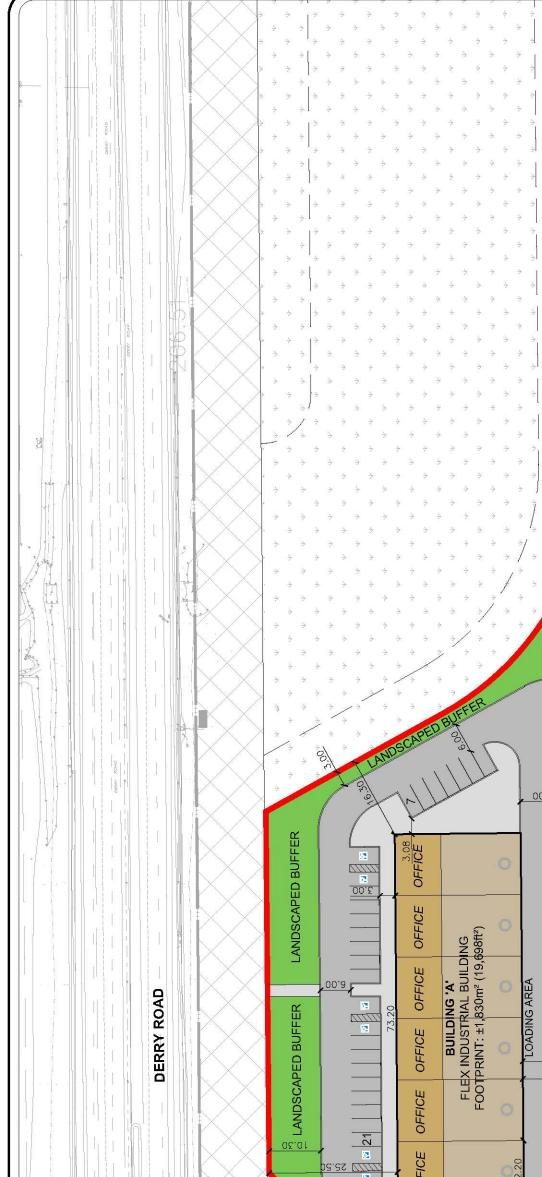
OVERAL -PA/PM: C.R. DRAWN BY: ΗW TOR21-0016-01 JOB NO.: SHEET A100

Figure 2 - Concept Plan Blocks 1-



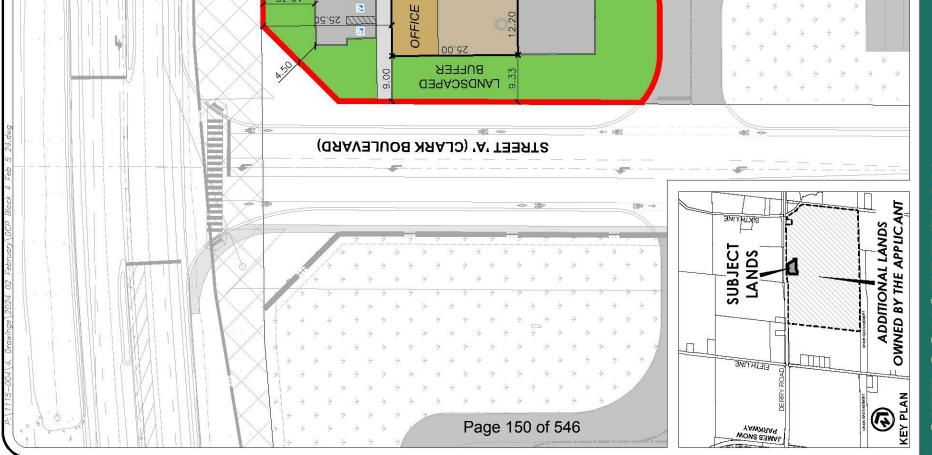


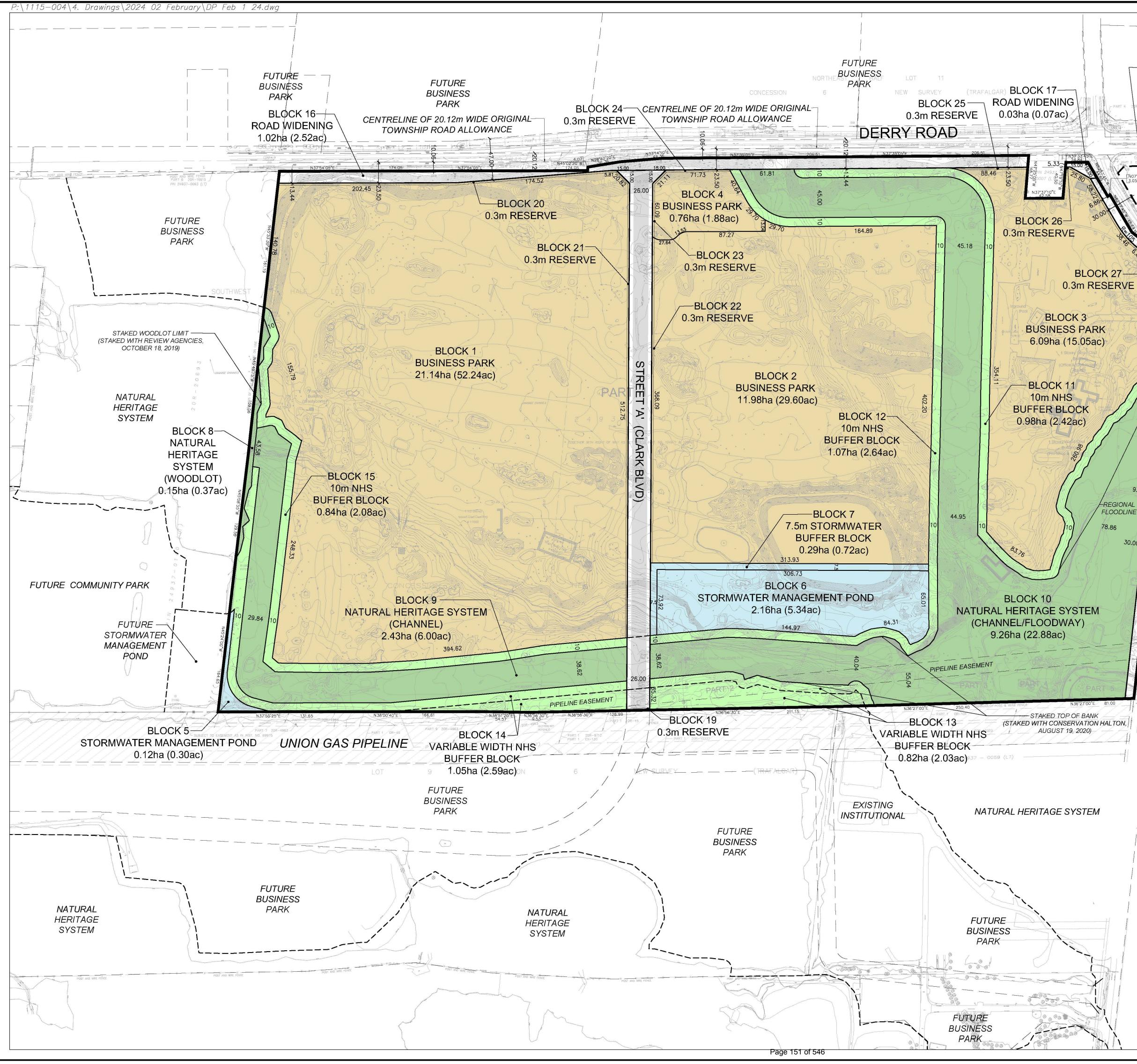




PART OF LOT 10, CONCESSION 6, NEW SURVEY TOWN OF MILTON, REGIONAL MUNICIPALITY OF HALTON

COR Ś ANATOLIA INVESTMEN **CONCEPT PLAN** SITE





-OTHER LANDS DERRY ROAD, OWNED BY APPLICANT TO BE DEDICATED SUBJECT-TO THE TOWN LANDS UNION GAS EASEMENT UNION GAS EASEME NATURAL HERITAGE SYSTEM **KEY PLAN** PAR⁻ **DRAFT PLAN OF SUBDIVISION** ANATOLIA INVESTMENTS CORP. FILE # 24T-24001/M PART OF LOT 10, CONCESSION 6, NEW SURVEY TOWN OF MILTON, **REGIONAL MUNICIPALITY OF HALTON OWNERS CERTIFICATE** I HEREBY AUTHORIZE GLEN SCHNARR & ASSOCIATES INC. TO PREPARE AND SUBMIT THIS DRAFT PLAN OF SUBDIVISION TO THE TOWN OF MILTON FOR APPROVAL. R. Omcapach SIGNED DATE: NOVEMBER 28, 2023 HLXIS **BEKIR ELMAAGACLI** ANATOLIA INVESTMENTS CORP SURVEYORS CERTIFICATE I HEREBY CERTIFY THAT THE BOUNDARIES OF THE LANDS TO BE SUBDIVIDED AS LINE SHOWN ON THIS PLAN AND THEIR RELATIONSHIP TO ADJACENT LANDS ARE -FLOODLINE CORRECTLY AND ACCURATELY SHOWN. DATE: NOVEMBER 11, 2022 SIGNED ROBERT D. McCONNELL ONTARIO LAND SURVEYOR -BLOCK 18 ADDITIONAL INFORMATION ROAD WIDENING (UNDER SECTION 51(17) OF THE PLANNING ACT) INFORMATION REQUIRED BY 0.63ha (1.56ac) CLAUSES A, B, C, D, E, F, G, J & L ARE SHOWN ON THE DRAFT AND KEY PLANS. H) MUNICIPAL AND PIPED WATER TO BE PROVIDED I) CLAY SILT, SAND, GRAVEL K) SANITARY AND STORM SEWERS TO BE PROVIDED LAND USE SCHEDULE AREA AREA BLOCKS LAND USE (ha) (ac) 35'09'00"E **BUSINESS PARK** 39.97 98.77 1-4 STORMWATER MANAGEMENT POND 5, 6 2.28 5.63 STORMWATER MANAGEMENT POND BUFFER 0.29 0.72 7 NATURAL HERITAGE SYSTEM (NHS) 8-10 11.84 29.26 NATURAL HERITAGE SYSTEM BUFFERS 11-15 4.76 11.76 ROAD WIDENINGS 16-18 1.68 4.15 0.3m RESERVES 19-27 0.06 0.15 26.0m COLLECTOR R.O.W. (610m LENGTH) 3.98 1.61 TOTAL 62.49 27 154.42 NOTES - COLLECTOR TO ARTERIAL DAYLIGHT TRIANGLE = 15m x 15m - PAVEMENT ILLUSTRATION IS DIAGRAMMATIC COMPANIES Gold Standar 1 SCALE 1:2000

(24 x 36) FEBRUARY 1, 2024

Glen Schnarr & Associates Inc.

AMENDMENT NUMBER XX

TO THE OFFICIAL PLAN OF THE TOWN OF MILTON

Part of Lot 10, Concession 6 NS (Trafalgar) 6728 Sixth Line Town of Milton (Town File: LOPA-XX/22)

AMENDMENT NUMBER XX

TO THE OFFICIAL PLAN OF THE TOWN OF MILTON

- PART 1 THE PREAMBLE, does not constitute part of this Amendment
- PART 2 THE AMENDMENT, consisting of the following text constitutes Amendment No. XX to the Official Plan of the Town of Milton

PART I: THE PREAMBLE

THE TITLE

This amendment, being an amendment to the Official Plan of the Town of Milton shall be known as:

Amendment No. XX To the Official Plan of the Town of Milton

6728 Sixth Line Part of Lot 10, Concession 6 New Survey (Trafalgar) (Town of Milton) (LOPA XX/22)

PURPOSE OF THE AMENDMENT

The purpose of this amendment is to add Specific Policy Area XX to the lands municipally identified as 6728 Sixth Line and legally described as Part of Lot 10, Concession 6 NS (Trafalgar).

LOCATION OF THE AMENDMENT

The subject lands are located on the south side of Derry Road, on the west side of Sixth Line, and east of Fifth Line. The lands are municipally identified as 6728 Sixth Line and are legally described as Part of Lot 10, Concession 6 NS (Trafalgar), Town of Milton.

BASIS OF THE AMENDMENT

The proposed amendment to the Derry Green Corporate Business Park Secondary Plan would permit the development of three industrial buildings with frontage onto Derry Road, within the Street Oriented Business Park overlay.

The LOPA is needed to allow surface parking between buildings and along Derry Road. This is essential for optimizing operational efficiency. The thorough design of the proposed buildings upholds urban design principles, ensuring a commanding and aesthetically pleasing street presence.

Furthermore, the deliberate emphasis on appropriate streetscaping along Derry Road extends beyond functional considerations, aiming to integrate seamlessly with the surrounding urban context and elevate the overall visual and experiential qualities of the public realm. The LOPA seeks to facilitate limited surface parking between buildings and along Derry Road, reflecting a comprehensive approach that balances functionality, and urban design principles.

PART II: THE AMENDMENT

All of this part of the document entitled Part II: THE AMENDMENT consisting of the following text constitutes Amendment no. to the Town of Milton Official Plan.

DETAILS OF THE AMENDMENT

The Official Plan of the Town of Milton is hereby amended by Official Plan Amendment No. XX pursuant to Sections 17 and 21 of the Planning Act, as amended, as follows:

- 1.0 Map Change
 - 1.1 Amending Schedule I1 "Urban Area Specific Policy Areas" by adding Special Policy Area No. XX to the lands at 6728 Sixth Line (known legally as Part of Lot 10, Concession 6 NS (Trafalgar)).

2.0 Text Change

2.1 Adding the following text to Section 4.11 "Specific Policy Area":

4.11.3.XX The land identified as Specific Policy Area No. XX on Schedule I1 of this Plan, being the lands at 6728 Sixth Line are permitted to allow surface parking between the building and the street, within the Street Oriented Business Park overlay designation on the south side of Derry Road between Fifth and Sixth Line, at lands located at 6728 Sixth Line.

THE CORPORATION OF THE TOWN OF MILTON

BY-LAW NO.XX.2024

BEING A BY-LAW OF THE TOWN OF MILTON TO ADOPT AN AMENDMENT TO THE TOWN OF MILTON OFFICIAL PLAN PURSUANT TO SECTION 17 OF THE PLANNING ACT, AS AMENDED, IN RESPECT OF THE LANDS MUNICIPALLY IDENTIFIED AS 6728 SIXTH LINE, LEGALLY DESCRIBED AS PART OF LOT 10, CONCESSION 6, FORMER GEOGRAPHIC SURVEY OF TRAFALGAR, TOWN OF MILTON IN THE REGIONAL MUNICIPALITY OF HALTON (FILE NO. LOPA XX/22)

The Council of the corporation of the Town of Milton, in accordance with the provisions of Sections 17 and 21 of the Planning Act R.S.O. 1990, c. P.13, as amended, hereby enacts as follows:

- Amendment No. XX to the Official Plan of the Town of Milton, to amend Schedules I1 of the Town of Milton Official Plan to provide for permission to allow parking between Derry Road and buildings, within the Street Oriented Area overlay, at lands located at 6728 Sixth Line and legally described as part of Lot 10, Concession 6, Former Geographic Survey of Trafalgar, Town of Milton, consisting of the attached maps and explanatory text, is hereby adopted.
- 2. Pursuant to Subsection 17(27) of the *Planning Act*, R.S.O. 1990, c. P. 13, as amended, this Official Plan Amendment comes into effect the day after the last day for filing a notice of appeal, if no appeal is filed pursuant to Subsections 17 (24) and (25). Where one or more appeals have been filed under Subsection 17 (24) or (25) of the said Act, as amended, this Official Plan Amendment comes into effect when all such appeals have been withdrawn or finally disposed of in accordance with the direction of the Local Planning Appeal Tribunal.
- 3. In the event that the Regional Municipality of Halton, being the Approval Authority, has declared this Official Plan Amendment to not be exempt, the Clerk is hereby authorized and directed to make application to the Approval Authority for approval of the aforementioned Amendment Number XX to the Official Plan of the Town of Milton.

READ A FIRST, SECOND AND THIRD TIME and FINALLY PASSED this ** day of ********, 2024

Gordon A. Krantz

_Mayor

Town Clerk

Troy McHarg

THE CORPORATION OF THE TOWN OF MILTON

BY-LAW NO.XXX.2024

BEING A BY-LAW TO AMEND THE TOWN OF MILTON COMPREHENSIVE ZONING BY-LAW 016-2014, AS AMENDED, PURSUANT TO SECTION 34 OF THE PLANNING ACT IN RESPECT OF THE LANDS DESCRIBED AS PART OF LOT 10, CONCESSION 6, NEW SURVEY, FORMER GEOGRAPHIC SURVEY OF TRAFALGAR, TOWN OF MILTON, REGIONAL MUNICIPALITY OF HALTON, MUNICIPALLY KNOWN AS 6728 SIXTH LINE (ANATOLIA GROUP) – TOWN FILE Z-XX/22

WHEREAS the Council of the Corporation of the Town of Milton deems it appropriate to amend Comprehensive Zoning By-law 016-2014, as amended and repeal Comprehensive Zoning By-law 144-2003 on the subject lands;

AND WHEREAS the Town of Milton Official Plan provides for the lands affected by this by-law to be zoned as set forth in this by-law;

NOW THEREFORE the Council of the Corporation of the Town of Milton hereby enacts as follows:

- 1. THAT Schedule A to Comprehensive Zoning By-law 016-2014 is hereby further amended by changing the existing 'Golf Course Zone (GC)' and 'Natural Heritage System (NHS)' Zone symbols to 'Business Park' (M1) Zones, site-specific 'Business Park' (M1*XXX) Zone, 'Open Space-2' (OS-2) Zone and 'NHS' Zone symbol shown on Schedule 'A' attached hereto.
- 2. THAT Section 13.1 of Comprehensive By-law 016-2014 is hereby further amended by adding subsections 13.1.1.AAA and 13.1.1.BBB as follows:

Business Park - Special Section (M1*XXX) Zone

i) Special Site Provisions:

- a) Notwithstanding the non-residential parking requirements as set out in Section 5.8.2 (ii), Table 5G to the contrary, parking spaces at a rate of 1 space per 223 m² of Gross Floor Area (GFA), shall be provided on site for the following uses:
 - i. Industrial warehouse/distribution centre; and
 - ii. Accessory Office.
- b) Notwithstanding the zoning standards as set out in Section 8.2, Table 8B to the contrary, lot area minimum shall be 0.76 ha.
- 3. THAT Schedule A to Comprehensive Zoning By-law 144-2003 applicable to these lands are hereby repealed and included in Comprehensive By-law 016-2014 shown on Schedule 'A' attached hereto.
- 4. THAT if no appeal is filed pursuant to Section 34(19) of the Planning Act, R.S.O. 1990, c. P.13, as amended, or if an appeal is filed and the Local Planning Appeal Tribunal dismisses the appeal, this by-law shall come into force on the day of the passing. If the Local Planning Appeal Tribunal amends the by-law pursuant to Section 34(26) of the Planning Act, as amended, the part or parts so amended come into force upon the day the Tribunal's Order is issued directing the amendment or amendments.

READ A FIRST, SECOND AND THIRD TIME and FINALLY PASSED this ** day of ********, 2024

Mayor

Gordon A. Krantz

Town Clerk

Troy McHarg

