

Report To: Council

From: Jill Hogan, Acting Commissioner, Development Services

Date: February 7, 2022

Report No: DS-010-22

Subject: Technical Report: Milton Mobility Hub - Central Business District,

Milton GO Major Transit Station Area & Downtown Milton Urban

Growth Centre (Town Files: LOPA 07-21 and ZBLA 18-21)

Recommendation: THAT Staff Report DS-010-22 outlining the Town Initiated

Official Plan and Zoning By-Law Amendments be APPROVED;

AND THAT staff be authorized to bring forward the amendments to the Town of Milton Official Plan and the Zoning By-law for

Council adoption;

AND THAT Official Plan Amendment No. 70, as adopted, be

submitted to the Region of Halton for approval;

AND THAT the Acting Commissioner, Development Services be authorised to effect any minor or technical modifications to the

Official Plan Amendment, as may be necessary;

AND THAT following the Region of Halton approval of the Local Official Plan amendment, the By-law for the Official Plan Amendment and the associated Zoning By-law Amendment be

brought forward for Council approval;

AND THAT WHEREAS the Planning Act limits the ability to apply for a minor variance for a 2-year period following the approval of this Zoning By-law, BE IT RESOLVED that a privately initiated

application for a minor variance may be made.

#### **EXECUTIVE SUMMARY**

This report recommends approval of the Milton Mobility Hub - Town Initiated Official Plan and Zoning By-law Amendments. The proposed amendments would update the local planning framework in accordance with Provincial and Regional policy directions, based on the findings of the Milton Mobility Hub Study.



Report #: DS-010-22 Page 2 of 14

#### **EXECUTIVE SUMMARY**

The results of the formal publication, agency circulation and review of the amendments are summarised in the report. Where necessary and appropriate, Staff has provided a response to the comments received.

#### REPORT

### **Background**

Milton's Mobility Hub is a strategic growth area centered on the Milton GO Station. It is rapidly becoming a focus for major developments and investment. As this transformation gathers pace, it is essential that the Town has a local planning framework that is fit for purpose. This planning framework will help to ensure that transit supportive uses, building heights and densities occur in a well planned and cohesive manner.

At its meeting on August 24, 2020, Council received the Milton Mobility Hub Study (Staff Report DS-028-20). The Milton Mobility Hub Study (referred to as the Study) is a proactive framework for the creation of a transit supportive, complete community. The public and stakeholders provided input to the vision and guiding principles, and offered feedback on development concepts.

At its meeting on April 12, 2021, Council directed Staff to advance short-term implementation measures in the form of a Town initiated Official Plan Amendment (OPA) and the implementing Zoning By-Law Amendment (ZBLA). The proposed OPA and ZBLA are the first step toward the implementation of the Study. The proposed amendments are consistent with the Council endorsed directions as outlined in the 'Milton Mobility Hub - Policy Direction Report' (Staff Report DS-026-21). Implementation of the Study will also need further comprehensive processes in the medium and long term as discussed in DS-026-21.

### Discussion

#### **Subject Lands:**

The Subject Lands are shown on Figure 1 - Location Map (Appendix 1). The Subject Lands correspond to the former Downtown Milton Urban Growth Centre (UGC). The UGC boundary was revised through Amendment No. 48 to the Regional Official Plan (ROPA 48). The effect of the OPA is to revise the UGC boundary and delineate the Milton GO Major Transit Station Area boundary (MTSA) in conformity with ROPA 48. The UGC and the MTSA share the same geography. It is generally defined by lands along Main Street East between Court Street in the west and Milton Leisure Centre in the east. It encompasses lands between the Dorset Park and Timberlea mature neighbourhood areas



Report #: DS-010-22 Page 3 of 14

### Discussion

to the north and south, respectively. The UGC/MTSA comprises a land area of approximately 110 hectares.

#### Intent:

The intent of the proposed amendments is to align existing policies and zoning provisions with the recommendations of the Milton Mobility Hub Study in conformity with ROPA 48. This is a proactive, shorter term initiative. It will ensure that the Town has an up to date, robust and relevant planning framework to guide the on-going transformation of the area around Milton's GO Station.

The recommended OPA and ZBLA are outlined below and attached to this report as Appendix 2 and Appendix 4, respectively.

### Official Plan Amendment (OPA):

The proposed Official Plan changes include:

- Identifying and delineating the Milton GO Major Transit Station Area (MTSA) and Downtown Milton Urban Growth Centre (UGC), in conformity with the Regional Official Plan (ROPA 48).
- Prescribing minimum block-level densities and maximum building heights and development densities, in conformity with ROPA 48 and in accordance with the Planning Act.
- Substituting the defined term Intensification Areas with a new defined term Strategic Growth Areas, in conformity with ROPA 48.
- Referring to other key terms, such as transit supportive, active frontages and public realm.
- Revising the policy for the redevelopment of employment uses and buildings, in conformity with ROPA 48.
- Adding a new policy for tall building tower design in keeping with the Town's Urban Design Guidelines.
- Distinguishing between the existing active frontages in the Downtown Supportive Area and the proposed active frontages in the MTSA/UGC.
- Clarifying the general intent and purpose of the policy relating to lot consolidation, in keeping with the Study.
- Modifying the built form policies in keeping with the Study and the Guidelines.
- Adding a new policy for the provision of electric vehicle charging stations in accordance with the Town's Climate Change Work Plan.



Report #: DS-010-22 Page 4 of 14

### Discussion

- Adding a new policy for land use compatibility assessment in accordance with Provincial and Regional policy and guidelines.
- Adding new policies for development in proximity to the rail corridor and rail setbacks, in accordance with Provincial policy and guidance.
- Modifying the policies for open space linkages and nodes, and clarifying their general intent and purpose.
- Replacing reference to a new urban square along the Main Street frontage with a reference to new station plazas at both entrances to the GO station.
- Modifying the policy for pre-zoning lands with holding provisions, in conformity with Provincial and Regional policy.
- Modifying the parking policies, in keeping with the Study.
- Adding key defined terms, for ease of understanding.

### Zoning By-Law Amendment (ZBLA)

The proposed changes to the Official Plan will be implemented by an accompanying ZBLA. The draft proposed changes to the Zoning By-Law include:

- Rationalizing the Mixed Use Urban Growth Centre and Downtown Supportive Area zones consistent with the new delineated boundary for the MTSA/UGC.
- Identifying a new 'Milton GO MTSA Cash-In-Lieu Parking Policy Area'.
- Revising the maximum permitted building heights and adding minimum/maximum permitted densities in the MTSA/UGC.
- Identifying the Milton GO MTSA Active Frontage Areas.
- Updating the transition clauses.
- Adding new definitions.
- Permitting balconies for mixed use buildings in any yard.
- Permitting outdoor retail display areas in front and exterior side yards in the MTSA.
- Permitting restaurant patios to encroach to the street line in the MTSA.
- Providing for the payment of cash in lieu of parking for non-residential uses proposed in the new 'Milton GO MTSA - Cash-In Lieu Parking Policy Area'.
- Adding new general parking and loading provisions for parking in the MTSA/UGC.
- Reducing the minimum off-street parking requirements for apartment buildings and mixed use buildings.



Report #: DS-010-22 Page 5 of 14

#### Discussion

- Revising the minimum bicycle parking requirements.
- Limiting the scope of the bicycle parking exception.
- Adding requirements for electric vehicle charging stations.
- Expanding the list of permitted residential uses.
- Expanding the list of permitted non-residential uses.
- Adding or modifying the footnotes to the table of permitted uses as follows:
  - Retaining space for employment uses.
  - Limiting certain uses on the main floor of a building in the Active Frontage Areas.
  - Limiting the scale of retail and retail service uses in a stand-alone building.
  - Adding a minimum outdoor amenity area requirement.
  - Applying a minimum density and minimum parking garage requirement for multiple attached dwellings.
  - o Adding a requirement for street oriented building entries.
- Revising the zone standards for the Urban Growth Centre Mixed Use zones as follows:
  - Increasing the maximum permitted lot coverage.
  - Adding minimum required block-level densities and maximum permitted development densities.
  - Adding special required front yard setbacks.
  - Reducing the minimum required interior side yard setback in the UGC-MU zone, but adding an increased setback requirement for the tower portion of a tall building.
  - Reducing the minimum stepped rear yard setbacks in the UGC-MU zone abutting a residential zone, but adding an increased special rear yard setback for lots on the north side of Main Street East, abutting a residential zone.
  - Revising the maximum permitted building heights.
  - Adding tower controls for the minimum required separation distance between towers and the maximum permitted floorplate sizes.
- Adding footnotes to the table of zone standards as follows:
  - Requiring special step backs above the podium or building base.



Report #: DS-010-22 Page 6 of 14

### Discussion

- o Requiring a sun-shadow analysis for lots abutting a residential zone.
- Requiring a minimum floor to ceiling height for non-residential uses on the main floor of a mixed use building.
- o Requiring a variation in height for multiple towers on the same lot.
- Requiring a pedestrian wind impact analysis for tall buildings.
- Placing a holding provision across all lands in the MTSA to require the completion of certain supporting studies and reports to the satisfaction of the Town.

#### Consultation Process:

The Milton Mobility Hub Study involved broad and in depth community engagement across three phases. In person community engagement has been supplemented by online consultation through the Town's Let's Talk platform. Key Staff representatives and external stakeholders provided, and continue to provide, key inputs and feedback for the project.

Halton Region and Metrolinx Staff were closely involved throughout all aspects of the study. Agency Staff were actively engaged as members of the Technical Advisory Committee. Staff from various Regional services and from Halton's School Boards provided valued inputs to the Study, especially the Community Facilities Study.

### **Open House:**

A virtual public open house was held on June 23, 2021 to give the public an opportunity to review the draft discussion concepts for the proposed draft amendments and to ask questions. Between August 9 and August 24, 2021, the public were invited to comment on the discussion concepts through the Let's Talk Milton on-line engagement tool. A summary of comments received and Staff responses was provided to Council as Appendix 4 to Staff report DS-076-21.

### Agency Consultation and Public Meeting:

In the course of the preparation of the OPA, Halton Region Staff were consulted and given an opportunity to review the proposals. Regional Staff provided comments to be addressed prior to adoption in a letter dated September 15, 2021 (Appendix 5: Attachment 1). Town Staff met with Regional Staff and provided a written response in a letter dated October 15, 2021 (Appendix 5: Attachment 2). In summary, Staff recommend the following actions:

• The provision of appropriate infrastructure will be addressed in the medium-term initiative as part of an Area Specific Plan.



Report #: DS-010-22 Page 7 of 14

### Discussion

- Town Staff will work with Regional Staff to address conformity concerns related to development criteria and monitoring for the achievement of the target proportion of residents and jobs through an Area Specific Plan.
- Town Staff acknowledge that an Area Specific Plan will need to establish Affordable Housing targets and inclusionary zoning policies in accordance with the Planning Act and applicable policies of the Regional Official Plan, as modified by ROPA 48. At a future Council meeting, Town Staff will bring forward recommendations for the completion of an assessment report prior to the introduction of inclusionary zoning policies for the MTSA.
- Town Staff are committed to working with the Region's Staff to facilitate the delivery of affordable housing as part of phased redevelopment of the Allendale Campus. Town Staff consider that additional height and density would be justified in the public interest if it is strictly tied to the delivery of affordable housing. Town Staff are recommending a height exceptions policy for affordable housing projects. The height and density exception policy in the draft OPA (Subsection 3.5.3.24 g) may be read in conjunction with the bonussing provisions in the current OP and implemented through Section 37 of the Planning Act prior to 18 September, 2022. For greater clarity, the height and density exception policy has been modified to specify criteria that will support the delivery of affordable housing units.

The proposed amendments were circulated for agency review. Town Staff reviewed the draft and provided comments. Written comments were received from Halton Catholic District School Board (HCDSB) in a letter dated November 5, 2021 (Appendix 5: Attachment 3). Town Staff met with HCDSB Staff to discuss the comments received.

As a result of all comments received, the following changes to the draft OPA are recommended:

- Outside the MTSA/UGC boundary, the proposed linkages on Town lands within the vicinity of Rotary/Livingston/Centennial Parks on Schedule C.7.B.CBD are amended to revert back to the notation as shown on the version of the Schedule adopted through OPA 31.
- Subsection 2.8.3.18 is modified by inserting "school yards" before "and parks."
- A new subsection 3.5.1.3 is added as follows:
  - "Progress toward achieving the general target proportion of residents and jobs shall be monitored at intervals not less frequently than at the time of the next required comprehensive Official Plan Review. If there are significant deficits or deviations from these targets, a strategy may be developed to redress them in conjunction with the Region."
- A new subsection 3.5.3.3 is added as follows:



Report #: DS-010-22 Page 8 of 14

### Discussion

"As the *UGC/MTSA* develops, on-going monitoring of growth will assist in the assessment of future *community facility* and *infrastructure* needs. The *Town* shall work in collaboration with the *Region*, School Boards and other *public agencies* to enable the timely delivery of *community facilities* and *infrastructure* as needs are identified."

- Subsection 3.5.3.24 e) is amended by adding the following:
  - "Where applicable, development proposals shall be subject to Section 2.10, Subsections 3.2.1.8 to 3.2.1.12 inclusive, and subsection 5.6.3 of the Official Plan".
  - In addition, where the MTSA overlaps with the Downtown Character Area, Schedule C.7.A.CBD is amended by reducing the maximum height from 4 storeys to 2 storeys for properties on Pearl Street. (This is consistent with the recently concluded Mature Neighbourhoods Study and the in effect Residential Low Density zoning regulations.)
- Subsection 3.5.3.24 g) is amended by modifying the height and density exceptions policy wording as follows:
  - "The maximum prescribed building *heights* and densities may be exceeded within the *Major Transit Station Area* when the *development* or redevelopment is proposed by a non-profit housing provider or is proposed by a partnership in which:
  - i) a non-profit housing provider has an interest that is greater than 51 per cent, and
  - ii) a minimum of 51 per cent of the units are intended as *affordable* or *assisted housing*."
- Subsection 5.10.6 amending the definition for "Floor Space Index (FSI)" is modified by adding:
  - "Community facilities and infrastructure are excluded from the calculation of FSI."

As a result of the agency comments received, the following changes to the draft ZBLA are recommended:

- Where the MTSA overlaps with the Downtown Character Area, Schedule D Central Business District Building Heights is amended by changing the notation for the properties on Pearl Street from "Min 3 Storeys and 10.5m Max 4 Storeys and 16.5m" to "Max 2 Storeys; height in accordance with the provisions of Table 6B". This schedule amendment would be consistent with the recently approved and in effect RLD1 zone regulations.
- New Schedule G is amended by removing the words 'Block Level'.
- The Transition clauses in Section 1.11.3 i), Section 1.11.3 ii), Section 1.11.5 ii), Section 1.11.5 ii) are updated and amended, as applicable



Report #: DS-010-22 Page 9 of 14

### Discussion

- Item 9 of the draft ZBLA adding a definition for "Block Level Density(ies)" is rescinded. Consequently, items 10 onwards are renumbered.
- Section 3 modifying the defined term 'Floor Space Index' is further amended by adding the following: "Premises or open space areas owned, operated or maintained in whole or in part by a public authority for a public use are excluded from the calculation of floor space index."
- Section 3 adding a definition for 'Guest Suite or Unit, Apartment' is further amended by replacing the phrase "that can be used by visitors to the building as overnight temporary accommodation" with "that can be used temporarily by visitors to the building as overnight accommodation"; and by adding the word "dwelling" after "does not constitute an apartment"
- Section 3 modifying the defined term 'Mixed Use Building' is further amended by revising the phrase "where the *uses* are separated horizontally and vertically" to read "where the residential *uses* are separated horizontally and/or vertically from the non-residential uses".
- Section 3 adding the defined terms 'Parking Space, Bicycle (Long-Term)' and 'Parking Space, Bicycle (Short-Term) is further amended by revising "bicycle parking spaces" to read "a bicycle parking space".
- Section 3 adding the defined term 'Step Back' is further amended by removing the second sentence.
- Section 5.5.1 iv) is further amended by revising the words "the platform of such *parking space* may have dimensions of not less than 2.4 metres by 5.0 metres" to read "the lower *parking* stall and the elevated platform above such *parking space* may have dimensions of not less than 2.4 metres by 5.0 metres unobstructed".
- Section 5.5.1 v) is further amended by adding "and/or areas" after "loading spaces".
- Section 5.8.1 i) modifying Table 5E is further amended by adding a number (\*1) to the table in the row containing UGC-MU *Apartment Buildings*.
- Section 5.8.1 i) is further amended by adding a footnote (\*1) to Table 5E to read as follows:
  - "(\*1) For lands within the UGC-MU designation shown to contain a star symbol followed by a number, on schedules to this By-law, the special *parking* provisions in Section 13.1.1 of this By-Law shall only apply where the required *parking* rate is less than the *parking* requirements in Table 5E."
- Section 5.8.2 i) modifying Table 5F is further amended by adding a number (\*1) and a number (\*2) to the table in the row containing UGC-MU *Mixed Use Buildings*, and by adding a number (\*2) to the table in the row containing MU *Mixed Use Buildings*.



Report #: DS-010-22 Page 10 of 14

### Discussion

- Section 5.8.2 i) is further amended by adding footnotes to Table 5F to read as follows:
  - "(\*1) For lands within the UGC-MU designation shown to contain a star symbol followed by a number, on schedules to this By-law, the special *parking* provisions in Section 13.1.1 of this By-Law shall only apply where the required *parking* rate is less than the *parking* requirements in Table 5F."
  - "(\*2) The *parking* rate for *mixed-use buildings* shall apply to all *dwelling units* in *buildings* sharing a mutual *podium* containing a mix of *residential* and non-residential *uses."*
- Section 7.1 is further amended by inserting "or *Unit*" after the words "*Guest Suite*" in the list of Residential Uses under the Permitted Uses column.
- Section 7.2 adding Table 7C-1 is further amended by adding a \*8 in the Floor Space Index - Minimum Row under the column heading UGC-MU.
- Section 7.2 adding footnotes to Table 7C-1 is further amended by removing from (\*7) the words: "Where abutting a *street line*".
- Section 7.2 adding footnotes to Table 7C-1 is further amended by adding a footnote
  (\*8) to read: "For Dwelling, Back to Back Townhouse; Dwelling, Multiple; and
  Dwelling Stacked Townhouse the minimum density shall be 100 units per net
  hectare".

Notice of the public meeting was provided pursuant to the requirements of the Planning Act. The public meeting was held on October 4, 2021 to present the amendments for public input. No members of the public came forward to address the Council with regard to the proposed amendments. Six written submissions were received and circulated to Council prior to the Public Meeting. The written submissions are attached to this report as Appendix 6. In summary, the written submissions requested the following changes:

- that the maximum density proposed for 821 Main Street East be increased to 4.0 FSI:
- that the proposed policy for the redevelopment of employment lands (Section 2.7.3.13 e) [new]) should be modified to be more flexible and put the onus on a technical study to determine the amount of employment space required to retain a similar number of jobs on site in a mixed-use redevelopment;
- that the maximum height and density proposed for 409 and 425-439 Main Street East should be increased to 15 storeys and 5.0 FSI;
- that the proposed rear yard setbacks north of Main Street East, west of Ontario Street North be reduced to 0.0 metres;



Report #: DS-010-22 Page 11 of 14

### Discussion

- that Schedule G of the OPA include the lands north on Pearl Street within the minimum block level densities:
- that the proposed maximum height and density provisions be removed and/or that bonussing provisions for height and density be introduced; and,
- that the 'Cash In Lieu of Parking Policy Area' be extended to include the whole of the MTSA.

Staff has carefully considered the comments received.

The Planning Act clearly contemplates that Local Municipalities will set maximum permitted building heights and maximum permitted development densities within a Protected Major Transit Station Area.

The proposed maximum height and density provisions are consistent with the findings of the Milton Mobility Hub Study. The Study was a major comprehensive planning exercise. It involved extensive community and stakeholder involvement. Through built form modelling the Study demonstrated that the height and density provisions would meet the required population target for the Downtown Milton Urban Growth Centre.

The Study identified a Primary and a Secondary Zone. The Primary Zone is the area closest to the station. It has the greatest potential for intensification. Taller buildings and greater densities are proposed in this area around the station and closest to the rail corridor. The Secondary Zone includes the properties on the north side of Main Street East and on the west side of Ontario Street and north of Pearl Street. The Secondary Zone provides opportunities for mid-rise intensification. Building heights in the Secondary Zone are planned to establish a predominantly mid-rise built form and provide a transition in scale towards the historic downtown core and the mature neighbourhood areas.

Based on the Study recommendations, Staff do not support any changes to the maximum permitted heights in the Secondary Zone. Having reviewed the evidence submitted on behalf of 821 Main Street East however, Staff has concluded that the maximum permitted density of 3.0 FSI may be too restrictive and inconsistent with the optimal development of buildings up to a maximum of 8 storeys in height. Therefore, Staff recommend that the areas identified with a maximum building height of 8 storeys, which includes the lands at 409, 425-439 and 821 Main Street East, be permitted to have a maximum density of 4.0 FSI.

The draft proposed minimum 20.0m minimum rear yard setback is only necessary for lots abutting the Dorset Park neighbourhood. Staff recommend modifying Table 7C-1 accordingly.

Having regard to the written comments received, Staff has reviewed the policy for redevelopment of employment lands (Section 2.7.3.13 e) [new]). The policy has been



Report #: DS-010-22 Page 12 of 14

### Discussion

modified to allow consideration of replacement employment space in a more compact, mixed-use urban form.

Both the provisions relating to the lands on the north side of Pearl Street and the bonussing provisions of the OP were addressed earlier in this report. The provisions for the Pearl Street lands are modified to be consistent with the Mature Neighbourhoods Study and the subsequently enacted Zoning By-Law regulations. The bonussing provisions of the OP, through agreements under Section 37 of the Planning Act, will cease to have a legally extant basis on 18 September 2022.

The 'Cash In-Lieu of Parking Policy Area' has been extended to include the entirety of the MTSA, except for lands zoned as Low Density Residential Area. The Low Density Residential Area is excluded because the Cash In-Lieu of Parking applies to the required parking for non-residential uses only.

In addition to the written submissions discussed above, Staff received two further requests by e-mail for consideration.

The first of these relates to the need for flexibility in order to facilitate a phased redevelopment of the Milton Mall. In response, Staff has identified four 'development blocks' at the Milton Mall, the Region's Allendale Campus, the Metrolinx lands on Main Street and the Milton Commons (Schedule C.7.D.CBD). These four blocks are major opportunities for comprehensively planned, transit oriented development and intensification. Each site will likely develop in phases as it transitions from its existing built form. Guided by a comprehensive master planning process, the heights and densities prescribed by the Amendments could be varied or transferred from one part of the site to another, consistent with achieving the overall development density for the block as a whole. Policy wording has been added to allow this more flexible and responsive approach for these key sites.

The second e-mail request relates to the introduction of a zoning standard for vertical bicycle parking. As a result, a new vertical bicycle parking size standard has been added to the draft ZBLA.

### Conclusion:

For the reasons outlined in Appendix 7, the recommended OPA has regard for matters of Provincial interest, is consistent with the Provincial Policy Statement, 2020 and conforms or does not conflict with the Growth Plan, 2019 as amended and the Region of Halton Official Plan. Staff are also of the opinion that the recommended OPA represents good planning and is in the public interest.

On the basis of the information and analysis provided in this report, Staff recommend that the OPA be adopted by Council. Following Council adoption, the OPA will be forwarded to the Region of Halton for approval. Under Section 17(36.1.4) of the Planning Act, there is no appeal of the Region's decision in respect of polices that identify the authorized uses



Report #: DS-010-22 Page 13 of 14

### Discussion

of land, and of buildings or structures on lands in a protected major transit station area; and that identify the minimum densities and maximum densities that are authorized with respect to buildings and structures on lands in the area; and that identify the minimum or maximum heights that are authorized with respect to buildings and structures on lands in the area. Following Regional approval the OPA and associated ZBLA will be brought forward to Council for approval.

### **Financial Impact**

Consideration of the financial implications of development is essential in the management of growth to ensure Milton's long-term financial sustainability. As noted in report DS-026-21, further financial analyses of the Mobility Hub area will be undertaken through the medium-term planning processes described above as additional details are expected to be available in the secondary planning process. Development of this area has also been incorporated into the updated Fiscal Impact Study for the Town.

Respectfully submitted,

Jill Hogan, MCIP, RPP Acting Commissioner, Development Services

For questions, please contact: David Twigg, Acting Director, Phone: Ext.

Planning Policy & Urban Design

### **Attachments**

Appendix 1: Figure 1 - Location Map

Appendix 2: Recommended Official Plan Amendment

**Appendix 3:** Official Plan Text Tracked Changes

Appendix 4: Recommended Zoning By-Law Amendment

**Appendix 5:** External Agency Comments

Appendix 6: Written Submissions

Appendix 7: Planning Policy Analysis

CAO Approval Andrew M. Siltala Chief Administrative Officer



Report #: DS-010-22 Page 14 of 14

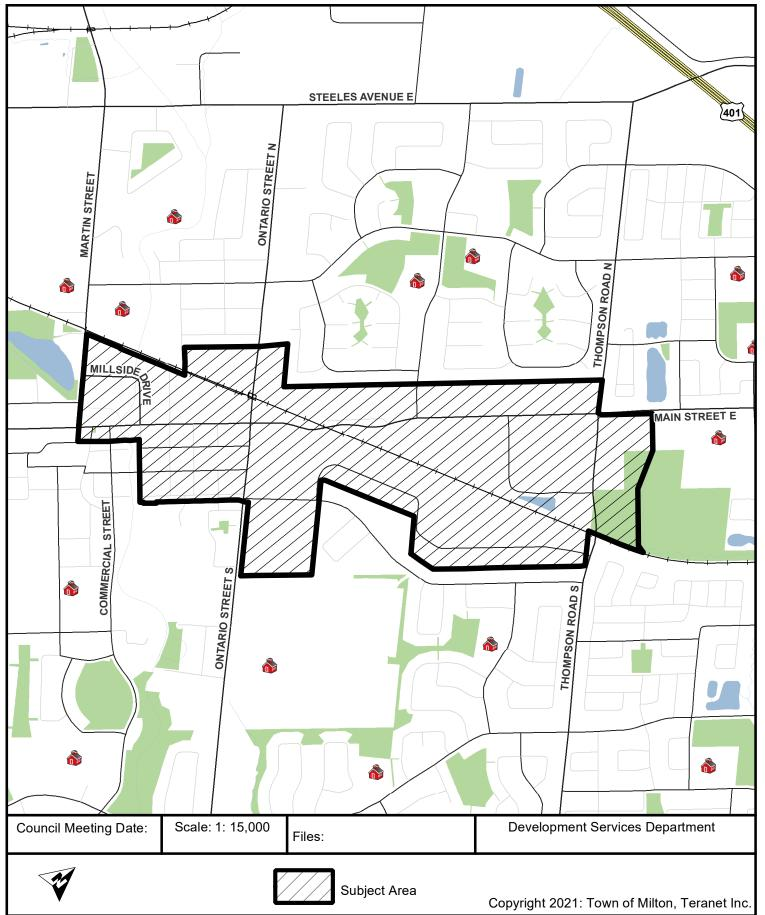
### **Recognition of Traditional Lands**

The Town of Milton resides on the Treaty Lands and Territory of the Mississaugas of the Credit First Nation. We also recognize the traditional territory of the HuronWendat and Haudenosaunee people. The Town of Milton shares this land and the responsibility for the water, food and resources. We stand as allies with the First Nations as stewards of these lands.



### FIGURE 1 LOCATION MAP





#### THE CORPORATION OF THE TOWN OF MILTON

BY-LAW NO. -2022

BEING A BY-LAW OF THE TOWN OF MILTON TO ADOPT AN AMENDMENT TO THE TOWN OF MILTON OFFICIAL PLAN PURSUANT TO SECTIONS 16, 17 AND 21 OF THE *PLANNING ACT*, AS AMENDED, TO ADOPT AMENDMENT NO. 70 MILTON MOBILITY HUB TO THE APPROVED OFFICIAL PLAN (LOPA-07/21)

The Council of the Corporation of the Town of Milton, in accordance with the provisions of Sections 16, 17 and 21 of the *Planning Act, R.S.O.* 1990, c. P.13, as amended, hereby enacts as follows:

- 1. THAT Amendment No. 70 to the Official Plan of the Corporation of the Town of Milton, attached hereto, is hereby adopted
- 2. THAT pursuant to Subsection 17(27) of the *Planning Act*, R.S.O. 1990, c.P. 13, as amended, this Official Plan Amendment comes into effect upon approval of the Official Amendment by the Region of Halton. Pursuant to subsection 17 (36.1.4) of the Planning Act, there is no right of appeal with respect to policies that are described in sub-clause 16 (16) (b) (i) or (ii) of the *Planning Act* in a lower tiers official plan with respect to a protected major transit station area or that address the maximum densities, or minimum or maximum, heights that are authorized with respect to buildings and structures on lands in a protected major transit station area that is identified in accordance with subsection 16 (16) of the *Planning Act*.
- 3. THAT in the event that the Regional Municipality of Halton, being the Approval Authority, has declared this Official Plan Amendment to not be exempt, the Clerk is hereby authorized and directed to make application to the Approval Authority for approval of the aforementioned Amendment Number 70 to the Official Plan of the Town of Milton.

### PASSED IN OPEN COUNCIL ON FEBRUARY 7, 2022

_		Mayor
	Gordon A. Krantz	
		Town Clerk
	Meaghan Reid	

# AMENDMENT NUMBER 70 TO THE OFFICIAL PLAN OF THE TOWN OF MILTON

**Subject: Milton Mobility Hub (Milton GO Major Transit Station Area)** 

The following text and schedules constitute

Amendment No. 70 to the Official Plan

Of the Town of Milton

February 2022

### **AMENDMENT NUMBER 70**

### TO THE OFFICIAL PLAN OF THE TOWN OF MILTON

PART I- THE PREAMBLE, does not constitute part of this

**Amendment** 

PART II- THE AMENDMENT, consisting of the following text

constitutes Amendment No. 70 to the Official Plan of the

**Town of Milton** 

### PART I: THE PREAMBLE

### THE TITLE

This amendment, being an amendment to the Official Plan to the Town of Milton shall be known as:

Amendment No. 70 to the Official Plan of the Town of Milton

### **PURPOSE OF THIS AMENDMENT**

The purpose of the amendment is to incorporate revisions to various sections of the Town's Official Plan, related to the Central Business District, Downtown Milton Urban Growth Centre (UGC) and Milton GO Major Transit Station Area (MTSA). The revisions are necessary to align the Town's planning policy framework with the recommendations from the Milton Mobility Hub Study conducted by a team of consultants led by R.E. Millward & Associates Ltd.

#### LOCATION OF THE AMENDMENT

This amendment pertains to the lands as identified in Attachment 1. It includes the eastern portion of the Central Business District. Being lands designated as Downtown Milton UGC and identified as the Milton GO MTSA. Defined generally as lands within a 10 minutes walk, or 500 to 800m radius, measured from the Milton GO Station

#### EFFECT OF THE AMENDMENT

The effect of the amendment will be to update certain policies and schedules of the Official Plan to:

- 1. Identify the Milton GO protected MTSA as a Strategic Growth Area with detailed boundaries.
- Prescribe minimum development densities for the subject lands.
- 3. Modify certain matters relating to the consideration of building density and heights, including revised maximum building heights.
- 4. Update the land use provisions, including matters relating to land use compatibility and employment lands.
- 5. Modify the proposed open space, linkages and nodes within the MTSA.
- 6. Revise the urban design and built form criteria, consistent with the Town's urban design guidelines.
- 7. Update the policy direction for reduced parking standards and parking design.
- 8. Update key defined terms.

### Part II: THE AMENDMENT

The policies and schedules of the Town of Milton Official Plan are amended as referenced below.

### **Schedule Changes:**

- 1) Schedule B 'Urban Area Land Use Plan' is amended by adding a 'Milton GO MTSA/Downtown Milton UGC' boundary, as shown on Schedule 1 attached hereto.
- 2) Schedule C 'Central Business District Land Use Plan' is amended by:
  - a. adding a 'Milton GO MTSA/Downtown Milton UGC' boundary;
  - b. within the boundary added by 2) a. above, replacing the 'Downtown Supportive Area' with 'Urban Growth Centre Mixed Use Sub-Area';
  - c. outside the boundary added by 2) a. above, replacing the 'Urban Growth Centre Mixed Use Sub-Area' with 'Downtown Supportive Area';
  - d. removing 'Specific Policy Area 24', as shown on Schedule 2 attached hereto.
- 3) Schedule C.7.A.CBD 'Central Business District Height Limits' is amended by:
  - a. removing the Major Transit Station Area radius notation;
  - b. adding a 'Milton GO MTSA/Downtown Milton UGC' boundary;
  - c. within the boundary added by 3) b. above, deferring to new Schedule C.7.A.1.CBD.
- 4) New Schedule C.7.A.1.CBD 'Central Business District Milton GO MTSA/Downtown Milton UGC Height and Density Limits' is added as shown on Schedule 4 attached hereto.
- 5) Schedule C.7.B.CBD 'Central Business District Open Space Linkages and Nodes' is amended by:
  - a. adding a 'Milton GO MTSA/Downtown Milton UGC' boundary; and
  - b. within the boundary added by 4) a. above, revising the 'Gateway', 'Focal Point', 'Urban Square', 'Major Linkage' and 'Minor Linkage' locations, as shown on Schedule 5 attached hereto.
- 6) New Schedule C.7.C.CBD 'Minimum Block Level Densities' is added, as shown on Schedule 6 attached hereto.
- 7) New Schedule C.7.D.CBD 'Development Blocks' is added as shown on Schedule 7 attached hereto.
- 8) Schedule H 'Urban Area Structure Plan' is amended by replacing the 'Urban Growth Centre Boundary' with 'Urban Growth Centre/Major Transit Station Area Boundary', as shown on Schedule 8 attached hereto.
- 9) Schedule K 'Intensification Areas' is amended by:

- a. Re-titling and replacing 'Intensification Areas' as 'Strategic Growth Areas';
- b. replacing the 'Urban Growth Centre Boundary' with a new 'Urban Growth Centre/Major Transit Station Area Boundary'; and
- c. identifying the lands as 'Strategic Growth Area' within the new 'Urban Growth Centre/Major Transit Station Area Boundary', as shown on Schedule 9 attached hereto.
- 10) Schedule I1 is amended by removing Specific Policy Area 24, as shown on Schedule 10 attached hereto.

### **Text Changes:**

- 1) Section 1.3 is amended by deleting the final paragraph.
- 2) Section 2.0, Section 3.0, Section 5 and Schedule K all references to 'Intensification Area(s)' are replaced with reference to the new defined term 'Strategic Growth Area(s)'.
- 3) Section 2.0 and 3.0 all references to "public realm" are italicized as a new defined term.
- 4) Section 2.0, Section 3.0 and Section C all references to "transit supportive" are italicized as a new defined term.
- 5) Subsection 2.1.4.7 is amended by deleting "as identified on Schedule H", by adding "/Major Transit Station Area" after "Urban Growth Centre" and by adding: "Over the long-term, the Town shall plan to achieve the general target for an overall proportion of 80% residents and 20% jobs in the Urban Growth Centre/Major Transit Station Area."
- 6) Subsection 2.1.4.8 is amended as follows:
  - "The minimum block level densities required to achieve the gross development density target within the Urban Growth Centre/Major Transit Station Area are shown on Schedule C.7.C.CBD. Additional density beyond the minimum requirement is encouraged subject to the maximum building heights and densities shown on Schedule C.7.A.1.CBD."
- 7) Subsection 2.1.6.5 j) is amended by adding ", Community Planning Permit System, and Inclusionary Zoning in the Protected *Major Transit Station Area*" after "Community Improvement Plans".
- 8) Subsection 2.6.3.1 d) is replaced by the following: 'require the prioritization of projects with a transit component, in order for the proportion of trips taken by transit to reach a target of 20% of all trips by 2031'
- 9) Subsection 2.7.3.13 d) is amended by deleting the words "redevelopment, which includes" and removing the phrase "except in Employment Areas, the replacement of non-residential uses with compatible residential or mixed use developments with a residential component and which may also include

conversion of non-residential buildings (e.g., schools, commercial facilities) to residential use."

10) Subsection 2.7.3.13 e) [new] is added as follows:

"outside *Employment Areas*, the redevelopment of employment lands with compatible residential or mixed use developments with a residential component, which may also include conversion of non-residential buildings (e.g., schools, commercial facilities) to residential use, provided that:

- i) a similar amount of commercial and/or employment floor area is provided in the new *development* that was previously on the site; or,
- through a site specific Zoning By-Law amendment, a technical study is completed demonstrating to the satisfaction of the *Town* that space to accommodate a similar number of jobs as existing shall be made available prior to the commencement of, or concurrent with, the proposed development."
- 11) Subsection 2.8.3.1 is amended by italicizing the new defined term 'transit-supportive'.
- 12) Subsection 2.8.3.18 [1] [new] is added as follows:

"Tall building tower design and siting should maximize sunlight penetration and views between buildings, including views of the sky, and minimize shadows cast on private rear yards, the public realm, school yards and parks. Tower separation and orientation, as well as floorplate size control, should have regard to the Town's Tall Building Design Guidelines."

13) Subsection 3.5.1.1 is amended as follows:

"The Central Business District (CBD) as identified on Schedule B, is the focal point of the municipality. It is composed of the historic downtown area and the Downtown Milton Urban Growth Centre (UGC)/Milton GO Major Transit Station Area (MTSA). The UGC/MTSA, as identified on Schedule C, will serve as the focal area for investment in institutional and region-wide public services as well as residential, commercial, recreational, cultural and entertainment uses.

The UGC/MTSA is the primary focus for intensification and therefore is subject to the policies for *Strategic Growth Areas* as set out in Section 2.1.6 of this Plan, as appropriate."

- 14) Subsection 3.5.1.2 c) is amended by adding "/MTSA" after "UGC".
- 15) Subsection 3.5.1.2 is amended by adding 3.5.1.2 d) [new] as follows:

"Achieve the general target for an overall proportion of 80% residents and 20% jobs in the UGC/MTSA, over the long term."

16) Subsection 3.5.3.3 [new] is added as follows:

"As the *UGC/MTSA* develops, on-going monitoring of growth will assist in the assessment of future *community facility* and *infrastructure* needs. The *Town* shall work in collaboration with the *Region*, School Boards and other *public* 

- agencies to enable the timely delivery of community facilities and infrastructure as needs are identified".
- 17) Subsection 3.5.3.7 is amended by italicizing the new defined terms 'transit-supportive' and 'public realm' and replacing the term 'active streetscapes' with the new defined term 'active frontages' in italics.
- 18) Subsection 3.5.3.15 is amended by replacing "Building heights" with "The maximum permitted *building heights* and densities" and by adding "and Schedule C.7.A.1.CBD" at the end of the subsection.
- 19) Subsection 3.5.3.20 'Active Frontages' is amended by replacing 'along the south side of Main Street (between Brown Street and Sixteen Mile Creek) and the north side of Main Street (between James Street and Martin Street)' with 'in the Downtown Supportive Area and in the UGC/MTSA' and by replacing 'street edge' with 'minimum setback'.
- 20) Subsection 3.5.3.22 is amended by replacing 'CBD and' with 'UGC/MTSA. It'.
- 21) Subsection 3.5.3.24 a) is amended as follows:
  - "Opportunities for lot consolidation and co-ordinated redevelopment of adjacent lots shall be encouraged to facilitate efficiencies including shared access, parking, amenity space and the *Linkages* shown on Schedule C.7.B.CBD;"
- 22) Subsection 3.5.3.24 b) is amended as follows:
  - "Pedestrian oriented activities, particularly retail commercial uses and restaurants at grade with upper floor residential and *office uses*, shall be encouraged, especially in the *Active Frontage* areas in accordance with 3.5.3.20 and at the *Gateways* and *Focal Points* shown on Schedule C.7.B.CBD;"
- 23) Subsection 3.5.3.24 e) is amended by adding the following:
  - "Where applicable, development proposals shall be subject to Section 2.10, Subsections 3.2.1.8 to 3.2.1.12 inclusive, and subsection 5.6.3 of the Official Plan."
- 24) Subsection 3.5.3.24 f) is amended as follows:
  - "Generally, buildings shall be oriented towards the sidewalk and positioned to create a sense of enclosure along the street. All new buildings surrounding the Milton GO Station, and along internal local streets within the *Active Frontage Areas*, shall be located close to or at the street line to encourage retail activity. Along the south side of Main Street East, buildings will be setback sufficiently to maintain an enhanced public view corridor of the Escarpment and to accommodate a double row of street trees, landscape elements and furnishing/marketing zones. Along Ontario Street and Thompson Road landscape setbacks will be required for additional tree planting and greening to the frontages of new developments. Generally, setbacks should be unencumbered with no below grade structures so that trees and other planting can grow to a mature size."

25) Subsection 3.5.3.24 g) is amended as follows:

"The tallest buildings shall be in *gateway* locations as shown on Schedule C.7.B.CBD, with the greatest *building height* peak at the Milton GO Station. The *tower* portion of *tall buildings* on the south side of Main Street shall be stepped back substantially from the front face of the *podium*. This tower *step back* will be required to maintain a predominantly *mid-rise* character and perception, maintain an enhanced public view corridor along Main Street and help to reduce summer time wind and shadow impacts on the pedestrian environment. The maximum prescribed *building heights* and densities may be exceeded within the *Major Transit Station Area* when the *development* or redevelopment is proposed by a non-profit housing provider or is proposed by a partnership in which:

- a non-profit housing provider has an interest that is greater than 51 per cent, and
- ii) a minimum of 51 per cent of the units are intended as *affordable* or *assisted* housing."
- 26) Subsection 3.5.3.24 h) is amended by replacing "designed" with "transit supportive" and by replacing "walking and cycling" with "active transportation".
- 27) Subsection 3.5.3.24 i) [new] is added as follows:

"The installation of on-street and off-street electric vehicle charging stations shall be encouraged."

28) Subsection 3.5.3.24 j) [new] is added as follows:

"Planning proposals need to demonstrate how land use compatibility has been assessed and addressed in accordance with any applicable guidelines, with the use of mitigation as needed, including the following:

- i) Ensuring that compatibility is clearly factored into OP and zoning designations and policies.
- ii) Resolving potential compatibility issues through an area-based approach to planning, such as secondary plans, instead of individual planning applications.
- iii) The zoning is use-specific i.e. only the existing or proposed industrial or sensitive land use is permitted.
- iv) Using holding by-laws and interim control by-laws. These can hold development until *compatibility studies* are completed and/or mitigation (as needed) is undertaken.
- v) Staging redevelopment to coincide with the phasing out of major industrial facilities.
- vi) Planning for transitional land uses. Lighter industrial uses would ideally be in proximity to heavy industrial uses, instead of *sensitive land uses*.

- vii) Putting in place long-term monitoring and maintenance requirements for mitigation measures.
- viii) Use of municipal by-laws (e.g. noise by-laws) as an effective means of addressing unplanned nuisance impacts."
- 29) Subsection 3.5.3.24 k) [new] is added as follows:

"New development within 75m of the railways right of way should have regard to the Federation of Canadian Municipalities and the Railway Association of Canada's Guideline for New Development in Proximity to Railway Operations."

- 30) Subsection 3.5.3.26 is amended as follows:
  - "A network of Major and Minor Linkages as described in 3.5.3.38 to 3.5.3.39 and shown on Schedule C.7.B.CBD shall be created. This network will provide *active transportation* connections from the Milton GO Station to the wider community and to improve linkages through the MTSA."
- 31) Subsection 3.5.3.27 is amended by adding "/Major Transit Station Area" after "Urban Growth Centre" and adding ", subject to "2.2.3.13 e)" after "shall be promoted".
- 32) Subsection 3.5.3.28 is amended by replacing: "A new urban square, located along the Main Street frontage, shall be a prominent" with: "The GO Station *Gateway* should include new urban plazas with active grade related buildings at both entrances as a".
- 33) Subsection 3.5.3.29 is amended by adding at the end of the subsection:
  - "Schedule C.7.D.CBD identifies four 'Development Blocks'. These lands represent opportunities for major development and intensification through comprehensively planned and phased redevelopment. The prescribed maximum building heights and development densities may be varied through a Comprehensive Development Plan for the entire 'Development Block'. The Comprehensive Development Plan for a 'Development Block' will be prepared by the landowner(s) in cooperation with the Town and other relevant stakeholders. The Comprehensive Development Plan will be generally consistent with the policies in this Plan. It will be required to demonstrate:
  - a) how the ultimate build-out of the 'Development Block' will achieve the required minimum block-level density measured across the site as a whole;
  - b) how the Development Plan responds to the guiding principles and recommendations of the Milton Mobility Hub Study, including the Mobility Hub Urban Design Guidelines; and
  - c) how the development will address any community facility and infrastructure needs identified by the Town in accordance with sub-section 3.5.3.3.
  - Upon completion, the Comprehensive Development Plan for a 'Development Block' shall be submitted to Council for endorsement and may be implemented through a Planning Act process without amendment to this Plan."
- 34) Subsection 3.5.3.30 is amended by replacing "would have the effect of reducing the" with "may prejudice or inhibit the achievement of the gross" and by

inserting "target set out in Section 2.1.4.7 and 3.5.1.2 c) of this Plan" after "development density" and by replacing "height" with "block level densities required by 2.1.4.8" and by changing "C.7.A.CBD" to "C.7.C.CBD".

35) Subsection 3.5.3.31 is amended as follows:

"Lands within the Urban Growth Centre Mixed Use Sub-Area land use designation shall be pre-zoned to facilitate the redevelopment of these lands to meet the *intensification* and mixed-use objectives of this Plan, including the minimum gross *development density* target set out in Section 2.1.4.7 and 3.5.1.2 c) of this Plan, together with the minimum block level densities required by 2.1.4.8. A holding provision (H) may be implemented through the Zoning By-law amendment in order to place a hold on the proposed development until:

- a) compatibility studies and mitigation (as may be needed) are completed to assess and address, for example, air quality, traffic, noise and vibration;
- b) municipal services are adequate and available;
- c) a Comprehensive Development Plan is completed, where required in accordance with 3.5.3.29, including an Urban Design Brief; and,
- d) the *Town* is satisfied that the development:
  - i) is consistent with and conforms to all other relevant policies of the Province, the *Region* and the *Town*;
  - ii) is sensitive to the *character* of adjacent residential neighbourhoods with respect to sun shadowing, building height, massing and setbacks and provides for suitable transition; and,
  - iii) is appropriately integrated with surrounding land uses."
- 36) Subsection 3.5.3.36 is amended by replacing "intersections" with "locations", replacing "Town" with "MTSA" and by adding: "Public art is encouraged within each of the three Gateways." after: "of this Plan".
- 37) Subsection 3.5.3.39 is amended by replacing ""off street" trails facilitating both bicycle and pedestrian traffic, and typically will be wider in dimension than minor linkages" with "active transportation connections between popular destinations, the GO Station and the wider community" and by replacing "occur within existing streets or constrained areas and are identified by street signage and pavement markings" with "provide internal connections, facilitating walking and cycling within the area". Further, the final sentence is amended by replacing "CBD" with "Town's" and by adding "and Standards" after "Urban Design Guidelines".
- 38) Subsection 3.5.3.40 is deleted and replaced as follows:

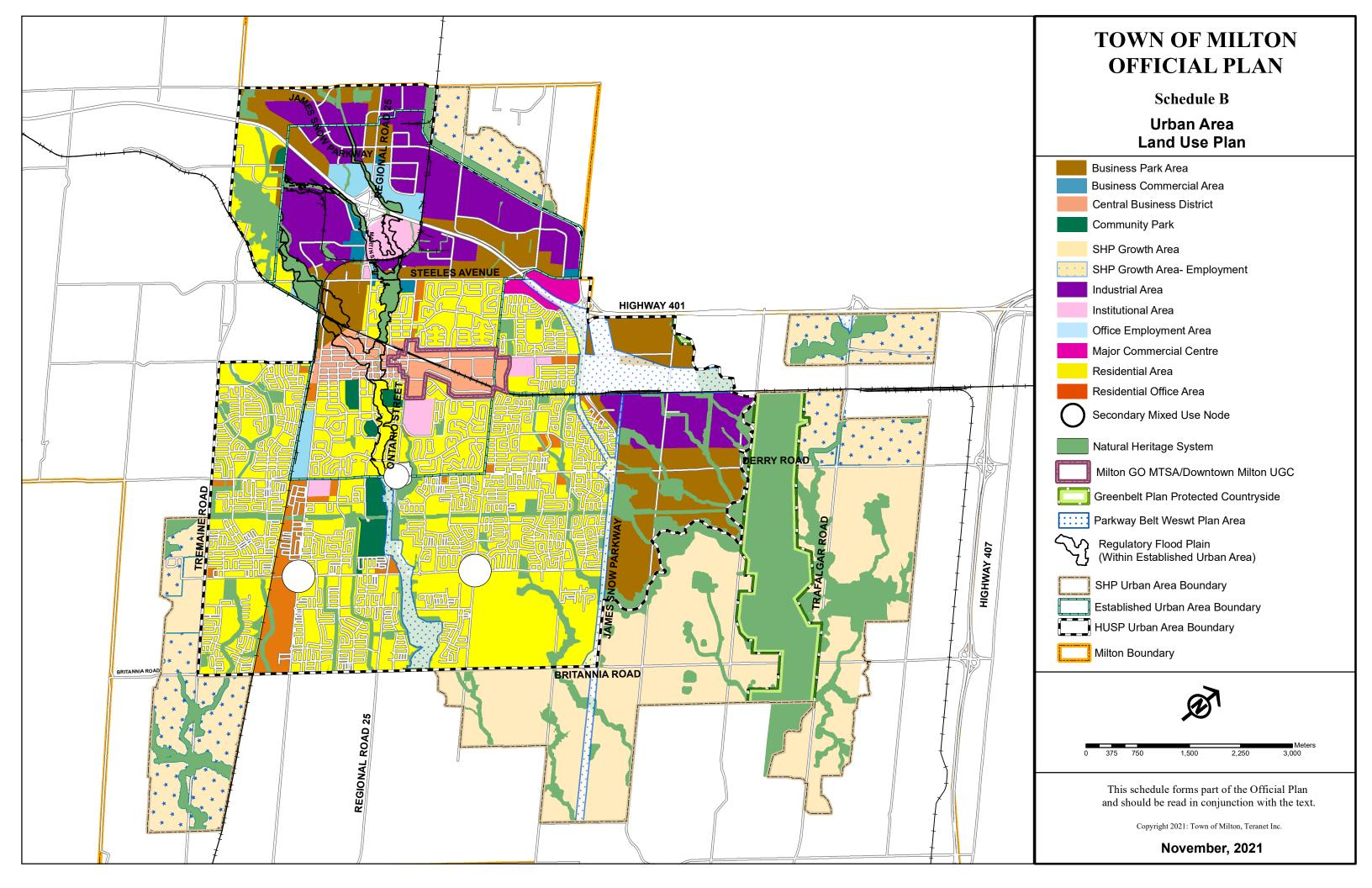
"Main Street East connects the community and cultural arts district in the east to the historic downtown in the west. It is envisioned as a landmark street and a central focus for the *MTSA*. The design of Main Street East should include active pedestrian boulevards, wide sidewalks, consistent paving treatment,

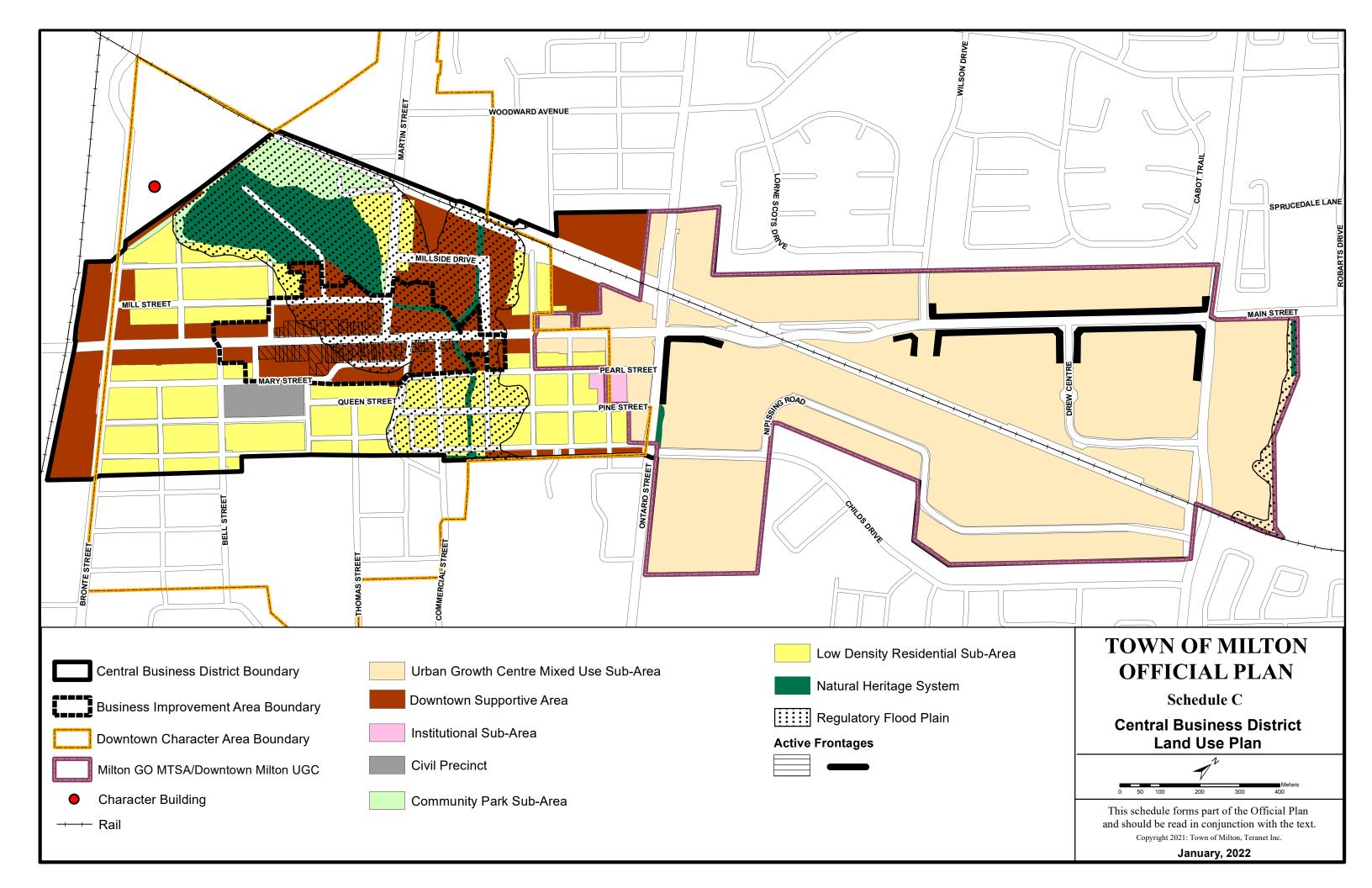
street tree planting and *active frontages*. Buildings along Main Street East should include a generous setback along the south side for an additional row of trees and plantings within the private setback.

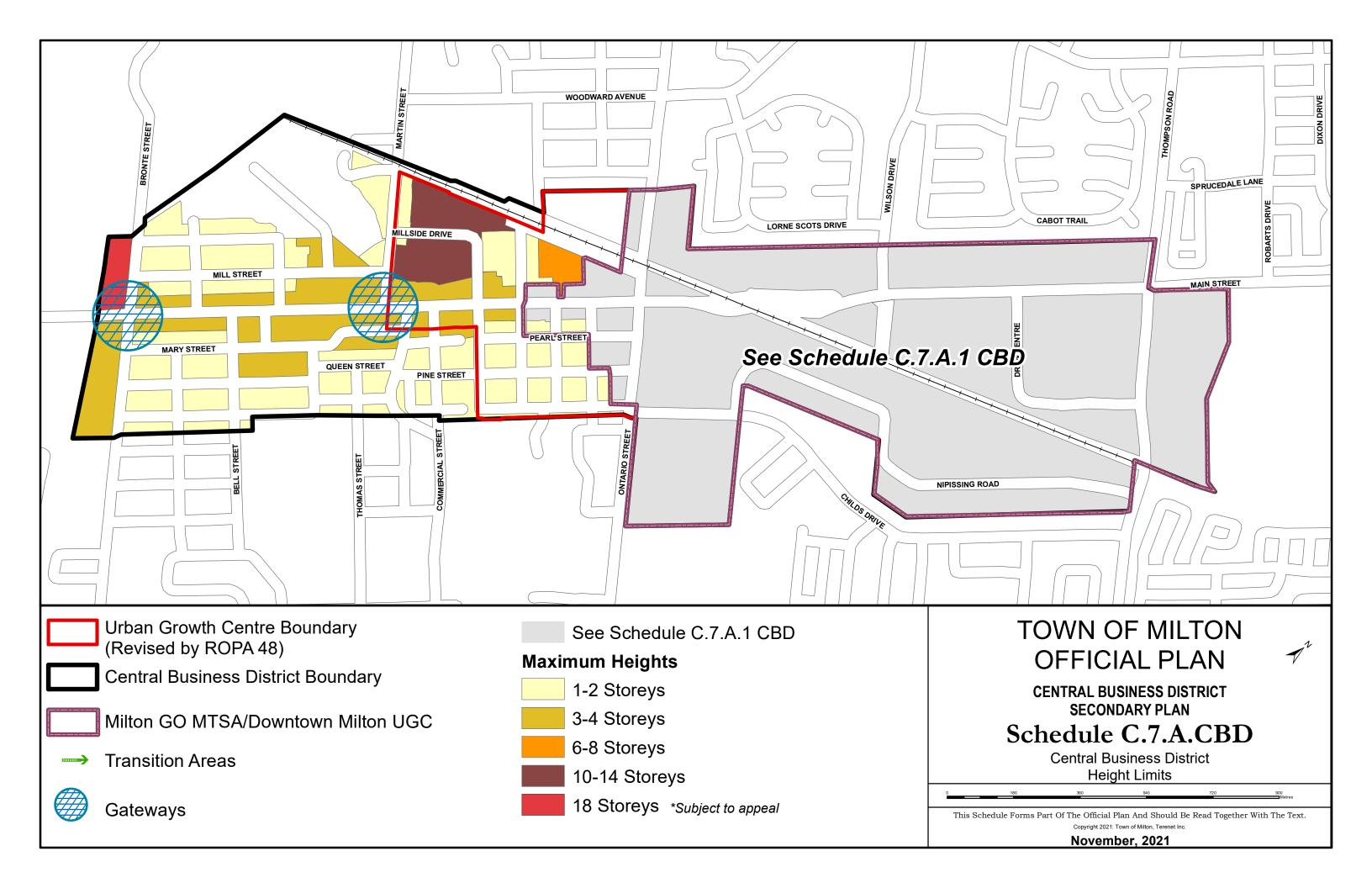
- 39) Subsection 3.5.3.41 is deleted and replaced as follows:
  - "Unless otherwise directed by the property owner of the railway right-of-way, buildings shall be setback a minimum of 30 metres from the property line of the railway right-of-way. Notwithstanding the required setback, *infrastructure*, parking areas, transit facilities including ancillary uses and amenities related thereto, and parks and open spaces, may be permitted within the setback."
- 40) Subsection 3.5.3.44 is amended by replacing "CBD" with "*Town's*" and adding "and standards" after "Guidelines".
- 41) Subsection 3.5.3.46 is amended by adding: "In addition, all *development* within the *Major Transit Station Area* shall have regard to the Milton Mobility Hub Urban Design Guidelines."
- 42) Subsection 3.5.3.48 is amended by replacing "work to provide such facilities through the following" with "and shall apply a strategic and holistic approach to parking provision as follows".
- 43) Subsection 3.5.3.48 d) is amended as follows:
  - "parking standards will be sufficient to provide an appropriate supply of parking that meets the needs of users while incentivizing the use of active transportation and transit".
- 44) Subsection 3.5.3.48 e) is amended by replacing "on all new local streets developed within the CBD" with ", especially within *Active Frontage* Areas,".
- 45) Subsection 3.5.3.48 f) is amended by replacing "CBD" with "Town's".
- 46) Subsection 3.5.3.48 g) [new] is added as follows:
  - "travel demand management, reduced parking and opportunities for shared parking shall be encouraged in accordance with 2.6.3.14;".
- 47) Subsection 3.5.3.48 h) [new] is added as follows:
  - "the provision of surface parking lots should be minimized and configured to transition to other uses over time;"
- 48) Subsection 3.5.3.48 i) [new] is added as follows:
  - "where appropriate, existing surface parking lots should be replaced with compact, mixed-use and *transit supportive* developments."
- 49) Subsection 4.11.3.24 Specific Policy Area No. 24 is deleted.
- 50) Subsection 5.10.6 [new] a definition for "Active Frontages" is added as follows:
  - "ACTIVE FRONTAGES means an area that should contribute to the interest, life and vibrancy of the *public realm*. This is achieved by providing a pedestrian oriented façade and uses at street level."

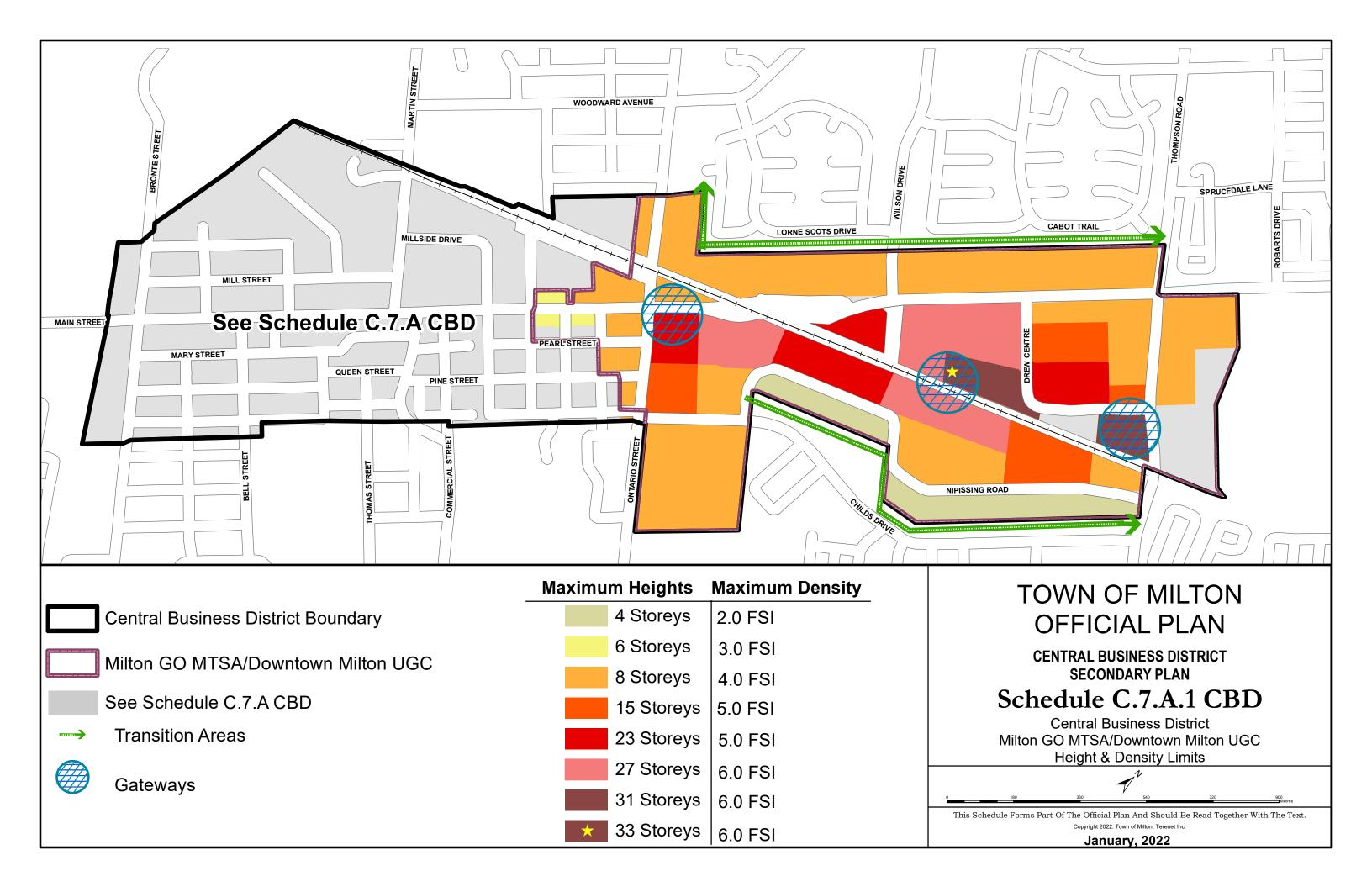
- 51) Subsection 5.10.6 [new] a definition for "Block-Level Densities" is added as follows:
  - "BLOCK-LEVEL DENSITIES means the densities, represented by *floor space index (FSI)*, which are typically achieved by various forms of building type on a block. The *block-level densities* are an average of the *FSI* values achieved on individual *lots* or land parcels within each block. Individual *lots* or land parcels may have higher or lower *FSI*'s depending on their unique conditions and development potential."
- 52) Subsection 5.10.6 [new] a definition for "Building Height" is added as follows:
  - "BUILDING HEIGHT means the vertical distance measured from the established grade of a building or structure to: a) in the case of a flat roof, the highest point of the roof surface or parapet, whichever is greater; b) in the case of a mansard roof, the deckline of the roof; c) in the case of a gable, hip or gambrel roof, the mean height between the eaves and ridge. Excluding any rooftop ornamentation, masts, flues, tanks, mechanical rooms, plant or equipment."
- 53) Subsection 5.10.6 [new] a definition for "Compatibility Study(ies)" is added as follows:
  - "COMPATIBILITY STUDY(IES) means a study that assesses potential adverse effects and recommends separation distances and mitigation measures, if needed, to limit impacts to surrounding land uses."
- 54) Subsection 5.10.6 the definition for "Floor Space Index (FSI)" is amended by italicizing "gross floor area" as a new defined term and by changing "a building or structure" to "all above grade buildings and structures, including parking structures," and by adding: "Community facilities and infrastructure are excluded from the calculation of FSI."
- 55) Subsection 5.10.6 [new] a definition for "Gross Floor Area" is added as follows:
  - "GROSS FLOOR AREA means the total area of all floors measured between the exterior face of the exterior walls of the building or structure at the level of each floor, exclusive of any basements used for storage purposes and/or for the parking of a motor vehicle."
- 56) Subsection 5.10.6 the definition for "Intensification Areas" is removed.
- 57) Subsection 5.10.6 the definition for "Major Transit Station Area" is amended by inserting "to 800m" after "500m".
- 58) 5.10.6 [new] a definition for "Podium" is added as follows:
  - "**PODIUM** means the base of a building that is distinguished from the uppermost floors of a mid-rise building or the *tower* portion of a *tall building* by being set forward or articulated architecturally."
- 59) 5.10.6 [new] a definition for "Public Realm" is added as follows:

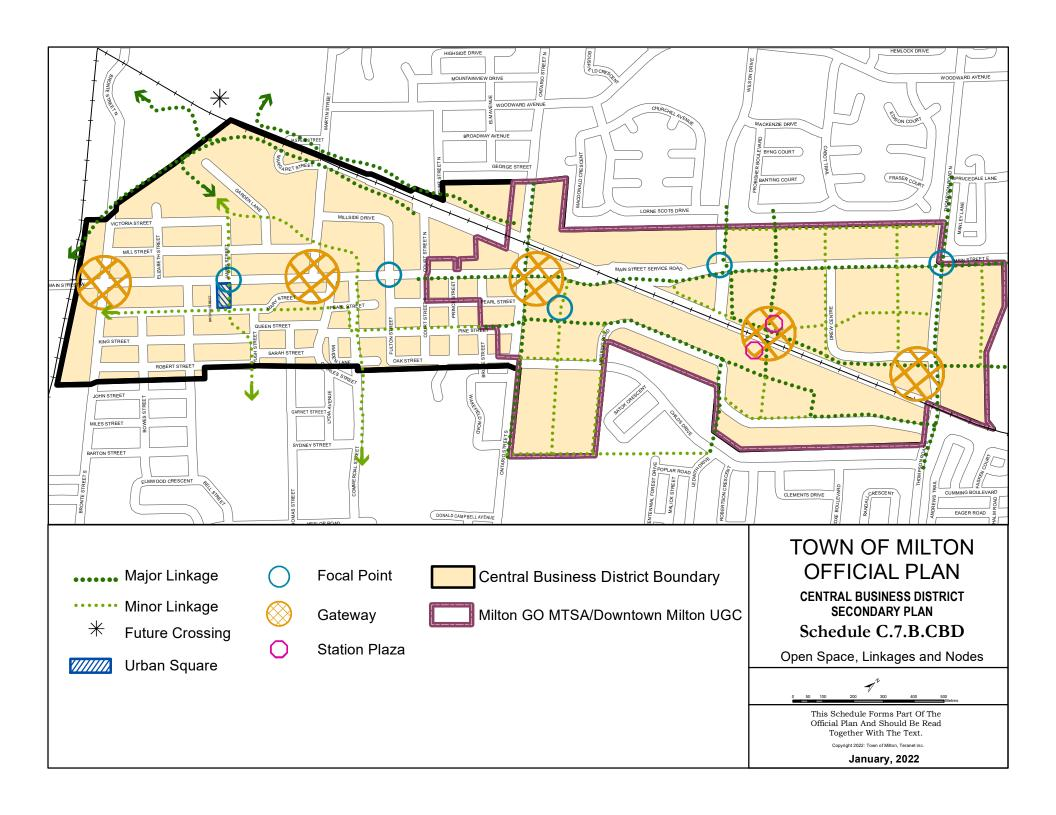
- "PUBLIC REALM means all spaces to which the public has unrestricted access, such as streets, parks, and sidewalks. Privately owned public spaces, mid-block connections, front yards and patios are examples of complementary spaces, which also contribute to the enjoyment of the *public realm*."
- 60) 5.10.6 [new] a definition for "Step Back" is added as follows:
  - "STEP BACK means the horizontal distance from the front face of the *podium* to the uppermost floors of a mid-rise building or the *tower* portion of a *tall building*, projecting balconies excepted. The *step back* is in addition to a required setback."
- 61) 5.10.6 [new] a definition for "Strategic Growth Areas" is added as follows:
  - "STRATEGIC GROWTH AREAS means lands identified within the *Urban Area* that are to be the focus for accommodating population and employment *intensification* and higher-density
  - mixed uses in a more compact built form. Strategic Growth Areas include Urban Growth Centres, Major Transit Station Areas, Intensification Corridors and Secondary Mixed Use Nodes."
- 62) 5.10.6 [new] a definition for "Tall Building" is added as follows:
  - "TALL BUILDING means generally a high rise building having a height greater than 8 storeys, or which appears tall in relation to its surrounding context and will be a prominent feature on the skyline."
- 63) 5.10.6 [new] a definition for "Tower" is added as follows:
  - "**TOWER** means the portion of a *tall building* above the *podium* including the tower top or crown."
- 64) 5.10.6 [new] a definition for "Transit Supportive" is added as follows:
  - "TRANSIT-SUPPORTIVE: means development that makes transit viable and improves the quality of the experience of using transit. It often refers to compact, mixed-use development that has a high level of employment and residential densities. *Transit-supportive* development will be consistent with Ontario's Transit Supportive Guidelines."

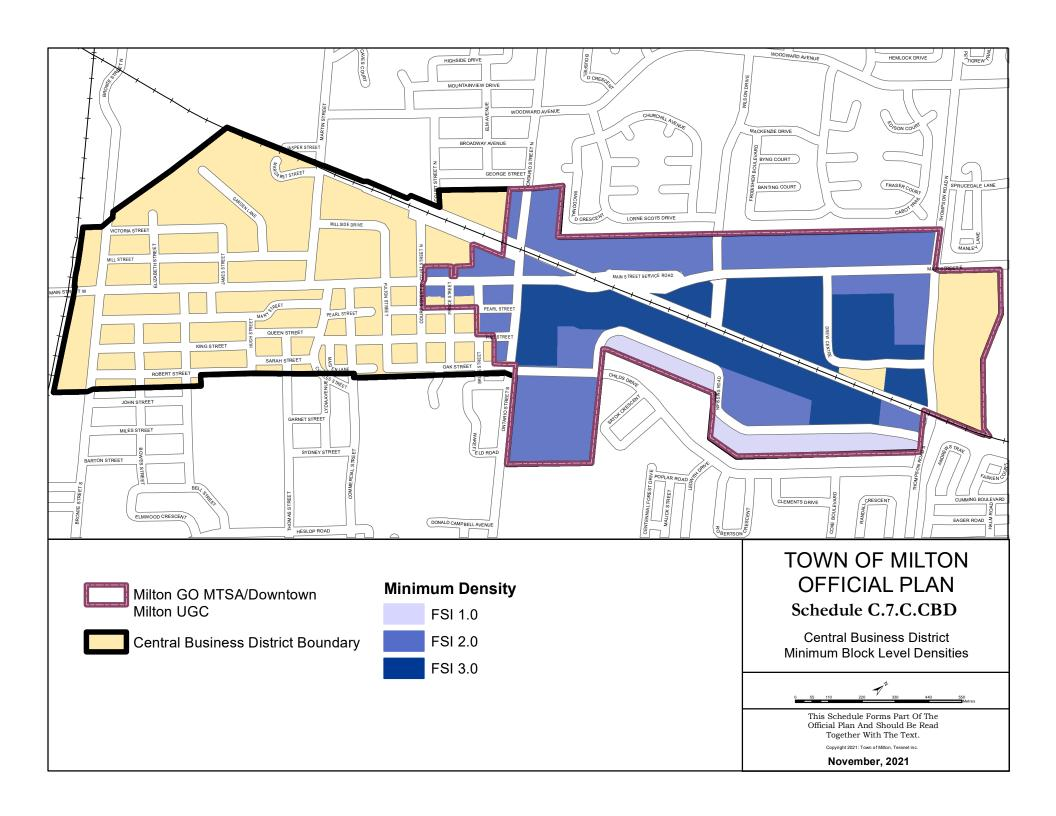


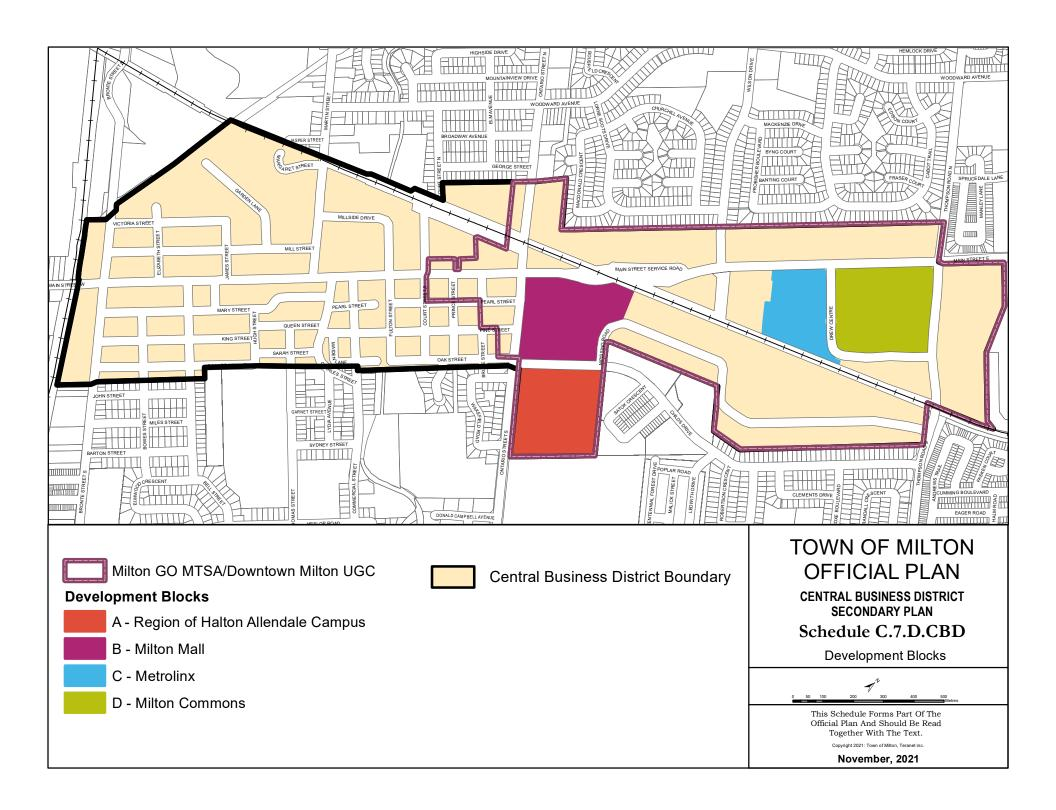


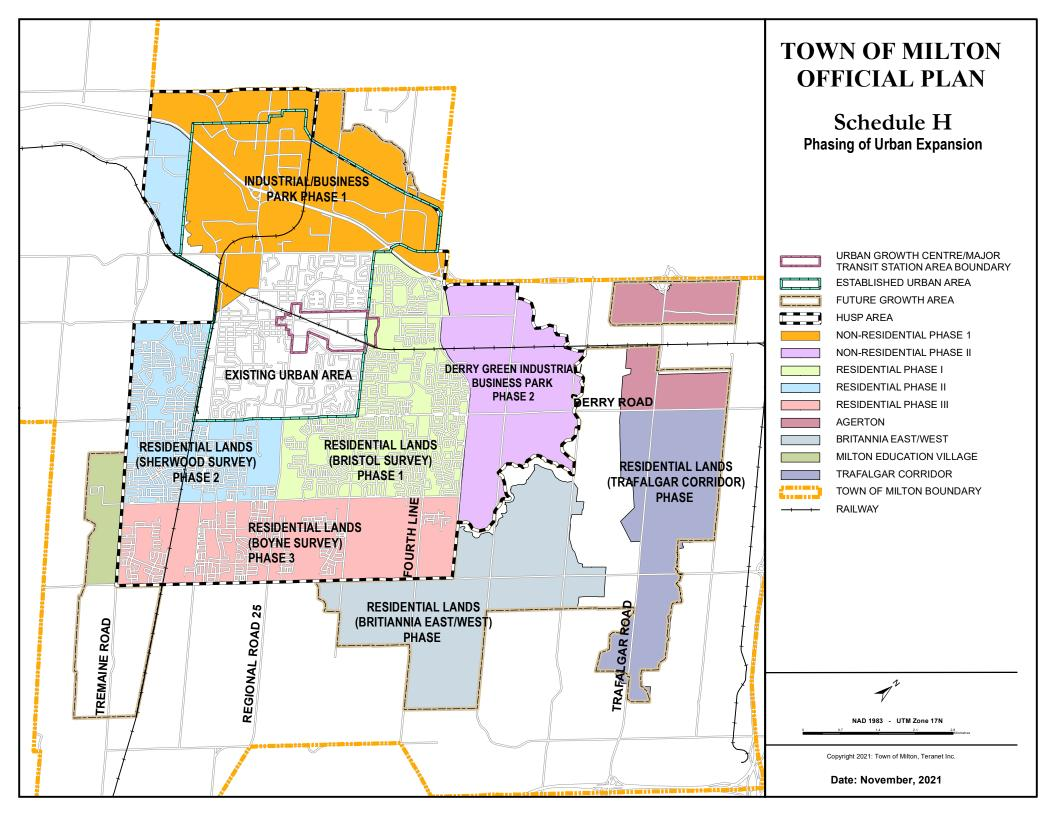


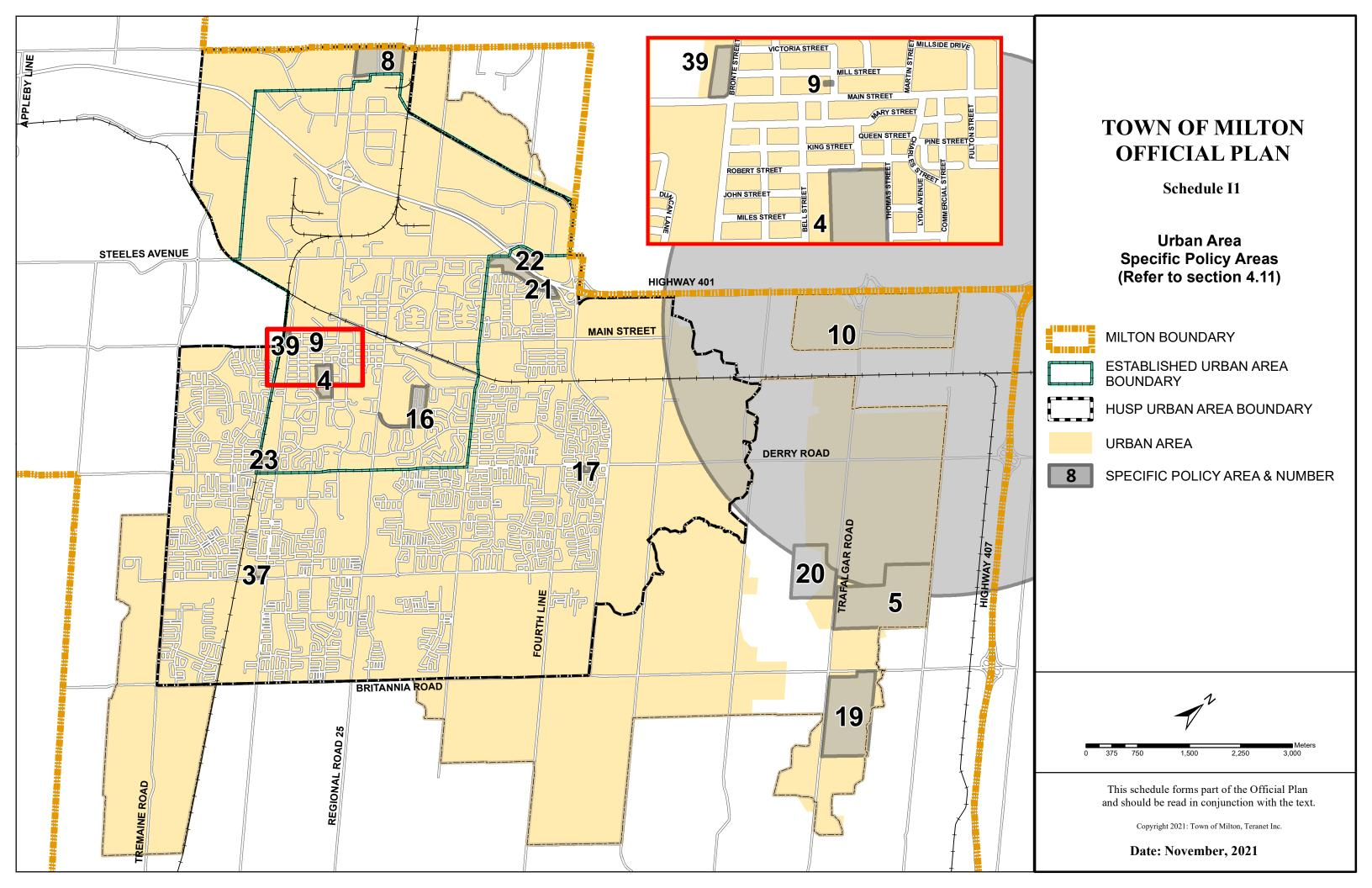


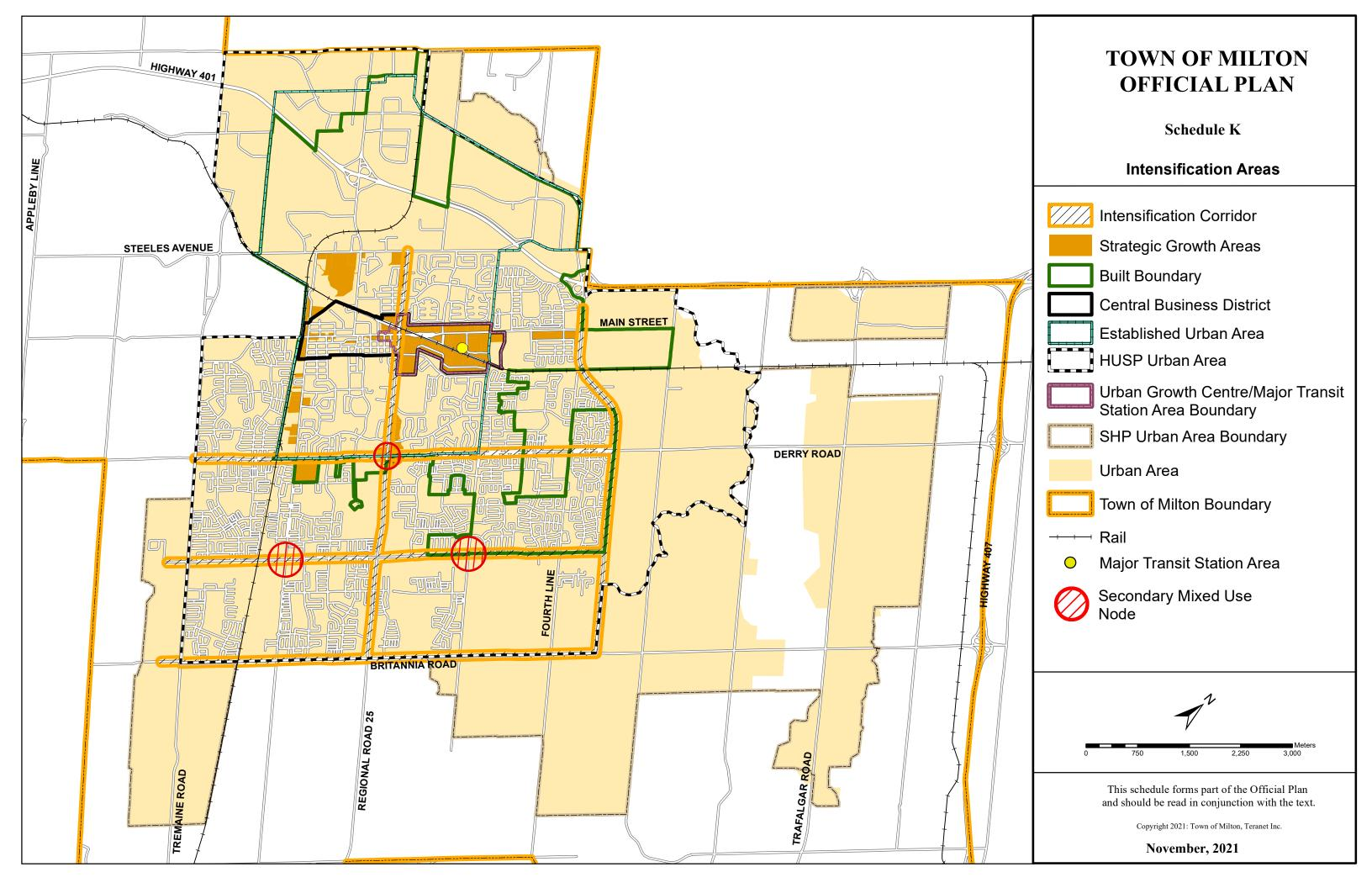












# Track Changes to the Town's Official Plan

The table below identifies changes to the text of the Town's Official Plan and reasons for the proposed change. The proposed changes are shown as additions and deletions. Where the changes are modified in response to comments received they are shown as red underlined text.

Ref. #	Section	Proposed Change	Reason for Change
1	1.3	[]Notwithstanding the foregoing,	Specific Policy Area No.24 is
		the policies of this Plan, as	redundant.
		amended by Official Plan	
		Amendment 31, shall apply to that	
		area of Bristol Survey identified as	
		Specific Policy Area No. 24 and	
		designated Urban Growth Centre	
		Mixed Use Sub-Area.	
2	2.1.4.7	Within the Urban Growth Centre	To remove an erroneous
		as identified on Schedule H/Major	reference to Schedule H and add
		Transit Station Area, a minimum	reference to the Major Transit
		development density of 200	Station Area and the general
		persons and jobs combined per	target for an overall proportion of
		gross hectare is to be achieved by	residents to jobs, in conformity
		2031 or earlier subject to the	with the Regional Official Plan
		availability of appropriate	(ROPA 48).
		infrastructure. Over the long-term,	
		the Town shall plan to achieve the	
		general target for an overall	
		proportion of 80% residents and	
		20% jobs in the Urban Growth	
		Centre/Major Transit Station Area.	
3	2.1.4.8	The minimum block-level densities	To prescribe minimum
		required to achieve the gross	development densities for lands
		development density target	within the UGC/MTSA in
		₩within the Urban Growth	conformity with the Regional
		Centre/Major Transit Station Area	Official Plan policy 79.3(7)b)
		are shown on Schedule C.7.C.CBD.	(ROPA 48), subject to maximum
		aAdditional height and density	building heights and densities
		beyond the <del>target for the Urban</del>	identified in accordance with the
		Growth Centre minimum	Planning Act.
		requirement is encouraged subject	
		to the maximum building heights	
		and densities shown on Schedule	
		C.7.A.CBD.	
4	2.1.6.2	Intensification Strategic Growth	To align the defined term with the
		Areas are located within the Urban	Regional Official Plan (ROPA 48).
		Area and consist of the Urban	
		Growth Centre, Major Transit	
		Station Areas, Intensification	
		Corridors and Secondary Mixed	

		Use Nodes along with specific	
		sites. []	
5	2.1.6.3	Intensification and the development of Intensification Strategic Growth Areas shall be promoted to achieve the following objectives: []	To align the defined term with the Regional Official Plan (ROPA 48).
6	2.1.6.4	In addition to the specific Intensification Strategic Growth Areas identified in Section 2.1.6.2, intensification may also occur within Major Nodes and Minor-Sub Nodes. Major Nodes are integrated concentrations of mixed uses and higher residential densities located at key intersections within Intensification Corridors. []	To align the defined term with the Regional Official Plan (ROPA 48).
7	2.1.6.5 d)	Direct development with higher densities, including mixed uses and transit supportive land uses to Intensification Strategic Growth Areas;	To align the defined term with the Regional Official Plan (ROPA 48).
8	2.1.6.5 e)	Encourage alternative design standards for Arterial Roads through Intensification Strategic Growth Areas to promote active transportation, pedestrianoriented development and transit-friendly facilities while maintaining the mobility function of the Major Arterial Road;	To align the defined term with the Regional Official Plan (ROPA 48).
9	2.1.6.5 f)	Ensure the proper integration of Intensification Strategic Growth Areas with surrounding neighbourhoods through pedestrian walkways, cycling paths and transit routes, and the protection of the physical character of these neighbourhoods through urban design;	To align the defined term with the Regional Official Plan (ROPA 48).
10	2.1.6.5 h)	Prohibit site-specific Official Plan or Zoning By-law amendments to reduce development density within an Intensification Strategic Growth Area except through a municipal	To align the defined term with the Regional Official Plan (ROPA 48).

			T
		comprehensive review or a review of the Area-Specific Plan for the Intensification Strategic Growth Area;	
11	2.1.6.5 j)	Consider intensification and development of Intensification Strategic Growth Areas as the highest priority of urban development within the Town and consider programs and incentives, including Community Improvement Plans, Community Planning Permit System, and Inclusionary Zoning in the Protected Major Transit Station Area under the Planning Act, to promote and support intensification;	To align the defined term with the Regional Official Plan (ROPA 48) and add a reference to Community Planning Permit System and Inclusionary Zoning in conformity with the Regional Official Plan (ROPA 48).
12	2.1.6.5 k)	Pre-zone intensification a Strategic Growth Areas or sites that are suitable for intensification, where locations were established through a secondary planning exercise or other public process;	To align the defined term with the Regional Official Plan (ROPA 48).
13	2.1.6.5 l)	Adopt parking standards for Intensification Strategic Growth Areas that promote the use of active transportation and public transit;	To align the defined term with the Regional Official Plan (ROPA 48).
14	2.1.6.5 m)	Consider incentives to promote the development of Intensification Strategic Growth Areas;	To align the defined term with the Regional Official Plan (ROPA 48).
15	2.1.6.5 n)	Direct Regional, local and other public agency services and facilities, appropriate in an urban setting, to Intensification Strategic Growth Areas;	To align the defined term with the Regional Official Plan (ROPA 48).
16	2.1.6.5 p)	Monitor, in conjunction with the Region, the performance of the Intensification Strategic Growth Areas in achieving the goals and objectives and implementing the policies and targets of this Plan;	To align the defined term with the Regional Official Plan (ROPA 48).
17	2.1.6.5 q)	The introduction of a new Intensification Strategic Growth Area or the redevelopment of an existing Intensification Strategic	To align the defined term with the Regional Official Plan (ROPA 48).

	T .		
		Growth Area shall require the preparation of detailed official plan policies or an Area-Specific Plan in accordance with Section 2.11 (Community Improvement) or Section 5.4 (Secondary Planning Process) of this Plan, and incorporating the following: i) a transportation network designed to integrate active transportation, local transit services and inter-municipal/interregional higher order transit services; ii) urban design guidelines to promote active transportation and transit supportive land uses; iii) a demonstration of the regard for the Regional Healthy Community Guidelines; and, iv) a network of active transportation facilities that serves a transportation function and provides convenient access to Intensification Strategic Growth Areas and transit routes.	
18	2.1.6.5 u)	Encourage the early introduction of transit service in Intensification Strategic Growth Areas and support Intensification Strategic Growth Areas by extending transit services to Intensification Strategic Growth Areas and areas where transit supportive densities will be achieved.	To align the defined term with the Regional Official Plan (ROPA 48).
19	2.6.3.1 d)	include the provision of a public transit system which targets a high level of public transit usage in the Urban Area of approximately 20 percent of all trips by 2016 require the prioritization of projects with a transit component, in order for the proportion of trips taken by transit to reach a target of 20% of all trips by 2031;	To update and align the policy with the Halton Region Transportation Master Plan (TMP) and the Town of Milton TMP.
20	2.6.3.1 g)	include the early introduction of public transit service to new development and redevelopment	To align the defined term with the Regional Official Plan (ROPA 48).

21	TABLE 2 - FUNCTION OF TRANSPORTATION	areas and in Intensification Strategic Growth Areas wherever economically feasible; Complements Intensification Strategic Growth Areas	To align the defined term with the Regional Official Plan (ROPA 48).
22	2.7.1 k)	<ul> <li>encouraging and promoting assisted and affordable housing in intensification a Strategic Growth Areas where public transit, retail, and other facilities are readily accessible.</li> </ul>	To align the defined term with the Regional Official Plan (ROPA 48).
23	2.7.3.13 d)	redevelopment, which includes the replacement of existing residential uses with compatible new residential developments at a higher density; or, except in Employment Areas, the replacement of non-residential uses with compatible residential or mixed use developments with a residential component and which may also include conversion of non-residential buildings (e.g., schools, commercial facilities) to residential use.	To move the policy for redevelopment of non-residential uses outside Employment Areas to a new policy 2.7.3.13 e) in conformity with Regional Official Plan policy 77(22) (ROPA 48).
24	2.7.3.13 e) [new]	outside Employment Areas, the redevelopment of employment lands with compatible residential or mixed use developments with a residential component, which may also include conversion of non-residential buildings (e.g., schools, commercial facilities) to residential use, provided that:  i) a similar amount of commercial and/or employment floor area is provided in the new development that was previously on the site; or,  ii) through a site specific Zoning By-Law amendment, a technical study is completed demonstrating to the satisfaction of the Town that	To add a new policy for the redevelopment of employment lands outside Employment Areas in conformity with Regional Official Plan policy 77(22) (ROPA 48).

			1
25	2024	space to accommodate a similar number of jobs as existing shall be made available prior to the commencement of, or concurrent with, the proposed development.	The town (two with a very particus) in
25	2.8.3.1	The Town shall encourage the preparation of urban design and site planning guidelines and transit-supportive design criteria []	The term 'transit-supportive' is italicized as a new defined term.
26	2.8.3.18 [1] [new]	Tall building tower design and siting should maximize sunlight penetration and views between buildings, including views of the sky, and minimize shadows cast on private rear yards, the public realm, school yards and parks. Tower separation and orientation, as well as floorplate size control, should have regard to the Town's Tall Building Design Guidelines.	To add a new policy for tall building tower design in keeping with the Milton Mobility Hub Urban Design Guidelines.
27	2.11.2.14	To identify <i>Intensification Strategic Growth Areas</i> as the highest priority of Urban development.	To align the defined term with the Regional Official Plan (ROPA 48).
28	2.11.3.6 m)	promote intensification and development of Intensification Strategic Growth Areas as the highest priority of urban development and implement programs and incentives to promote and support intensification.	To align the defined term with the Regional Official Plan (ROPA 48).
29	3.2.1.2	Intensification within the "Residential Area" designation is encouraged within the built-up area and is generally directed to the intensification a Strategic Growth Areas and to nodes and corridors as identified on Schedule "K" and in Section 2.1.6 of this Plan. []	To align the defined term with the Regional Official Plan (ROPA 48).
30	3.2.1.3	Residential intensification outside of Intensification Strategic Growth Areas will generally occur through infilling that is compatible with	To align the defined term with the Regional Official Plan (ROPA 48).

	1	T	<del> </del>
		and respectful of the existing	
		character of the residential	
24	2544	neighbourhood areas.	T :
31	3.5.1.1	The "Central Business District"	To recognize the MTSA as
		(CBD) as identified on Schedule	delineated through ROPA 48 and
		"B", composed of the historic	the realignment of the UGC to
		downtown area and the Urban	coincide with the MTSA boundary.
		Growth Centre (UGC), is the focal	
		point of the municipality. It is	
		composed of the historic	
		downtown area and the	
		Downtown Milton Urban Growth	
		Centre (UGC)/Milton GO Major	
		Transit Station Area (MTSA). The	
		UGC/MTSA, as identified on	
		Schedule "C", will serve as the	
		focal area for investment in	
		institutional and region-wide	
		public services as well as	
		residential, commercial,	
		recreational, cultural and	
		entertainment uses.	
		The UGC/MTSA is the primary	
		focus for intensification and	
		therefore is subject to the policies	
		for Intensification Strategic	
		Growth Areas as set out in Section	
		2.1.6 of this Plan, as appropriate.	
32	3.5.1.2 c)	Accommodate a significant share	To add reference to the MTSA
52	3.3.1.2 ()	_	
		of population and employment	designation in conformity with
		growth, and within the	the Regional Official Plan (ROPA
		UGC/MTSA, achieve a minimum	48).
		development density of 200	
		residents and jobs per gross	
		hectare by 2031 or earlier, subject	
		to the availability of appropriate	
		infrastructure.	
33	3.5.1.2 d) [new]	Achieve the general target for an	To add a reference to the target
		overall proportion of 80% residents	proportion of residents to jobs in
		and 20% jobs in the UGC/MTSA,	conformity with the Regional
		over the long term.	Official Plan.
34	3.5.1.3 [new]	Progress toward achieving the	To be in conformity with the
		general target proportion of	Regional Official Plan (ROPA 48).
		residents and jobs shall be	
		monitored at intervals not less	
		frequently than at the time of the	
		next comprehensive Official Plan	
		Review. If there are significant	
L	1		

		deficite ou devietieus francthese	
		deficits or deviations from these	
		targets, a strategy may be	
		developed to redress them in	
	0 = 0 0 f 1	conjunction with the <i>Region</i> .	
35	3.5.3.3 [new]	As the UGC/MTSA develops, on-	To address comments made by
		going monitoring of growth will	the Halton Catholic District School
		assist in the assessment of future	Board.
		community facility and	
		infrastructure needs. The Town	
		shall work in collaboration with	
		the Region, School Boards and	
		other public agencies to enable	
		the timely delivery of community	
		<u>facilities</u> and <u>infrastructure</u> as	
		needs are identified.	
36	3.5.3.7	<i>Transit-supportive</i> densities and	To reference the new defined
		pedestrian oriented, <del>streetscapes</del>	terms.
		active frontages and	
		improvements to the <i>public realm</i>	
		that revitalize and enhance the	
		character of the Central Business	
		District are required.	
37	3.5.3.15	Building heights The maximum	To reference the maximum
		permitted building heights and	building heights and densities
		densities shall be in accordance	identified on new Schedule
		with the ranges provided on	C.7.A.1.CBD.
		Schedule C.7.A.CBD and Schedule	
		<u>C.7.A.1.CBD</u> .	
38	3.5.3.20	ACTIVE FRONTAGES	To add a reference to the new
		Active Frontages have been	'Active Frontage' areas in the
		identified in Schedule C along the	UGC/MTSA; and to recognize that
		south side of Main Street	buildings along some Active
		(between Brown Street and	Frontages in the UGC/MTSA are
		Sixteen Mile Creek) and the north	to be located at a recommended
		side of Main Street (between	setback, which may not always be
		James Street and Martin Street) in	at the street edge; and to
		the Downtown Supportive Area	acknowledge that the building
		and in the UGC/MTSA to reinforce	height limit of four storeys only
		the character of these frontages as	applies to Active Frontages within
		lively, pedestrian oriented, and	the Downtown Supportive Area.
		interactive street fronts.	
		Generally, buildings along Active	
		Frontages will be located at the	
		street edge minimum setback to	
		help frame and animate the street.	
		Development at street level in the	
		Active Frontages shall be required	
		to:	
L	1	1	I .

		[a) to c)]	
		All buildings shall be designed to	
		reflect the Downtown Main Street	
		context and should have detailed	
		and well-articulated street level	
		façades with high quality	
		materials. Blank walls facing a	
		street, lane or public open space	
		shall be avoided. At 'gateway'	
		locations the street level façade	
		treatment should wrap around the	
		street corner. In the Downtown	
		Supportive Area, Buildings	
		greater than four-storeys in height	
		will not be permitted in Active	
		Frontages in order to protect the	
		pedestrian scale and character of	
		Downtown Main Street.	
39	3.5.3.22	The Urban Growth Centre Mixed	To identify the Urban Growth
		Use Sub-Area designation makes	Centre Mixed Use Sub-Area as the
		up the majority of the <del>CBD and</del>	major land use designation in the
		UGC/MTSA. It is to be planned as a	UGC/MTSA.
		concentrated, vibrant urban	
		centre that accommodates a	
		significant share of the <i>Town</i> 's	
		population and employment	
		growth supported by Regional	
		scale public services and major	
40	2.5.2.24 - \	transit infrastructure.	To along Coulomber and the country of the country o
40	3.5.3.24 a)	Land assembly to create larger	To clarify the general intent and
		viable holdings and facilitate	purpose of the policy in keeping
		comprehensive redevelopment	with the direction of the Milton
		Opportunities for lot consolidation	Mobility Hub Study.
		and co-ordinated redevelopment	
		of adjacent lots shall be	
		encouraged to facilitate efficiencies including shared	
		access, parking, amenity space and the <i>Open Space Linkages</i> shown	
		on Schedule C.7.B.CBD;	
41	3.5.3.24 b)	Pedestrian traffic generating	To clarify the general intent and
	3.3.3.24 0)	oriented activities, particularly	purpose of the policy in keeping
		retail commercial uses and	with the direction of the Milton
		restaurants, shall be located at	Mobility Hub Study and to add
		grade <del>level</del> , with upper floor	reference to the <i>Active Frontage</i>
		residential and office uses in upper	areas.
		storey locations, except within	41.043.
<u> </u>	1	state, locations, except within	

		purpose designed buildings shall	
		be encouraged, especially in the	
		Active Frontage areas in	
		accordance with 3.5.3.20 and at	
		the Gateways and Focal Points	
		shown on Schedule C.7.B.CBD;	
42	3.5.3.2.4 e)	Buildings abutting established	To acknowledge and be consistent
. –		residential neighbourhoods shall	with the results of the Town's
		be stepped back, terraced or	Mature Neighbourhoods Study,
		setback to maintain an	where the two Study areas
			•
		appropriate transition and	interface and overlap.
		relationship between the different	
		built forms. Where applicable,	
		development proposals shall be	
		subject to Section 2.10,	
		Subsections 3.2.1.8 to 3.2.1.12	
		inclusive, and subsection 5.6.3 of	
		this Plan;	
43	3.5.3.24 f)	Generally, buildings shall be	To reflect the built form
	3.3.3.2 1 1,	oriented towards the street and	recommendations of the Milton
		positioned to create a sense of	Mobility Hub Study and Urban
		1 .	1
		enclosure along the street. All new	Design Guidelines.
		buildings surrounding the Milton	
		GO Station, and along internal	
		local streets within the Active	
		Frontage Areas, shall be located	
		close to or at the street line to	
		encourage retail activity. Along the	
		south side of Main Street East,	
		buildings will be setback	
		sufficiently to maintain an	
		•	
		enhanced public view corridor of	
		the Escarpment and to	
		accommodate a double row of	
		street trees, landscape elements	
		and furnishing/marketing zones.	
		Along Ontario Street and	
		Thompson Road landscape	
		setbacks will be required for	
		additional tree planting and	
		greening to the frontages of new	
		developments. Generally, setbacks	
		•	
		should be unencumbered with no	
		below grade structures so that	
		trees and other planting can grow	
		to a mature size.	
44	3.5.3.24 g)	Building heights may be increased	To reflect the built form
		within the Major Transit Station	recommendations of the Milton
-	•	· · · · · · · · · · · · · · · · · · ·	

		Area as shown on Schedule C and	Mobility Hub Study and Urban
			Design Guidelines.
		The tallest buildings shall be in	Design Guidennes.
		gateway locations as shown on	
		Schedule C.7.A B.CBD, with the	
		greatest building height peak at	
		the Milton GO Station. The <i>tower</i>	
		portion of tall buildings on the	
		south side of Main Street shall be	
		stepped back substantially from	
		the front face of the <i>podium</i> . This	
		tower <i>step back</i> will be required to	
		maintain a predominantly mid-rise	
		character and perception,	
		maintain an enhanced public view	
		corridor along Main Street and	
		help to reduce summer time wind	
		and shadow impacts on the	
		pedestrian environment. The	
		maximum prescribed building	
		heights and densities may be	
		exceeded within the Major Transit	
		Station Area when the	
		<u>development</u> or redevelopment is	
		proposed by a non-profit housing	
		provider or is proposed by a	
		partnership in which:	
		i) a non-profit housing provider	
		has an interest that is greater than	
		51 per cent, and	
		ii) a minimum of 51 per cent of the	
		units are intended as <i>affordable</i> or	
		assisted housing.in accordance	
		with the applicable bonusing	
45	2.5.2.24.1.)	policies of this Plan; and,	To polymoral adaptive the set
45	3.5.3.24 h)	Development shall be designed	To acknowledge and apply
		transit supportive to facilitate	defined terms consistent and in
		access to public transit, including	conformity with Provincial and
		commuter pick-up/drop-off areas	Regional policy.
		and bicycle parking, and	
		encourage walking and cycling	
		active transportation.	
46	3.5.3.24 i) [new]	The installation of on-street and	To be in accordance with the
		off-street electric vehicle charging	Town's Climate Change work plan.
		stations shall be encouraged.	
47	3.5.3.24 j) [new]	Planning proposals need to	To be consistent with Provincial
		demonstrate how land use	policy and in conformity with the
		compatibility has been assessed	Regional Official Plan (ROPA) 48 in
		and addressed in accordance with	
	1	1	

		any applicable guidelines, with the	accordance with applicable
		use of mitigation as needed,	guidelines.
		including the following:	
		i) Ensuring that compatibility is	
		clearly factored into OP and	
		zoning designations and	
		policies.	
		ii) Resolving potential	
		compatibility issues through	
		an area-based approach to	
		planning, such as secondary	
		plans, instead of individual	
		planning applications.	
		iii) The zoning is use-specific i.e.	
		only the existing or proposed	
		industrial or sensitive land use	
		is permitted.	
		iv) Using holding by-laws and	
		interim control by-laws. These	
		can hold development until	
		compatibility studies are	
		completed and/or mitigation	
		(as needed) is undertaken.	
		v) Staging redevelopment to	
		coincide with the phasing out	
		of major industrial facilities.	
		vi) Planning for transitional land	
		uses. Lighter industrial uses	
		would ideally be in proximity	
		to heavy industrial uses,	
		instead of sensitive land uses.	
		vii) Putting in place long-term	
		monitoring and maintenance	
		requirements for mitigation	
		measures.	
		Use of municipal by-laws (e.g.	
		noise by-laws) as an effective	
		means of addressing unplanned	
40	2 5 2 24 14 5 3	nuisance impacts.	To be consistent with Decided
48	3.5.3.24 k) [new]	viii) New development within 75m	To be consistent with Provincial
		of the railways right of way	policy and applicable guidelines.
		should have regard to the Federation of Canadian	
		Municipalities and the Railway	
		Association of Canada's	
		Guideline for New	
		Development in Proximity to	
		Railway Operations.	
		Natiway Operations.	

49	3.5.3.26	A new trail system shall be	To identify Major and Minor
		developed along each side of the	Linkages and clarify their general
		rail line from Thompson Road to	intent and purpose.
		Ontario Street. A network of Major	' '
		and Minor Linkages as described in	
		3.5.3.38 to 3.5.3.39 and shown on	
		Schedule C.7.B.CBD shall be	
		created. This network will provide	
		active transportation connections	
		from the Milton GO Station to the	
		wider community and to improve	
		·	
50	3.5.3.27	linkages through the MTSA.	To identify the NATCA designation
30	3.3.3.27	The comprehensive	To identify the MTSA designation
		redevelopment of existing	and add a reference to 2.7.3.13 in
		industrial and automotive-related	relation to the redevelopment of
		establishments within the Urban	employment uses and buildings.
		Growth Centre/Major Transit	
		Station Area and replacement with	
		intensive, high density residential,	
		office and institutional uses shall	
		be promoted, subject to 2.7.3.13	
		e).	
51	3.5.3.28	Redevelopment of large surface	To reflect the recommendations
		parking areas, particularly the GO	of the Milton Mobility Hub Study
		Station parking area fronting on	and Urban Design Guidelines.
		Main Street, is encouraged. A new	
		urban square, located along the	
		Main Street frontage, shall be a	
		prominent The GO Station	
		Gateway should include new	
		urban plazas with active grade	
		related buildings at both entrances	
		as a feature of any redevelopment	
		proposal for the GO Station site.	
52	3.5.3.29	A Comprehensive <i>Development</i>	
52	3.3.3.23	Plan shall be required in support	
		of any major redevelopment	
		proposal. A major redevelopment	
		proposal consists of either	
		multiple purpose designed	
		buildings or a single building	
		having a gross floor area	
		exceeding 10,000 square metres.	
		The Comprehensive <i>Development</i>	
		Plan shall include:	
		a) a detailed overall concept plan,	
		identifying the location and use(s)	

of all of the proposed buildings and structures; b) a detailed phasing strategy, if applicable, that describes the sequencing of *development* and the timing of any infrastructure improvements; c) the location of any lands and/or facilities to be dedicated to the *Town* as a condition of approval; d) conceptual building elevation drawings and/or a computer generated three dimensional model illustrating the proposed character, massing, scale and design of the development including architectural detailing; e) the location of appropriate access points onto the abutting road network; f) the location and layout of access and parking areas and pedestrian and vehicular circulation routes, including access to service areas, in the context of an overall parking management strategy; g) urban design guidelines, landscaping plans and proposed streetscape treatments and sustainable design elements including street *trees*, plant materials, paving treatments, street furniture, waste and recycling containers and bicycle parking facilities; and, h) a detailed Functional Servicing Report identifying the location of stormwater management facilities/controls. Schedule C.7.D.CBD identifies four 'Development Blocks'. These lands represent opportunities for major development and intensification through comprehensively planned and phased redevelopment. The prescribed maximum building heights and development densities may be varied through a

		Comprehensive Development Plan	
		for the entire 'Development	
		Block'. The Comprehensive	
		<u>Development Plan for a</u>	
		'Development Block' will be	
		prepared by the landowner(s) in	
		cooperation with the Town and	
		other relevant stakeholders. The	
		Comprehensive Development Plan	
		will be generally consistent with	
		the policies in this Plan. It will be	
		required to demonstrate:	
		a) how the ultimate build-out of	
		the 'Development Block' will	
		achieve the required minimum	
		block-level density measured	
		across the site as a whole;	
		b) how the <i>Development Plan</i>	
		responds to the guiding principles	
		and recommendations of the	
		Milton Mobility Hub Study,	
		including the Mobility Hub Urban	
		Design Guidelines; and	
		c) how the development will	
		address any community facility	
		and infrastructure needs identified	
		by the Town in accordance with	
		sub-section 3.5.3.3.	
		Upon completion, the	
		Comprehensive Development Plan	
		for a 'Development Block' shall be	
		submitted to Council for	
		endorsement and may be	
		implemented through a <i>Planning</i>	
		Act process without amendment	
		to this Plan.	
53	3.5.3.30	Development proposals which	To be in conformity with
) )	3.3.3.30	would have the effect of reducing	Provincial policy and the Regional
		the may prejudice or inhibit the	Official Plan (ROPA 48).
		achievement of the gross	Official Flam (NOFA 40).
		development density target set out	
		in Section 2.1.4.7 and 3.5.1.2 c) of	
		this Plan or the minimum height	
		block level densities required by 2.1.4.8 as shown on Schedule	
		C.7.AC.CBD on a site shall be	
		prohibited unless it is part of a	
1		municipal comprehensive review	

		or the review of the Secondary	
		Plan for the Central Business	
		District.	
54	3.5.3.31	Lands within the Urban Growth	To be in conformity with
34	3.3.3.31	Centre Mixed Use Sub-Area land	Provincial policy and the Regional
		use designation shall be pre-zoned	Official Plan (ROPA 48)
		to facilitate the redevelopment of	Official Fiall (NOFA 48)
		these lands to meet the	
		intensification and mixed-use	
		_	
		objectives of this Plan, including	
		the <i>intensification</i> target set out in Section 2.1.4.3 and the minimum	
		gross development density target	
		set out in Section 3.5.3.3 2.1.4.7	
		and 3.5.1.2 c) of this Plan, together	
		with the minimum block level	
		densities required by 2.1.4.8. A	
		holding provision (H) may be	
		implemented through the Zoning	
		By-law <del>amendment</del> in order to	
		ensure that place a hold on the	
		proposed development until:	
		a) Compatibility studies and	
		mitigation (as may be needed)	
		are completed to assess and	
		address, for example, air	
		quality, traffic, noise and	
		vibration;	
		b) municipal services are	
		adequate and available;	
		c) a Comprehensive	
		Development Plan is	
		completed, where required in	
		accordance with 3.5.3.29,	
		including an Urban Design	
		Brief; and,	
		d) the <i>Town</i> is satisfied that the	
		development:	
		<del>a)</del> i) is consistent with and	
		conforms to all other relevant	
		policies of <del>this Plan</del> the	
		Province, the <i>Region</i> and the	
		Town;	
		<del>b)</del> ii) is sensitive to the	
		character of adjacent	
		residential neighbourhoods	
		with respect to sun	
		shadowing, building height,	
	1	sind of the same o	

		massing and setbacks and	
		provides for suitable	
		transition; and,	
		e) iii) is appropriately	
		integrated with surrounding	
		land uses <del>;</del> .	
		d) municipal services are adequate	
		and available.	
55	3.5.3.36	Schedule "C.7.B.CBD" identifies a	To reflect the recommendations
		system of open spaces, linkages	of the Milton Mobility Hub Study
		and nodes (classified Gateway or	and Urban Design Guidelines.
		Focal Point). Development on	
		lands designated as Gateway will	
		have regard for the importance of	
		these intersections locations as	
		major entry points into the <i>Town</i>	
		MTSA and shall be consistent with	
		subsections 2.8.3.19 to 2.8.3.22	
		(Gateways) of this Plan. Public art	
		is encouraged within each of the	
		three Gateways.	
56	3.5.3.39	Major linkages refer to "off street"	To be in conformity with
	3.3.3.33	trails facilitating both bicycle and	Provincial policy and the Regional
		pedestrian traffic, and typically will	Official Plan (ROPA 48).
		be wider in dimension than minor	Official Flatt (NOT A 40).
		linkages active transportation	
		connections between popular	
		destinations, the GO Station and	
		the wider community. Minor	
		linkages occur within existing	
		streets or constrained areas and	
		are identified by street signage	
		and pavement markings provide	
		internal connections, facilitating	
		walking and cycling within the	
		area. The design of both major and	
		minor linkages shall have regard	
		for the CBD Town's Urban Design	
		Guidelines and Standards.	
57	3.5.3.40	The major open space linkages	To reflect the recommendations
		adjacent to the CPR corridor will	of the Milton Mobility Hub Study
		eventually serve as a major east-	and Urban Design Guidelines.
		west connection through the	
		centre of the <i>Town</i> , providing	
		access to points of community	
		interest via a system of minor trail	
		connections. This linkage will also	
		serve to protect the CPR corridor	
<u></u>		1 22.13 to protect the or it contidor	

		from noise and vibration sensitive	
		developments.	
		Main Street East connects the	
		community and cultural arts	
		district in the east to the historic	
		downtown in the west. It is	
		envisioned as a landmark street	
		and a central focus for the MTSA.	
		The design of Main Street East	
		should include active pedestrian	
		boulevards, wide sidewalks,	
		consistent paving treatment,	
		street tree planting and active	
		frontages. Buildings along Main	
		Street East should include a	
		generous setback along the south	
		side for an additional row of trees	
		and plantings within the private	
		setback.	
58	3.5.3.41	A corridor width of 5 to 20 metres	To be consistent with Provincial
		will be achieved on both sides of	policy and applicable guidelines.
		the CPR right of way.	
		Unless otherwise directed by the	
		property owner of the railway	
		right-of-way, buildings shall be	
		setback a minimum of 30 metres	
		from the property line of the	
		railway right-of-way.	
		Notwithstanding the required	
		setback, infrastructure, parking	
		areas, transit facilities including	
		<u> </u>	
		ancillary uses and amenities	
		related thereto, and parks and	
		open spaces, may be permitted	
		within the setback.	
59	3.5.3.44	Development or redevelopment	To reference all applicable
		applications that contemplate	guidelines and standards of the
		open space or streetscape	Town.
		improvements will be	
		accompanied by plans that are	
		consistent with the provisions of	
		subsection 2.8.3.50 of this Plan	
		(Landscape Design) and shall have	
		regard for the <del>CBD Town's</del> Urban	
		Design Guidelines and standards.	
60	3.5.3.46	All development within the Central	To reference the Milton Mobility
00	3.3.3.40	•	-
		Business District shall have regard	Hub Urban Design Guidelines.
		for the general design objectives	

			<del>-</del>
		contained in Section 2.8 of this	
		Plan and the CBD Urban Design	
		Guidelines. In addition, all	
		development within the Major	
		Transit Station Area shall have	
		regard to the Milton Mobility Hub	
		Urban Design Guidelines.	
61	3.5.3.48	The <i>Town</i> supports the	To reflect the recommendations
01	3.3.3.10	development of common parking	of the Milton Mobility Hub Study.
		areas in the CBD and shall work to	or the initial mashing mas study.
		provide such facilities through the	
		following and shall apply a	
		strategic and holistic approach to	
62	2.5.2.40.4\	parking provision as follows: []	To a Charlette and a charlette
62	3.5.3.48 d)	minimum and maximum parking	To reflect the recommendations
		standards will be employed to	of the Milton Mobility Hub Study.
		ensure that only that amount of	
		parking necessary to meet weekly	
		peak periods of traffic is required	
		sufficient to provide an	
		appropriate supply of parking that	
		meets the needs of users while	
		promoting the use of active	
		transportation and transit. Lands	
		not required for parking should be	
		landscaped and reserved for	
		future development;	
63	3.5.3.48 e)	on street parking should be	To reference the new defined
	,	encouraged on all new local	term.
		streets developed within the CBD,	
		especially within <i>Active Frontage</i>	
		Areas, as a means of providing	
		additional parking but also to help	
		animate street activity; and,	
6.1	2 E 2 40 f)	all proposed developments should	To reference all applicable
64	3.5.3.48 f)	1	To reference all applicable
		illustrate through their site plans	guidelines of the Town.
		how parking areas will be	
		developed having regard for the	
		CBD Town's Urban Design	
		Guidelines.	
65	3.5.3.48 g) [new]	travel demand management,	To reflect the recommendations
		reduced parking and opportunities	of the Milton Mobility Hub Study.
		for shared parking shall be	
		encouraged in accordance with	
		2.6.3.14;	
66	3.5.3.48 h) [new]	the provision of surface parking	To reflect the recommendations
		lots should be minimized and	of the Milton Mobility Hub Study.
·		1	· · · · · · · · · · · · · · · · · · ·

		configured to transition to other	
		uses over time;	
67	3.5.3.48 i) [new]	where appropriate, existing surface parking lots should be replaced with compact, mixed-use and <i>transit supportive</i> developments.	To reflect the recommendations of the Milton Mobility Hub Study.
68	4.11.3.24	The area identified as Specific Policy Area 24 on Schedule I1 of this Plan applies to the lands on the south side of Main Street, east of Thompson Road which were originally developed as part of the Bristol Survey Secondary Plan area and are now included within the Urban Growth Centre and the Central Business District. Future permitted uses, development and re-development within this designation shall be subject to and in accordance with the general Central Business District policies and the Urban Growth Centre Mixed Use Sub-area policies found in Section 3.5 of this Plan.	To remove an out of date and redundant policy.
69	5.2.1.2	Within the Urban Area, development phasing strategies will give priority to achieving the targets for population, employment, density and intensification contained in Sections 2.1.4 and 2.1.5 of this Plan, and the development of Intensification Strategic Growth Areas, employment lands, infilling and completion of existing neighbourhoods and communities, in accordance with provisions of the Regional Plan. Each development phase shall support the creation of healthy communities.	To align the defined term with the Regional Official Plan (ROPA 48).
70	5.2.2.1 a)	to give priority to development of Intensification Strategic Growth Areas, employment lands, infilling and completion of existing neighbourhoods and communities and ensure that a full range and	To align the defined term with the Regional Official Plan (ROPA 48).

		miv of housing types can be	
		mix of housing types can be	
		provided in each phase, in	
		accordance with Figure 2 in	
		Section 2.1.5 of this Plan;	
71	5.10.6 [new]	<b>ACTIVE FRONTAGES</b> means an	To clarify a key defined term for
		area that should contribute to the	ease of understanding.
		interest, life and vibrancy of the	
		public realm. This is achieved by	
		providing a pedestrian oriented	
		façade and uses at street level.	
72	5.10.6 [new]	BLOCK-LEVEL DENSITIES means	To clarify a key defined term for
12	3.10.0 [new]		1
		the densities, represented by <i>floor</i>	ease of understanding.
		space index (FSI), which are	
		typically achieved by various forms	
		of building type on a block. The	
		block-level densities are an	
		average of the FSI values achieved	
		on individual <i>lots</i> or land parcels	
		within each block. Individual <i>lots</i>	
		or land parcels may have higher or	
		lower <i>FSI</i> s depending on their	
		unique conditions and	
		development potential.	
73	E 10 6 [now]	BUILDING HEIGHT means the	To clarify a key defined term for
/3	5.10.6 [new]		To clarify a key defined term for
		vertical distance measured from	ease of understanding.
		the established grade of a building	
		or structure to: a) in the case of a	
		flat roof, the highest point of the	
		roof surface or parapet, whichever	
		is greater; b) in the case of a	
		mansard roof, the deckline of the	
		roof; c) in the case of a gable, hip	
		or gambrel roof, the mean height	
		between the eaves and ridge.	
		Excluding any rooftop	
		ornamentation, masts, flues,	
		tanks, mechanical rooms, plant or	
		· ·	
74	F 10 C [max]	equipment.	To clouify a key defined to me for
74	5.10.6 [new]	COMPATIBILITY STUDY(IES): a	To clarify a key defined term for
		study that assesses potential	ease of understanding.
		adverse effects and recommends	
		separation distances and	
		mitigation measures, if needed, to	
		limit impacts to surrounding land	
		uses.	
75	5.10.6	FLOOR SPACE INDEX (FSI) means	To align the meaning with the
1		the ratio of the <i>gross floor area</i> of	Town's Zoning By Law and to
L	_1	indicate and group from area of	0 = 1 = 0

		a all buildings or structures to lot	address comments made by
		area. <u>Community facilities and</u>	HCDSB.
		infrastructure are excluded from	TICD3B.
<b>-</b>	F 40.55	the calculation of FSI.	— 1 · · · · · · · · · · · · · · · · · ·
76	5.10.6 [new]	<b>GROSS FLOOR AREA</b> means the	To clarify a key defined term for
		total area of all floors measured	ease of understanding.
		between the exterior face of the	
		exterior walls of the building or	
		structure at the level of each floor,	
		exclusive of any basements used	
		for storage purposes and/or for	
		the parking of a motor vehicle.	
77	5.10.6	INTENSIFICATION AREAS means	No longer in use as a defined
,,	3.10.0	lands identified within the <i>Urban</i>	term.
		Area that are to be the focus for	term.
		accommodating intensification.	
		Intensification Areas include Urban	
		Growth Centres, Major Transit	
		Station Areas (including Metrolinx	
		designated Mobility Hubs),	
		Intensification Corridors and Mixed	
		<del>Use Nodes.</del>	
78	5.10.6	INTENSIFICATION CORRIDORS	To align the defined term with the
		means <i>Intensification</i> Strategic	Regional Official Plan (ROPA 48).
		Growth Areas identified along	
		major roads, arterials or <i>higher</i>	
		order transit corridors that have	
		the potential to provide a focus for	
		higher density mixed use	
		development consistent with	
		planned transit service levels.	
79	5.10.6	MAJOR TRANSIT STATION AREA	To update the defined term in
		means the area including and	conformity with Provincial policy
		around any existing or planned	and the Regional Official Plan
		higher order transit station within	(ROPA 48)
		the <i>Urban Area</i> ; or the area	,
		including and around a major bus	
		depot in an urban core. Station	
		areas generally are defined as the	
		area within an approximate 500m	
		to 800m radius of a transit station,	
		representing about a 10-minute	
		walk.	
80	5.10.6 [new]	<b>PODIUM</b> means the base of a	To clarify a key defined term for
		building that is distinguished from	ease of understanding.
		the uppermost floors of a mid-rise	
		building or the <i>tower</i> portion of a	
		1 0 2 2 2 2 2 2 2 2 2 2 2 2 2 2 2 2 2 2	

		tall building by being set forward	
		or articulated architecturally.	
81	5.10.6 [new]	PUBLIC REALM means all spaces to which the public has unrestricted access, such as streets, parks, and sidewalks. Privately owned public spaces, mid-block connections, front yards and patios are	To clarify a key defined term for ease of understanding.
		examples of complementary spaces, which also contribute to the enjoyment of the <i>public realm</i> .	
82	5.10.6 [new]	distance from the front face of the podium to the uppermost floors of a mid-rise building or the tower portion of a tall building, projecting balconies excepted. The step back is in addition to a required setback.	To clarify a key defined term for ease of understanding.
83	5.10.6 [new]	strategic growth areas means lands identified within the Urban Area that are to be the focus for accommodating population and employment intensification and higher-density mixed uses in a more compact built form. Strategic Growth Areas include Urban Growth Centres, Major Transit Station Areas, Intensification Corridors and Secondary Mixed Use Nodes.	To clarify a key defined term for ease of understanding.
84	5.10.6 [new]	TALL BUILDING means generally a high rise building having a height greater than 8 storeys, or which appears tall in relation to its surrounding context and will be a prominent feature on the skyline.	To clarify a key defined term for ease of understanding.
85	5.10.6 [new]	<b>TOWER</b> means the portion of a <i>tall</i> building above the podium including the tower top or crown.	To clarify a key defined term for ease of understanding.
86	5.10.6 [new]	TRANSIT-SUPPORTIVE: means development that makes transit viable and improves the quality of the experience of using transit. It often refers to compact, mixeduse development that has a high level of employment and	To clarify a key defined term for ease of understanding.

		residential densities. Transit-	
		supportive development will be	
		consistent with Ontario's Transit	
		Supportive Guidelines.	
87	C.2.5.12	The "Special Study Area"	To align the defined term with the
		designation for the area bound by	Regional Official Plan (ROPA 48).
		Steeles Avenue, Martin Street, the	
		CP Rail line and the CN Rail line on	
		Schedule C.2.B" is an overlay	
		designation. The lands in this	
		Special Study Area, with the	
		exception of the Natural Heritage	
		Area and the Residential Area	
		along Martin Street, have been	
		identified as an <i>Intensification</i>	
		Strategic Growth Area on Schedule	
		K to this Plan.	

### THE CORPORATION OF THE TOWN OF MILTON

### BY-LAW NO. XXX-2022

BEING A BY-LAW TO AMEND THE TOWN OF MILTON COMPREHENSIVE ZONING BY-LAW 016-2014, AS AMENDED, PURSUANT TO SECTION 34 OF THE *PLANNING ACT* IN RESPECT OF ALL LANDS WITHIN THE TOWN OF MILTON, REGIONAL MUNICIPALITY OF HALTON (TOWN FILE: Z-18/21)

WHEREAS the Council of the Corporation of the Town of Milton deems it appropriate to amend Comprehensive Zoning By-law 016-2014, as amended;

**AND WHEREAS** the Town of Milton Official Plan will provide for the lands affected by this by-law to be zoned as set forth in this By-law upon the approval of OPA No. 70:

**NOW THEREFORE** the Council of the Corporation of the Town of Milton hereby enacts as follows:

- 1. THAT Schedule 'A' to Comprehensive Zoning By-law 016-2014, as amended, is hereby further amended by changing parts of the existing Central Business District Secondary Commercial Zone (CBD-B) symbol to the Urban Growth Centre Mixed Use Zone (UGC-MU) symbol; parts of the existing Urban Growth Centre Mixed Use Zone (UGC-MU) symbol to the Central Business District Secondary Commercial Zone (CBD-B) symbol; the existing Residential High Density Zone (RHD) symbol to the Urban Growth Centre Mixed Use Zone (UGC-MU) symbol; and by modifying the the Urban Growth Centre Mixed Use 2 Zone (UGC-MU-2); and by adding a (H) symbol to the Urban Growth Centre Mixed Use 2 Zone (UGC-MU) symbol on the lands shown on Schedule A attached hereto.
- 2. **THAT** Schedule 'B1' 'Milton GO MTSA Cash-In-Lieu Parking Policy Area', attached hereto as Schedule B to this by-law, is added to Comprehensive Zoning By-law 016-2014, as amended.
- 3. **THAT** Schedule 'D' to Comprehensive Zoning By-law 016-2014, as amended, is hereby further amended by replacing it with a new Schedule 'D' and Schedule 'D1' attached hereto as Schedules C and C1 to this by-law.
- THAT Schedule 'E1' 'Milton GO MTSA Active Frontage Areas' attached hereto as Schedule D to this by-law, is added to Comprehensive Zoning By-law 016-2014, as amended.

- 5. **THAT** Schedule 'G' 'Milton GO MTSA Minimum Block Level Densities' attached hereto as Schedule E to this by-law, is added to Comprehensive Zoning By-law 016-2014, as amended.
- 6. **THAT** Section 1.11.2 of Comprehensive Zoning By-law 016-2014, as amended, is hereby further amended by replacing Subsection 1.11.2 i) with the following:
  - i) Nothing in this By-law shall prevent the erection or *use* of a *building* or *structure* for a development for which a complete application for site plan approval and/or *building* permit was filed on or prior to the date of passage of By-law NO. 081-2020 or XXX-2022, whichever by-law applies to the subject property, if the development in question complies or the *building* permit application for the development is amended to comply, with the provisions of Comprehensive Zoning By-law 016-2014, as amended, as it read on the date of passage of By-law NO. 081-2020 or XXX-2022, as applicable.
- 7. THAT Section 1.11.3 of Comprehensive Zoning By-law 016-2014, as amended, is hereby further amended by replacing Subsections 1.11.3 i) and ii) with the following:
  - i) Nothing in this By-law shall prevent the issuance of a *building* permit or site plan approval in accordance with both Comprehensive Zoning By-law 016-2014, as amended, as it read on the date of passage of By-law NO. 081-2020 or XXX-2022, whichever by-law applies to the subject property, and a related minor variance that was granted approval by the Town of Milton Committee of Adjustment or the Ontario Land Tribunal, under Comprehensive Zoning By-law 016-2014, as amended, as it read on the date of passage of By-law NO. 081-2020 or XXX-2022, as applicable, so long as the complete application for the *building* permit has been filed by the date of compliance with the conditions pursuant to the decision of the Town of Milton Committee of Adjustment or the decision of the Ontario Land Tribunal.
  - ii) Notwithstanding the provisions of Section 1.11.2 i), an application for minor variance associated with a complete application for site plan approval and/or *building* permit that was filed prior to the date of the passage of By-law NO. 081-2020 or XXX-2022, whichever by-law applies to the subject property, can still be made under the provisions of Comprehensive Zoning Bylaw 16-2014, as amended, as it read on the date of passage of By-law NO. 081-2020 or XXX-2022, as applicable.
- 8. **THAT** Section 1.11.5 of Comprehensive Zoning By-law 016-2014, as amended, is hereby further amended by replacing Section 1.11.5 i) with the following:
  - i) Sections 1.11.2 i), 1.11.3 i), and 1.11.3 ii) are repealed two years from the date of enactment of By-law NO. 081-2020 or XXX-2022, whichever by-law applies to the subject property.
- THAT Section 3 of Comprehensive Zoning By-law 016-2014, as amended, is hereby further amended by adding a definition for *Ancillary Residential Uses* as follows:

#### ANCILLARY RESIDENTIAL USES

Means those uses which are supplementary to an *Apartment Building*, a *Dwelling, Retirement* or a *Mixed Use Building* including the common indoor areas located within a *building* which are intended primarily for access, dining, or recreational purposes for the occupants of a *building* and includes stairs, lobbies, elevators, mail room, mechanical facilities, storage, and facilities for a concierge.

10. **THAT** Section 3 of Comprehensive Zoning By-law 016-2014, as amended, is hereby further amended by adding a definition for *Angular Plane* as follows:

### **ANGULAR PLANE**

Means an imaginary inclined plane projecting over a *lot* at a specified angle from the horizontal and measured from a defined point.

11. **THAT** Section 3 of Comprehensive Zoning By-law 016-2014, as amended, is hereby further amended by adding a definition for *Compatibility Study(ies)* as follows:

### COMPATIBILITY STUDY(IES)

Means a study that assesses potential adverse effects and recommends separation distances and mitigation measures, if needed, to limit impacts to surrounding land uses.

12. **THAT** Section 3 of Comprehensive Zoning By-law 016-2014, as amended, is hereby further amended by adding a definition for *Electric Vehicle Charging Station* as follows:

### ELECTRIC VEHICLE CHARGING STATION

Means the minimum of a level two charging outlet for electric vehicles, as defined by SAE International J1772 or an equivalent standard.

13. **THAT** Section 3 of Comprehensive Zoning By-law 016-2014, as amended, is hereby further amended by adding a definition for *Electric Vehicle Charging Station, Roughed-In* as follows:

ELECTRIC VEHICLE CHARGING STATION, ROUGHED-IN Means the installation of electric vehicle charging infrastructure during building construction to allow for the later installation of an *electric vehicle charging station*.

14. **THAT** Section 3 of Comprehensive Zoning By-law 016-2014, as amended, is hereby further amended by adding a definition for *Floor Plate Area* as follows:

### FLOOR PLATE AREA

Means the horizontal *floor area* of a single floor measured from all the exterior walls of a *building* or *structure*, excluding *balconies*.

15. **THAT** Section 3 of Comprehensive Zoning By-law 016-2014, as amended, is hereby further amended by modifying the defined term *Floor Space Index* as follows:

### FLOOR SPACE INDEX

Means the ratio of the *gross floor area* of all above grade *buildings* or *structures*, including *parking structures*, to *lot area*. *Premises* or open space areas owned, operated or maintained in whole or in part by a *public authority* for a *public use* are excluded from the calculation of *floor space index*.

16. **THAT** Section 3 of Comprehensive Zoning By-law 016-2014, as amended, is hereby further amended by adding a definition for *Guest Suite or Unit* as follows:

### GUEST SUITE OR UNIT, APARTMENT

Means a room within an *apartment building* or a *mixed use building* that is not connected to an *apartment dwelling* that can be used temporarily by visitors to the *building* as overnight accommodation, which may include a bedroom and bathroom, but shall not include kitchen facilities. A *Guest Suite or Unit* does not constitute an *apartment* dwelling and shall not require a *parking space*.

17. **THAT** Section 3 of Comprehensive Zoning By-law 016-2014, as amended, is hereby further amended by modifying the defined term *Mixed Use Building* as follows:

### MIXED USE BUILDING

Means a *building* which contains both residential *dwelling units* and non-residential (i.e. commercial, retail, office) *uses*; and where the residential *uses* are separated horizontally and/or vertically from the non-residential *uses*. An *apartment building*, a *dwelling*, *live-work unit*, and a *building* with only *dwelling units* are not *mixed use buildings*.

18. THAT Section 3 of Comprehensive Zoning By-law 016-2014, as amended, is hereby further amended by adding a definition for *Parking Space*, *Bicycle (Long-Term)* as follows:

PARKING SPACE, BICYCLE (LONG-TERM)

Means a *bicycle parking space* located within a *building* for use by occupants or tenants of a *building*.

19. **THAT** Section 3 of Comprehensive Zoning By-law 016-2014, as amended, is hereby further amended by adding a definition for *Parking Space, Bicycle (Short-Term)* as follows:

PARKING SPACE, BICYCLE (SHORT-TERM)

Means a *bicycle parking space* for use by visitors to a *building*.

20. **THAT** Section 3 of Comprehensive Zoning By-law 016-2014, as amended, is hereby further amended by adding a definition for *Podium* as follows:

#### **PODIUM**

Means the base of a *building* that is distinguished from the uppermost floors of a mid-rise *building* or the *tower* portion of a tall building by being set forward or articulated architecturally.

21. **THAT** Section 3 of Comprehensive Zoning By-law 016-2014, as amended, is hereby further amended by adding a definition for *Step Back* as follows:

### STEP BACK

Means the horizontal distance from a *main wall* on the lower floors of a *building* to a *main wall* on the uppermost floors of a mid-rise *building* or the *tower* portion of a tall *building*, projecting *balconies* excepted.

22. **THAT** Section 3 of Comprehensive Zoning By-law 016-2014, as amended, is hereby further amended by adding a definition for *Tower* as follows:

### **TOWER**

Means the portion of a tall *building* above the *podium* including the *tower* top or crown.

- 23. **THAT** Section 4.5 of Comprehensive Zoning By-law 016-2014, as amended, is hereby further amended by adding *mixed use buildings* to clause ii) as follows:
  - ii) Notwithstanding the above, *balconies* are permitted in all *yards* for *apartment buildings* and *mixed use buildings* only, and;
- 24. **THAT** Section 4.16 of Comprehensive Zoning By-law 016-2014, as amended, is hereby further amended by adding a new subsection ii) as follows and renumbering the remaining subsections accordingly:
  - ii) Notwithstanding i) above, *outdoor retail display* is permitted in a required *front* or *exterior side yard* in the UGC-MU *Zone*;
- 25. **THAT** Section 4.18 of Comprehensive Zoning By-law 016-2014, as amended, is hereby further amended by adding a new subsection vi) as follows and renumbering the remaining subsections accordingly:
  - vi) Notwithstanding v) above, a *restaurant* patio is permitted 0.0m from any *street line* in the UGC-MU *Zone*;
- 26. **THAT** Section 5.5 iii) of Comprehensive Zoning By-law 016-2014, as amended, is hereby further amended by adding 'Schedule B1' as follows:
  - iii) Notwithstanding i) and ii) above, any *building* containing a permitted principal non-residential *use(s)* within the 'Cash-in-lieu Parking Policy Area' as shown on Schedule B or Schedule B1 to this By-law may provide payment to the satisfaction of the Town for cash-in-lieu of required *parking* for the non-residential *use(s)* only;

27. **THAT** Section 5.5 of Comprehensive Zoning By-law 016-2014, as amended, is hereby further amended by adding 'Section 5.5.1 Parking in the Central Business District UGC-MU and UGC-MU2 Zones' as follows:

## 5.5.1 Parking in the Central Business District UGC-MU and UGC-MU2 Zones

- i) A surface *parking area* at grade is not permitted to occupy more than 20% of the *lot* area;
- ii) Visitor parking associated with a residential use, and client parking associated with a permitted non-residential use, may be provided in any combination of a parking structure and a parking area and may be used for any combination of residential and permitted non-residential uses:
- iii) No part of a *parking area* or *parking* structure is permitted within a *front* yard or an exterior side yard,
- iv) Notwithstanding Section 5.1 iv), a *parking stacker system* shall be permitted in a *parking* structure and required *parking* may be provided by means of a *parking stacker system*. When *parking* is provided by means of a *parking stacker system*, the minimum *parking* stall size shall be 2.75 metres in width and 5.8 metres in length (mechanisms and equipment associated with the *parking stacker* are permitted within the minimum *parking* stall dimensions), except that the lower *parking* stall and the elevated platform above such *parking space* may have dimensions of not less than 2.4 metres by 5.0 metres unobstructed;
- v) Notwithstanding Section 5.1 ix), *loading spaces* and/or areas may be provided inside of a *building*,
- vi) Notwithstanding Section 5.14, a *parking* structure that projects above *established grade* is not permitted within the first 9.0 metres of the depth of the *building* measured horizontally from the *main wall* facing a *street*, and the first 4.5 metres of *height* of the *building* measured vertically from the top of the floor of the *first storey* to the top of the floor of the second *storey* within that depth.
- 28. **THAT** Section 5.8.1 i) of Comprehensive Zoning By-law 016-2014, as amended, is hereby further amended by modifying Table 5D as follows:

#### **TABLE 5D**

	REQUIRED DIMENSIONS		
Туре	Minimum Length	Minimum Width	Minimum Vertical Clearance
Angle - Parking Space	6.5m	2.75m	N/A
Parallel - Parking Space	6.5m	2.75m	N/A

	REQUIRED DIMENSIONS		
Туре	Minimum Length	Minimum Width	Minimum Vertical Clearance
Perpendicular - Parking Space	5.8m	2.75m	N/A
Accessible- <i>Parking Space</i> Type A  Type B	5.8m 5.8m	3.4m <b>(*1)</b> 2.75m <b>(*1)</b>	N/A
Loading Space	12.0m	3.5m	4.2m
Loading Area	6.0m	3.5m	3.0m
Queuing Space	6.0 m	3.0	N/A
Bicycle - Parking Space (Horizontal)	1.8m	0.6m	1.9 m

Footnote(s) to TABLE 5D

29. **THAT** Section 5.8.1 i) of Comprehensive Zoning By-law 016-2014, as amended, is hereby further amended by modifying Table 5E as follows:

### **TABLE 5E**

Type or Nature of <i>Use</i>	Minimum Off-Street Parking Requirements	
Dwellings with individual driveway access from a public street	• 2 parking spaces per dwelling unit	
Apartment Buildings	<ul> <li>1.5 parking spaces per unit         <u>PLUS</u> <ul> <li>0.25 parking spaces for visitor parking in a designated visitor parking area</li> </ul> </li> </ul>	
UGC-MU Apartment Buildings (*1)	<ul> <li>1 parking space per dwelling unit         PLUS         <ul> <li>0.20 parking spaces per dwelling unit for visitor parking in a designated visitor parking area</li> </ul> </li> </ul>	
Upper-Floor Dwelling Units	1 parking space per dwelling unit	
Accessory Dwelling Units	1 parking space per accessory dwelling unit	
All other dwellings units	<ul> <li>2 parking spaces per dwelling unit PLUS</li> <li>0.25 parking spaces per unit for visitors on a lot with four or more dwelling units</li> </ul>	

<sup>(\*1)</sup> An accessible aisle must be provided adjacent to an accessible parking space with a minimum width of 1.5m and length of 5.8m. Adjacent accessible parking spaces may share one access aisle.

<sup>(\*2)</sup> If a long term bicycle parking space is placed in a vertical position on a wall, structure or mechanical device, the minimum length is 1.2 m.

Type or Nature of <i>Use</i>	Minimum Off-Street Parking Requirements
Bed and Breakfast Establishments	1 parking space for each room or suite used for the purposes of lodging for the traveling public, in addition to the required parking for the dwelling unit
Shared Housing	1 parking space for each staff member per working shift in addition to the required parking for the dwelling unit type
Home occupation	<ul> <li>Home occupations that have customers, clients or patients attending the dwelling, shall provide one (1) parking space in addition to the required parking for the residential use.</li> </ul>
Cottage Industry / Home Industry	1 parking space for each employee in addition to the parking requirements for the residential or other principal use.
Private Home Daycare	No requirement
Long-Term Care Facility	0.33 parking spaces per bed
Dwelling, Retirement	• 0.5 parking spaces per bed

- 30. **THAT** Section 5.8.1 i) of Comprehensive Zoning By-law 016-2014, as amended, is hereby further amended by adding a footnote for Table 5E as follows:
  - (\*1) For lands within the UGC-MU designation shown to contain a star symbol followed by a number, on schedules to this By-law, the special *parking* provisions in Section 13.1.1 of this By-Law shall only apply where the required *parking* rate is less than the *parking* requirements in Table 5E.
- 31. **THAT** Section 5.8.2 i) of Comprehensive Zoning By-law 016-2014, as amended, is hereby further amended by modifying Table 5F as follows:

TABLE 5F

Zones	Minimum Off-Street Parking Requirements	
C2, C3, C6, MC	• 1 parking space per 20m² of gross floor area	

Zones	Minimum Off-Street Parking Requirements	
UGC-MU and UGC-MU-2  (applicable to buildings and the gross floor area contained therein as they legally existed on December 14, 2015 only)	<ul> <li>1 parking space per 40 m² of gross floor area, except for the following uses and circumstances:         <ul> <li>Banquet Facility;</li> <li>Hotel;</li> <li>Night Club;</li> <li>Place of Entertainment;</li> <li>Place of Worship;</li> <li>Theatre; and,</li> <li>Buildings for which site specific parking provisions are already contained in this By-law</li> </ul> </li> </ul>	
MU <mark>(*2)</mark> Mixed Use Buildings	<ul> <li>1.25 parking space per dwelling unit PLUS</li> <li>The greater of 0.25 parking spaces per residential dwelling unit for visitor parking or 1 parking space per 25 m² of gross floor area for permitted non-residential uses in a mixed use building</li> </ul>	
UGC-MU Mixed Use Buildings (*1) (*2)	<ul> <li>0.8 parking space per dwelling unit          PLUS     </li> <li>The greater of 0.2 parking spaces per dwelling         unit for visitor parking or 1 parking space per 30         m² of gross floor area for permitted non-residential uses in a mixed use building     </li> </ul>	

- 32. **THAT** Section 5.8.2 i) of Comprehensive Zoning By-law 016-2014, as amended, is hereby further amended by adding footnotes for Table 5F as follows:
  - (\*1) For lands within the UGC-MU designation shown to contain a star symbol followed by a number, on schedules to this By-law, the special *parking* provisions in Section 13.1.1 of this By-Law shall only apply where the required *parking* rate is less than the *parking* requirements in Table 5F.
  - (\*2) The *parking* rate for *mixed-use buildings* shall apply to all *dwelling units* in *buildings* sharing a mutual *podium* containing a mix of *residential* and non-residential *uses*.
- 33. **THAT** Section 5.10 i) of Comprehensive Zoning By-law 016-2014, as amended, is hereby further amended by modifying Table 5I as follows:

TABLE 51

Type or Nature of <i>Use</i>	Minimum Bicycle Parking Spaces
Apartment Building and Mixed Use Building	0.5 long term bicycle parking space/ unit (*1) PLUS 0.05 short term bicycle parking space/unit
UGC-MU  Apartment Building and Mixed Use  Building	(*2)  1 long term bicycle parking space/ unit (*1)  PLUS  0.05 short term bicycle parking space/unit (*2)
Dwelling, Retirement	0.1 spaces/ unit
Elementary and Secondary Schools	5% of the required <i>parking spaces</i> for the <i>use</i> or <i>lot</i>
All other Commercial, Employment and Institutional <i>Uses</i>	3% of the required <i>parking spaces</i> for the <i>use</i> or <i>lot</i>

#### Footnotes to Table 5I:

- (\*1) Long-term bicycle parking spaces must be provided in a bicycle rack located in an enclosed, secure area with controlled access or within individual, secure, bicycle enclosures/lockers for use by the occupants of a building.
- (\*2) Short-term bicycle parking spaces must be provided in a bicycle rack located in an easily accessible location and available for visitors to a lot or building.
- 34. **THAT** Section 5.10 vi) of Comprehensive Zoning By-law 016-2014, as amended is hereby further amended by replacing 'Central Business District' with 'Parking Policy Area shown on Schedule C' as follows:
  - vi) Notwithstanding Section 5.10 i) to v) the following exceptions apply:
  - Any property located within the Parking Policy Area shown on Schedule C shall not be subject to provide *bicycle parking spaces*, and;
- 35. **THAT** Section 5 of Comprehensive Zoning By-law 016-2014, as amended is hereby further amended by adding Section 5.19 'Requirements for Electric Vehicle Charging Stations in the UGC-MU and UGC-MU2 Zones' as follows:

**TABLE 50** 

Type or Nature of <i>Use</i>	Minimum EV Charging Station Requirement
UGC-MU	Where the required number of parking
	spaces is 100 spaces or more, a minimum of
	25% of the required parking spaces shall

Type or Nature of <i>Use</i>	Minimum EV Charging Station Requirement
Apartment Buildings, Mixed Use	have a roughed-in electric vehicle charging
Buildings and Stacked Townhouses	station
with a common parking structure	
UGC-MU and UGC-MU2	Where the required number of parking
Permitted non-residential uses	spaces is 100 spaces or more, a minimum of
	20% of the required parking spaces shall
	have a roughed-in electric vehicle charging
	station; and, a minimum of 1% of all the
	required parking spaces shall have an
	electric vehicle charging station installed

36. **THAT** Section 7.1 of Comprehensive Zoning By-law 016-2014, as amended, is hereby further amended by modifying Table 7A as follows:

RHD *Uses* is removed and replaced by *Apartment Building* in the list of Residential *Uses* under the Permitted *Uses* column.

Dwelling, Back-To-Back Townhouse; Dwelling, Live-Work Unit; Dwelling, Multiple; Dwelling, Stacked Townhouse; and Guest Suite or Unit are added to the list of Residential Uses under the Permitted Uses column

A '•' symbol followed by (\*1) and (\*8) is added to the table under the column 'UGC-MU' in the rows containing *Apartment Building; Dwelling, Back-To-Back Townhouse; Dwelling, Live-Work Unit; Dwelling, Multiple; Dwelling Retirement; Dwelling, Stacked Townhouse; Guest Suite;* and *Shared Housing*.

A number (\*9) is added to the table under the column 'UGC-MU' in the rows containing *Apartment Building; Dwelling, Retirement; Dwelling, Multiple;* and *Mixed Use Building.* 

A number (\*10) is added to the table under column 'UGC-MU' in the rows containing *Dwelling*, *Back-To-Back Townhouse*; *Dwelling*, *Multiple*; and *Dwelling*, *Stacked Townhouse*.

A number (\*11) is added to the table under column 'UGC-MU' in the rows containing *Apartment Building* and *Mixed Use Building*.

Home Day Care; Home Occupation; Hospital, Public or Private; Long-Term Care Facility; Mixed Use Building; School, Post-Secondary; School, Secondary; and Specialty Food Store is added to the list of Non-Residential Uses under the Permitted Uses column.

A '•' symbol is added to the table under the column 'UGC-MU' in the rows containing *Funeral Home; Home Day Care; Home Occupation; Hospital,* 

Public or Private; Long-Term Care Facility; Mixed Use Building; Place of Assembly; School, Post-Secondary; School, Secondary; and Specialty Food Store.

A '•' symbol followed by (\*12) is added to the table under the column 'UGC-MU' in the rows containing *Bank; Convenience Store; Department Store; Dry Cleaning Depot; Food Store; Personal Service Shop; Restaurant; Restaurant Take-Out; Retail Store 1; Retail Store 2;* and *Speciality Food Store.* 

A '•' symbol followed by (\*13) is added to the table under the column 'UGC-MU' in the rows containing *Mixed Use Building*.

- 37. **THAT** Section 7.1 of Comprehensive Zoning By-law 016-2014, as amended, is hereby further amended by modifying the footnotes for Table 7A as follows:
  - (\*1) Not permitted on the *first storey* of a *building* where identified as *Active Frontage* in accordance with Schedule E and not permitted to occupy more than 40% of the *building front wall* on the *main floor* of a *building* where identified as *Active Frontage* in accordance with Schedule E1.

Footnote (\*8) is added as follows:

(\*8) Not permitted to replace an existing non-residential *use* or *building* as a stand alone residential building.

Footnote (\*9) is added as follows:

(\*9) A minimum of 4 square metres per *dwelling unit* of outdoor communal *amenity area* shall be provided at *grade* and/or as a rooftop *amenity area* on the *podium* and shall be maintained and operated by a common entity (such as a condominium corporation). This outdoor communal *amenity area* shall be aggregated into areas of not less than 50 square metres and have a minimum width of 6.0 metres.

Footnote (\*10) is added as follows:

(\*10) A minimum density of 100 units per net hectare and a common underground *parking structure* containing a minimum of 80% of the required parking is required

Footnote (\*11) is added as follows:

(\*11) Where residential and/or non-residential *uses* are located on the *first storey* of an *apartment building* or *mixed use building*, a minimum of one principal *building* entrance to each *dwelling unit* and *use* shall be directly accessible from, and oriented towards, a *public street*.

Footnote (\*12) is added as follows:

(\*12) Only permitted on the *first storey* of a multi-storey *Mixed-use Building* with at least one principal entrance accessible from a *public street*, or in a stand-alone *building* with a maximum *gross floor area* of 500 square metres.

Footnote (\*13) is added as follows:

- (\*13) Where a *mixed use building* will replace an existing non-residential *use* or *building* on the same *lot*, the replacement *building* must contain one or more permitted non-residential *use(s)* with the same or greater *gross floor area* as the existing non-residential *use*.
- 38. **THAT** Section 7.2 of Comprehensive Zoning By-law 016-2014, as amended, is hereby further amended by deleting the columns UGC-MU, Urban Growth Centre Mixed *Use* and UGC-MU-2, Urban Growth Centre Mixed *Use* 2 in Table 7C.
- 39. **THAT** Section 7.2 of Comprehensive Zoning By-law 016-2014, as amended, is hereby further amended by removing the UGC-MU and UGC-MU-2 columns from Table 7C and by adding Table 7C-1 as follows:

TABLE 7C-1

Central Business District – Urban Growth Centre/Major Transit Station Area			
	Zo	nes	
Dogulations	UGC- MU	UGC-MU-2	
Regulations	Urban Growth Centre - Mixed Use	Urban Growth Centre - Mixed <i>Use</i> 2	
Lot Frontage (Minimum)	50.0m	50.0m	
Lot Area (Minimum)	3500m²	3500m <sup>2</sup>	
Lot Coverage (Maximum)	70%	70%	
Floor Space Index			
Minimum	See Density Schedule (*8)	See Density Schedule	
Maximum	See Building Heights Schedule	See Building Heights Schedule	
Setbacks			
Front Yard			
South side of Main Street East			
Minimum	6.0m <b>(*1)</b>	N/A	
Maximum	7.5m <b>(*1)</b>	N/A	
East side of Ontario Street South			
and west side of Thompson Road	6.0m <b>(*2)</b>	N/A	
North	7.5m <b>(*2)</b>	N/A	
Other streets in Active Frontage			
Areas			
Minimum	0.0m <b>(*3)</b>	0.0m <b>(*3)</b>	
Maximum	3.0m <b>(*3)</b>	3.0m <b>(*3)</b>	
All other streets	2.0m <b>(*3)</b>	2.0m <b>(*3)</b>	

Central Business District – Urban Growth Centre/Major Transit Station Area				
	Zones			
De male them a	UGC- MU	UGC-MU-2		
Regulations	Urban Growth Centre - Mixed <i>Use</i>	Urban Growth Centre - Mixed Use 2		
Minimum Maximum	5.0m <b>(*3)</b>	5.0m (*3)		
<i>Interior Side Yard</i> Minimum	1.8m Floors 9 and above: 12.5m	3.0m		
Exterior Side Yard South side of Main Street East Minimum Maximum	6.0m ( <b>*1)</b> 7.5m ( <b>*1)</b>	N/A N/A		
All other streets  Minimum  Maximum	3.0m <b>(*2)</b> 5.5m <b>(*2)</b>	3.0m 5.5m		
Rear Yard Setback  Abutting a Residential Zone  Minimum	7.5m <b>(*4)</b>	12.0m <b>(*4)</b>		
	Floors 1 to 3: 7.5m Floor 4: 10.5m Floor 5: 13.5m Floor 6: 16.5m			
North side of Main Street East between Ontario Street North and Thompson Road North				
Minimum	20.0m <b>(*4)</b> Floors 1 to 6: 20.0m Floor 7: 23.0m Floor 8: 26.0m	N/A		
Building Height	See <i>Height</i> Schedule (*5) (*6) (*7)	See Height Schedule (*5) (*6)		
Tower Controls  Tower Separation	Each tower must be separated a minimum of 25.0 metres from any other			
Tower Floor Plate Area	of one <i>tower</i> to the other, projecting <i>balconies</i> excepted.  Any <i>tower</i> portion of a <i>building</i> between a <i>height</i> of 9 <i>storeys</i> and 15			

Central Business District – Urban Growth Centre/Major Transit Station Area			
	Zones		
Demoletiene	UGC- MU	UGC-MU-2	
Regulations	Urban Growth Centre - Mixed Use	Urban Growth Centre - Mixed <i>Use</i> 2	
	Any <i>tower</i> portion of a <i>building</i> above a <i>height</i> of <i>15</i> storeys must not exceed a <i>floor plate area</i> of 750 square metres or 40 linear metres measured diagonally on the <i>lot</i> .		
Landscaped Open Space % of Lot Area (Minimum)	15%	15%	
Landscape Buffer (Minimum)  Abutting a street line  Abutting a Residential Zone	0.0m 4.5m	0.0m 4.5m	

- 40. **THAT** Section 7.2 of Comprehensive Zoning By-law 016-2014, as amended, is hereby further amended by adding footnotes for Table 7C-1 as follows:
  - (\*1) A minimum *step back* of 10 metres is required above a *height* of 19.5 metres or 6 storeys.
  - (\*2) A minimum *step back* of 3 metres is required above a *height* of 19.5 metres or 6 storeys.
  - (\*3) A minimum *step back* of 1.5 metres is required above a *height of* 13.5 metres or 4 storeys.
  - (\*4) Where *abutting* a residential *zone*, a sun shadow analysis shall be provided.
  - (\*5) Minimum height of a non-residential *first storey* (measured from top-of-slab to top-of-slab) of a *mixed used building* is 4.5 metres.
  - (\*6) Multiple *towers* on the same *lot* shall have a *height* difference of at least 4 *storeys* and 12.0 metres.
  - (\*7) A pedestrian impacts wind study shall be provided for *buildings* greater than 8 storeys or 25.5 metres in *height*.
  - (\*8) "For *Dwelling, Back to Back Townhouse; Dwelling, Multiple;* and *Dwelling Stacked Townhouse* the minimum density shall be 100 units per net hectare".
- 41. **THAT** Section 13.1 of Comprehensive Zoning By-law 016-2014, as amended, is hereby further amended by adding a new Subsection 13.1.1.268 iii. h), as follows:

13.1.1.268	079-2019	C2	*268

1050 BRONTE STREET SOUTH, LEGALLY DESCRIBED AS PART OF LOT 8, CONCESSION 1, FORMER GEOGRAPHIC SURVEY OF TRAFALGAR, TOWN OF MILTON, REGIONAL MUNICIPALITY OF HALTON (MANAMAN CENTRE INC) - FILE Z-04/17

i. Additional Permitted Uses:

Notwithstanding Section 7.1, Table 7B to the contrary, the following uses shall also be permitted:

- a. mixed use buildings
- b. apartment buildings
- ii. Notwithstanding the Zone regulations of Section 7.2, Table 7D to the contrary, the following Zone Regulations shall apply:
  - a) Maximum lot coverage 35%
  - b) Minimum front yard setback for a building oriented along Bronte Street South 3 metres
  - c) Maximum front yard setback for a building oriented along Bronte Street South— 10 metres
  - d) Minimum exterior side yard setback for a building oriented along Louis Saint Laurent Avenue 3 metres
  - e) Maximum exterior side yard setback for a building oriented along Louis Saint Laurent Avenue 10 metres
  - f) Notwithstanding the Gross Floor Area requirements of Table 7D, the following regulations shall apply:
    - i) Maximum Permitted Non-residential Gross Floor Area-7,917 m2
  - g) Maximum building height 6 storeys to a maximum of 25 metres
  - h) Maximum residential density 185 units per hectare
  - i) Minimum landscaped open space 10%
  - i) A landscape buffer abutting a public or private street line shall not be required
  - k) Minimum landscape buffer abutting a residential zone 1.25 metres
- iii. Special Zone Provisions
  - a) Non-residential uses shall only be permitted on the first storey of a multi-storey mixed-use building.
  - b) Maximum length of a main wall shall not exceed 115 metres.
  - c) Notwithstanding Section 5.14.1 to the contrary, the underground parking structure may be located within 1.5 metres of a street line or lot line.
  - d) Notwithstanding Section 5.8.1, Table 5E to the contrary, the parking requirement for an apartment building shall be a minimum of:
    - 1.0 spaces per 1 bedroom dwelling unit
    - 1.0 spaces per 1 bedroom plus den dwelling unit
    - 1.25 spaces per 2 bedroom dwelling unit
    - 1.25 spaces per 2 bedroom plus den dwelling unit
    - plus 0.25 visitor parking spaces per dwelling unit.
  - e) Notwithstanding Section 5.8.1, Table 5E to the contrary, the parking requirement for a mixed use building shall be a minimum of:
    - 1.0 spaces per 1 bedroom dwelling unit
    - 1.0 spaces per 1 bedroom plus den dwelling unit
    - 1.25 spaces per 2 bedroom dwelling unit
    - 1.25 spaces per 2 bedroom plus den dwelling unit
    - PLUS the Greater of 0.25 parking spaces per residential dwelling unit for visitor parking OR 1 parking space per 25 m2 of GFA for the non-residential component in a mixed use

- building.
- f) Shared parking provision Visitor parking associated with a residential use, and client parking associated with a permitted non-residential use, may be provided in any combination of a parking structure and a surface parking area and may be used for any combination of residential and permitted non-residential uses.
- g) Notwithstanding Section 5.1 ix), loading spaces and loading areas may be provided inside of a building;
- h) Section 4.18 iv, v & vii shall not apply.
- i) At grade patios are permitted for retail and restaurant uses facing an arterial road or a driveway.
- j) Notwithstanding Section 4.5, to the contrary, balconies are permitted in all yards.
- k) Notwithstanding Section 4.19.5 (i) (Table 4 H), mixed use buildings shall have the same encroachment permissions as apartment buildings.
- Notwithstanding Section 5.12 (Table 5L), the parking area may be setback 0.0 metres for the shared driveway on the west side of the subject lands that provides access to/from Louis St. Laurent.
- m) Minimum first storey height of a Mixed Use Building, measured from floor to floor shall be 4.0 metres.
- n) Notwithstanding Section 5.10, Table 5I to the contrary, the minimum Bicycle Parking Space requirement for residential dwelling units shall be:
   0.7 spaces per unit of Long Term Parking
   0.06 spaces per unit of Short Term Parking
- o) Notwithstanding Section 5.10, Table 5I to the contrary, the minimum Bicycle Parking Space requirement for non-residential uses shall be 3% of retail vehicle parking requirement.
- p) Notwithstanding Section 5.10, to the contrary, the terms "longterm" bicycle parking space and "short-term" bicycle parking space have the following meaning:
  - a. "long term" bicycle parking spaces are bicycle parking spaces for use by the occupants or tenants of a building and shall be located within a building or structure, a secure area such as a supervised parking lot or enclosure with a secure entrance, or bicycle lockers; and,
  - b. "short-term" bicycle parking spaces are bicycle parking spaces for use by visitors to the building, and shall be located within accessible and highly visible locations near the entrance of a building.
- q) Notwithstanding Section 5.10, Long Term Bicycle parking spaces shall:
  - a. Be located in an area dedicated to bicycle parking only; and
  - b. Not be located within a *dwelling unit*, on a *balcony* or in a general storage locker.
- 42. **THAT** Section 13.2 of Comprehensive Zoning By-law 016-2014, as amended, is hereby further amended by adding (H) Holding Provisions, as follows:
  - "HXA" Shall not be removed until a site plan application has been approved by the Town of Milton including a Sun-Shadow Analysis, a Pedestrian Impacts Wind Study, and an Urban Design Brief, where required.
  - "HXB" Shall not be removed until a Noise and Vibration Study associated with a site plan application for development on lands abutting the CP rail line has been conducted and any pre-construction mitigation measures that are required are completed.

- "HXC" Shall not be removed until a Land Use Compatibility Study associated with a site plan application for development of a sensitive land use within the area of influence of a major facility has been conducted and any pre-construction mitigation measures that are required are completed.
- 43. **THAT** Section 13.2.1 of Comprehensive Zoning By-law 016-2014, as amended, is hereby further amended by adding a the following:

13.2.1.1 <mark>XX</mark>	UGC-MU UGC-MU-2	XXX-2022	H1; H2; H4; H31; H <mark>XA</mark> ; H <mark>XB</mark> ; H <mark>XC</mark> ; H <mark>XD</mark>	Date 2022
Lands identified as Milton GO MTSA/Downtown Milton UGC on Schedule A of this By-Law				
For lands zoned UGC-MU or UGC-MU-2 and subject to one or more of the holding zones listed above, the only uses permitted prior to the lifting of the Holding provisions are as follows:  a) legally established existing uses; b) uses permitted in the UGC-MU-2 zone.				

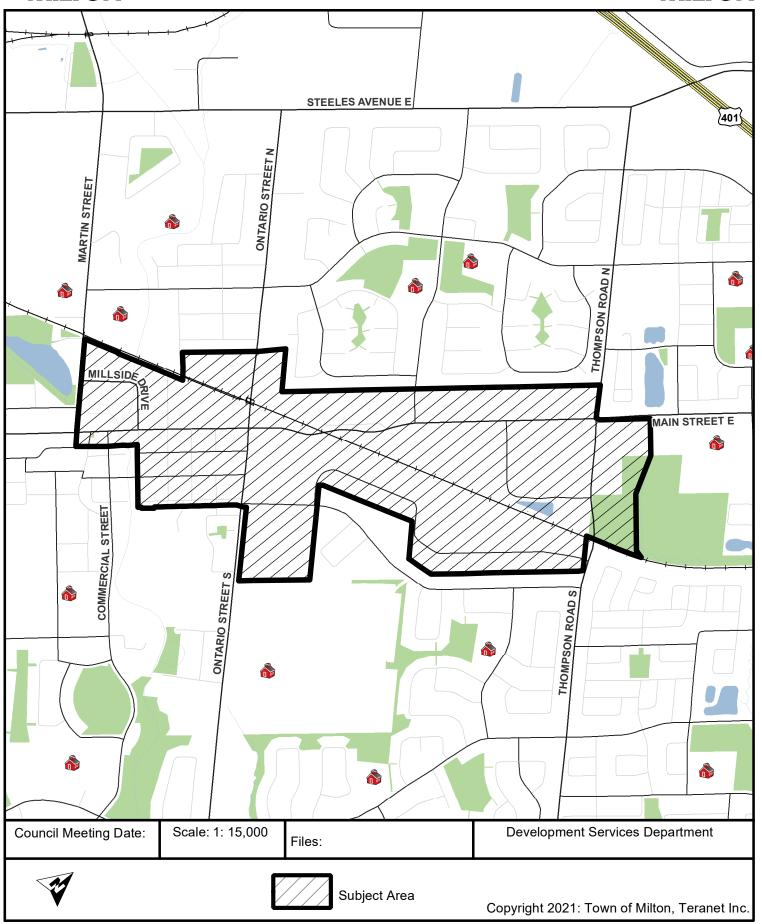
41. THAT pursuant to Section 34(21) of the *Planning Act*, R.S.O. 1990, c. P.13, as amended, this by-law comes into effect the day after the last day for filing a notice of appeal, following enactment of Official Plan Amendment XX and, if no appeal is filed pursuant to Subsection 34(19) of the *Planning Act*, as amended. Where one or more appeals have been filed under Subsection 34(19) of the said Act, as amended, this Zoning By-law Amendment comes into effect when all such appeals have been withdrawn or finally disposed of in accordance with the direction of the Local Planning Appeal Tribunal.

PASSED IN OPEN COUNCIL ON	, 2022
	Mayor
	Gordon A. Krantz
	Deputy Clerk
	Deputy Clerk Meaghen Reid



# FIGURE 1 LOCATION MAP



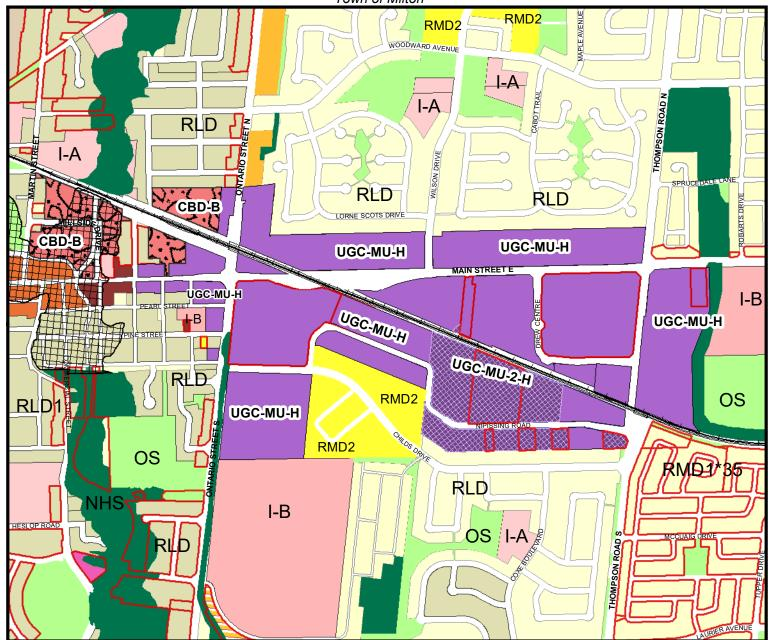


## SCHEDULE A TO BY-LAW No. -2022

## TOWN OF MILTON

Milton GO MTSA/Downtown Milton UGC Lands

Town of Milton



THIS IS SCHEDULE A
TO BY-LAW NO.\_\_\_\_\_ PASSED
THIS \_\_ DAY OF \_\_\_\_\_, 2022.

MAYOR - Gordon A. Krantz

CLERK- Meaghen Reid



CBD-B - Central Business District Secondary Commercial Zone



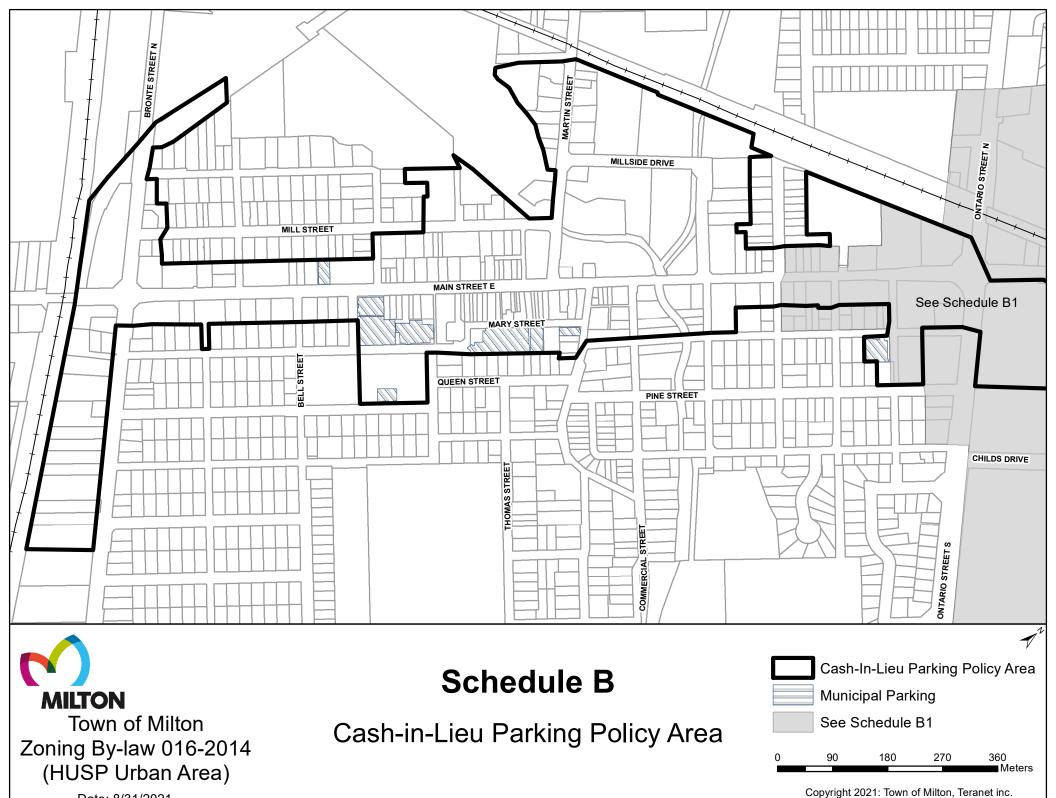
UGC-MU-H - Urban Growth Centre Mixed Use Zone with Holding Provision



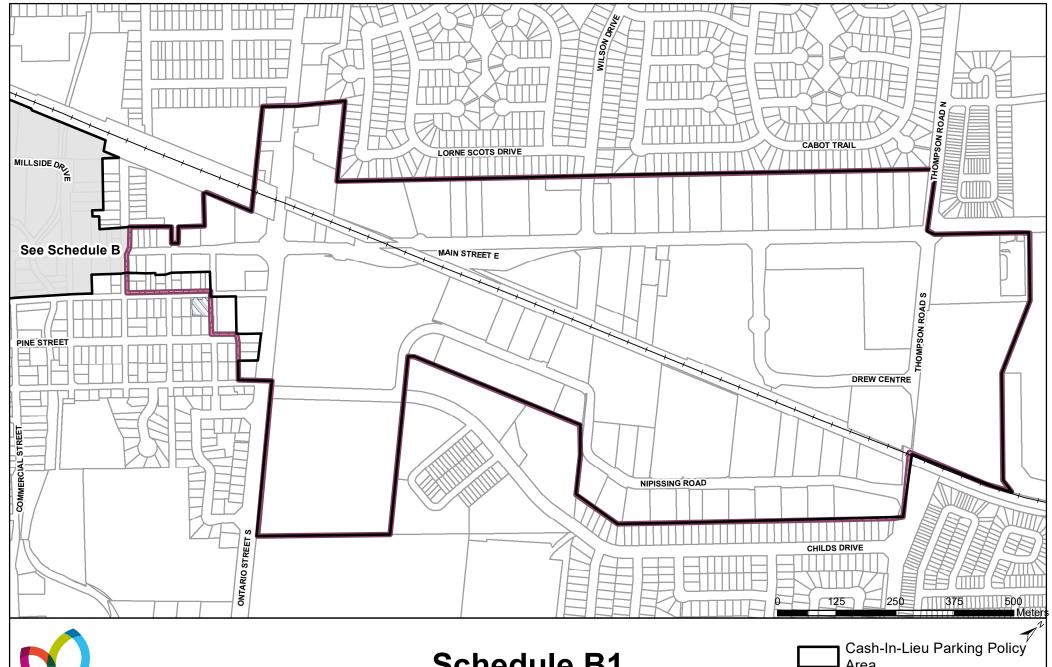
UGC-MU-2-H - Urban Growth Centre Mixed Use 2 Zone with Holding Provision



Milton GO MTSA/Downtown Milton UGC



Date: 8/31/2021





Town of Milton Zoning By-law 016-2014 (HUSP Urban Area)

# **Schedule B1**

Cash-in-Lieu Parking Policy Area Milton GO MTSA/Downtown Milton UGC

Area Milton GO MTSA/Downtown Milton UGC See Schedule B Municipal Parking

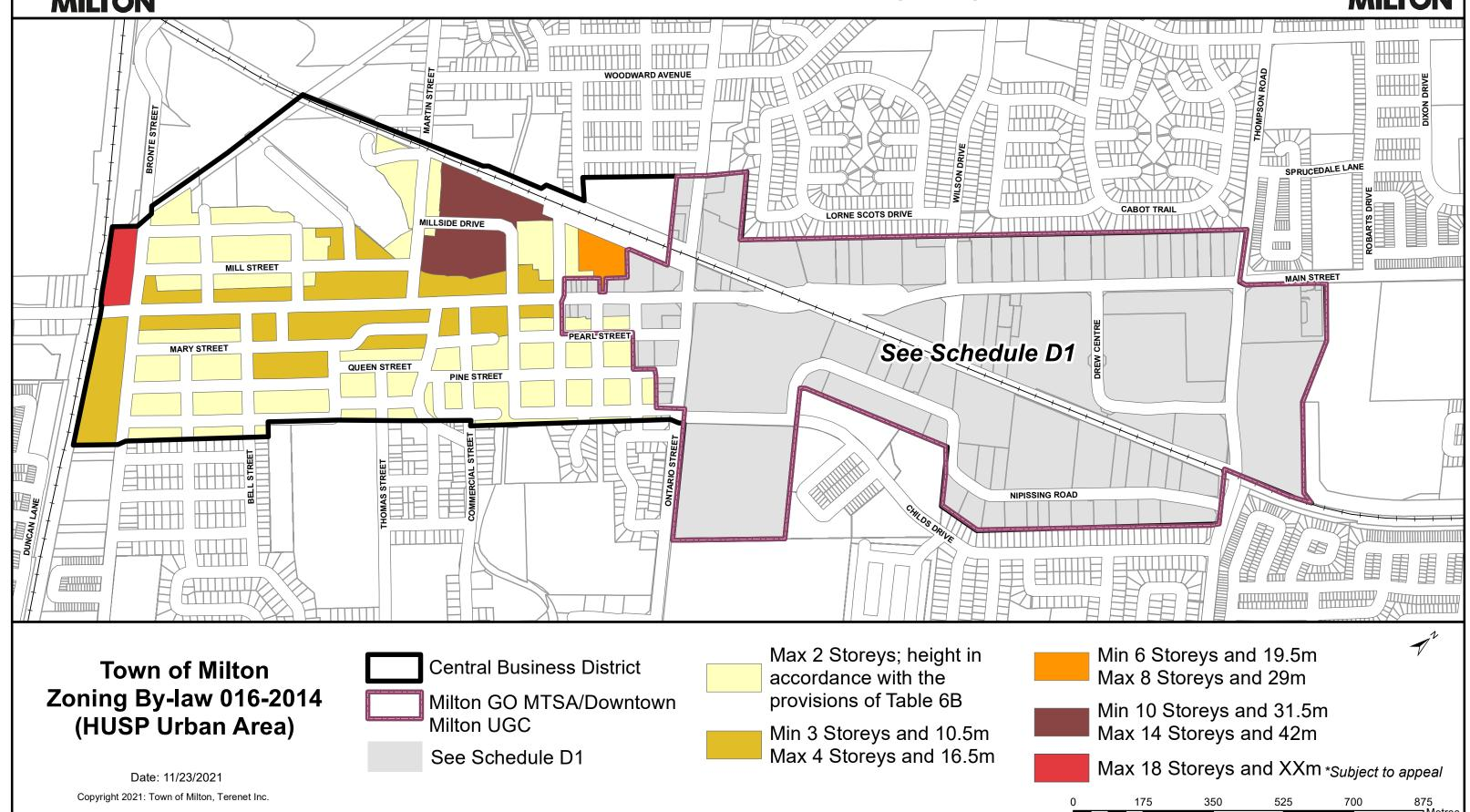
Date: 11/17/2021

Copyright 2021: Town of Milton, Teranet inc.



# SCHEDULE D Central Business District - Building Heights

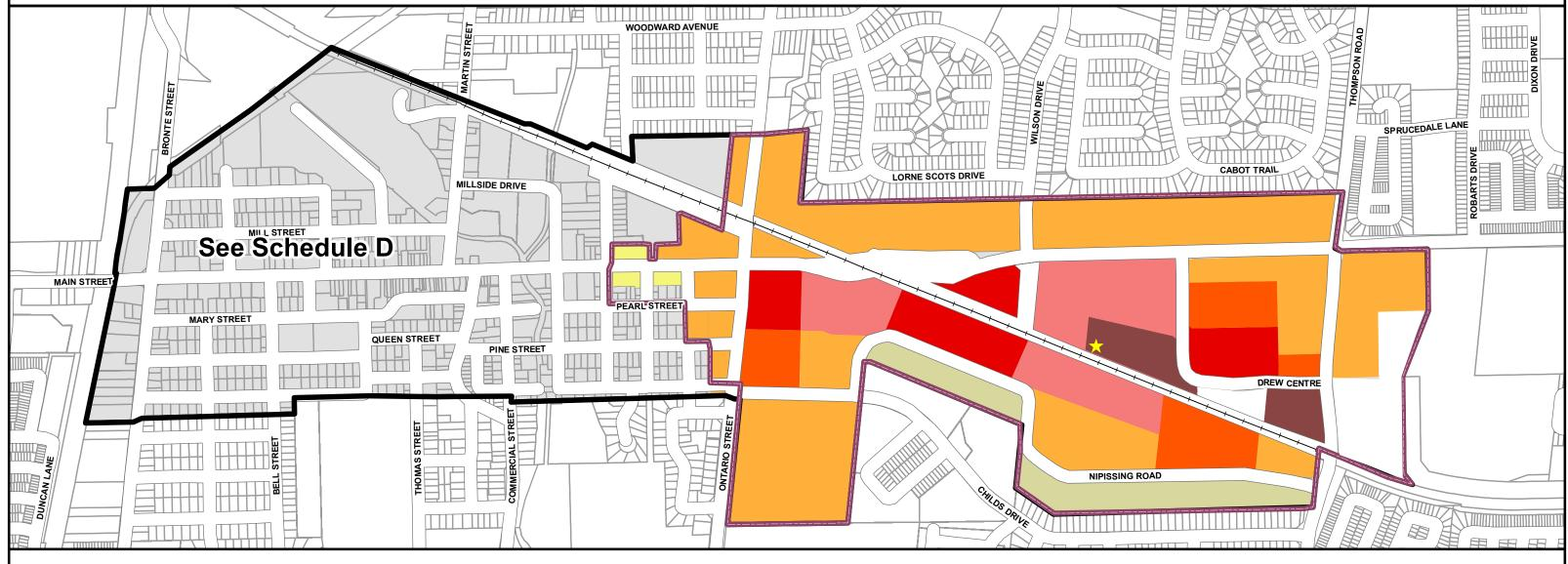






# SCHEDULE D1 Central Business District - Building Heights

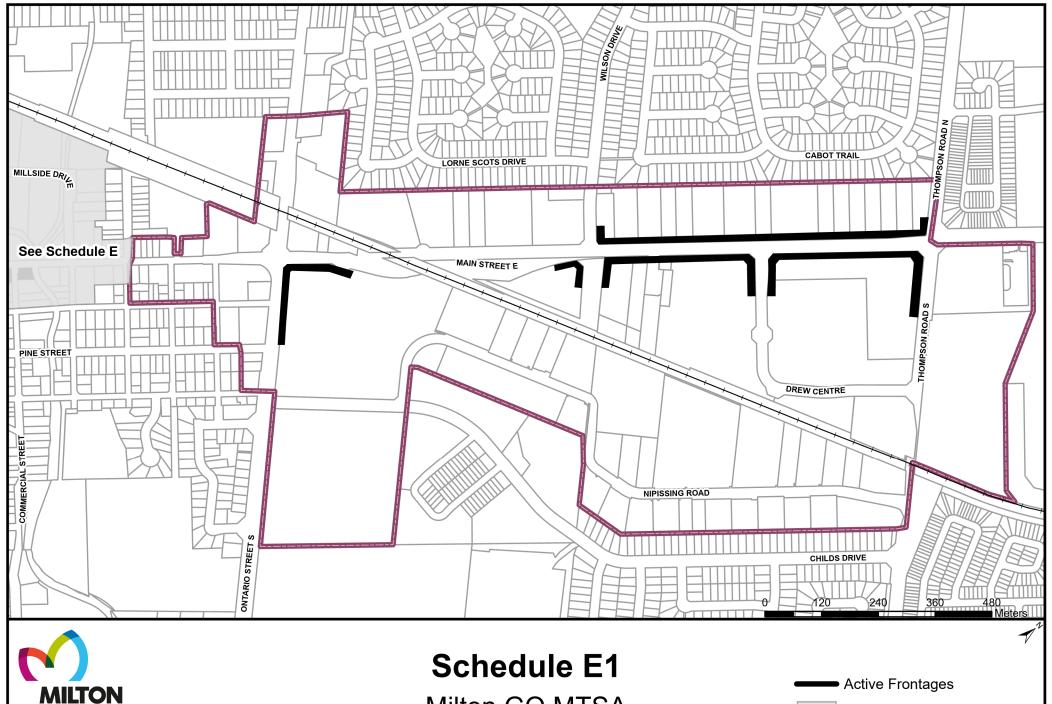




# Town of Milton Zoning By-law 016-2014 (HUSP Urban Area)

Date: 11/23/2021 Copyright 2021: Town of Milton, Terenet Inc.

 <b>Maximum Heights</b>	Maximum Density		,1
4 Storeys and 14m	2.0 FSI	,	
6 Storeys and 20m	3.0 FSI	Cantral Duaineas District	
8 Storeys and 26m	4.0 FSI	Central Business District	
15 Storeys and 47m	5.0 FSI	Milton GO MTSA/Downtown Milton UGC	
23 Storeys and 72m	5.0 FSI	See Schedule D	
27 Storeys and 84m	6.0 FSI	Gee Genedale D	
31 Storeys and 95m	6.0 FSI		
★ 33 Storeys and 101m	6.0 FSI	0 175 350 525 700 875	:S





Town of Milton Zoning By-law 016-2014 (HUSP Urban Area)

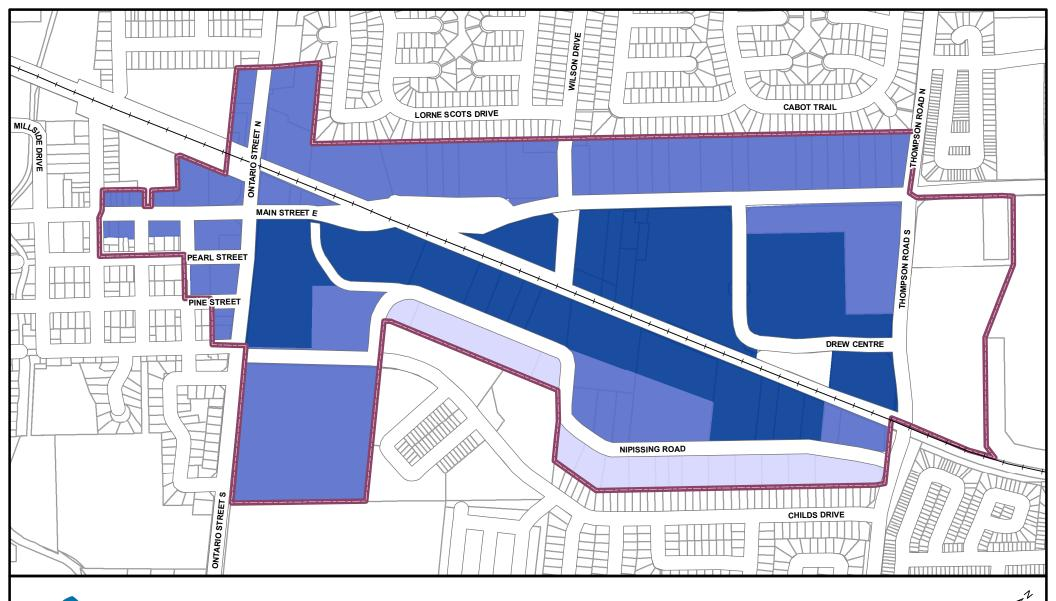
Date: 1/11/2022

Milton GO MTSA **Active Frontage Areas** 

See Schedule E

Milton GO MTSA/Downtown Milton UGC

Copyright 2021: Town of Milton, Teranet inc.



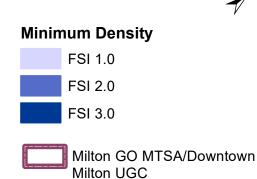


Town of Milton Zoning By-law 016-2014 (HUSP Urban Area)

Date: 8/31/2021

# Schedule G

Milton GO MTSA Minimum Block Level Densities'





September 15, 2021

Legislative & Planning Services Department Planning Services 1151 Bronte Road Oakville ON L6M 3L1

David Twigg Senior Planner, Planning Policy & Urban Design Town of Milton 150 Mary Street Milton, ON L9T 6Z5

BY E-MAIL

Dear David Twigg:

RE: Milton GO MTSA -

**Draft Official Plan Amendment** 

Regional staff have received the Draft Official Plan Amendment (OPA) for the Milton GO MTSA dated August 30, 2021. The Draft OPA is intended to update the Town's Official Plan to implement the findings of the Milton Mobility Hub Study in conformity with Regional Official Plan Amendment No. 48 (ROPA 48), and related Provincial Plans and policies. As noted in Town report DS-026-21 ("Mobility Hub Directions Report") the Draft OPA advances short-term implementation measures in support of an anticipated future area-specific planning process to be introduced in 2022.

The Draft OPA incorporates a number of amendments to achieve partial conformity to ROPA 48. While ROPA 48 has not been approved by the Minister of Municipal Affairs and Housing, staff support the Town in its efforts for bringing forward specific changes at this time.

It is recommended the following comments be addressed prior to adoption, including some related to implementation of ROPA 48, as described in further detail below.

### **Growth Plan Conformity**

1. The Draft OPA does not conform to the Section 2.2.3 of the Growth Plan.

Regional staff note that draft policies 2.1.4.7 and 3.5.1.2c) identify "availability of appropriate infrastructure" as a conditional criterion for the achievement of the Province's required development density for Urban Growth Centres. The current wording does not appear to conform to Section 2.2.3 of the Growth Plan, which requires that the Downtown Milton Urban Growth Centre be planned to achieve a combined density of 200 persons and jobs per hectare by the year 2031 without qualification tied to servicing capacity. Regional staff suggest that this criterion be removed and constraints related to required infrastructure be addressed in a separate policy.

**Regional Municipality of Halton** 

HEAD OFFICE: 1151 Bronte Rd, Oakville, ON L6M 3L1 905-825-6000 | Toll free: 1-866-442-5866





### **Development Criteria and Monitoring for Overall Proportion of Residents and Jobs**

# 2. The Draft OPA Does Not Identify How Table 2b Targets Will Be Monitored and Achieved

Under Table 2b, adopted ROPA 48 sets out specific targets for development density and general targets for the overall proportion of residents and jobs to be planned for and achieved over the long-term in certain Strategic Growth Areas (SGAs), including the Milton GO UGC/MTSA. The OPA acknowledges the general target of ~80% residents and ~20% jobs for the Milton GO UGC/MTSA. There are, however few policies or development criteria that support achieving this general proportion over the long-term.

The Town Plan should also reflect the requirement in adopted ROPA 48 that progress toward achieving the targets in Table 2b be monitored on a regular basis in conjunction with the Region, for example, as part of a review of the Town's Plan or a review of the Milton GO UGC/MTSA Area-Specific Plan. The Town's preference may be to address these conformity concerns related to development criteria and monitoring through Area Specific Plans and we look forward to working with Town staff on these matters.

## Inclusionary Zoning

## 3. The Draft OPA Does Not Comprehensively Address Inclusionary Zoning

ROP 81.2(4), as adopted by ROPA 48, builds upon existing requirements made under ROP 77(5) to support Local Municipal planning within Strategic Growth Areas to advance Regional, Provincial, and Local objectives, including the creation of affordable housing through inclusionary zoning as part of Area Specific Plans. The Draft OPA identifies the possible application of inclusionary zoning in protected MTSAs, however it appears that inclusionary zoning has been identified as a program or incentive for supporting intensification. The Town Plan should also identify the requirement that an assessment report be completed in accordance with the *Planning Act*. Regional staff suggest that inclusionary zoning and the requirement to complete an assessment report be addressed in an additional policy.

Regional staff note that Town report DS-026-21 identifies a broad work plan in which the Area Specific Plan work would be introduced in 2022 and inclusionary zoning in 2023. This work plan sequence appears to be inconsistent with ROP 81.2(4)i), as adopted by ROPA 48, which requires an assessment report to be completed as part of Area Specific Plans for MTSAs in order to determine potential inclusionary zoning policies. This sequencing would preclude the opportunity for Town officials to evaluate the potential implementation of inclusionary zoning prior to the initiation of redevelopment within the MTSA. Regional staff request clarification on the Town's work plan for completion of the assessment report and look forward to further opportunities to collaborate on plans, which advance the supply of affordable housing units in the Town of Milton.

#### Allendale Campus

# 4. Proposed Height Restrictions May Compromise Delivery of New Affordable Housing Opportunities for the Allendale Campus

In order to increase the supply of affordable housing units, and in recognition of the strategic location of the site in the Milton UGC, Regional Council has an approved Master Plan that supports further growth and intensification for the Allendale Campus. The Master Plan

benefitted from collaborative support from Town staff and envisions the development of a series of mixed use buildings up to 12 storeys.

The Draft OPA appears to limit height for development on the Allendale campus to six to eight storeys. This is significantly less than what was envisioned through the master plan and will ultimately have a financial impact on the Region in its efforts to maximize opportunities for growth and delivery of new affordable units. While the OPA appears to permit some additional height when a significant proportion of assisted or affordable housing is proposed, the OPA does not provide clarity on what circumstances may justify additional height. In this regard, it is requested that the Draft OPA be updated to either reflect the heights identified in the Master Plan, or specify favourable criteria that will enable outcomes that support an expedited delivery of required affordable housing units to support local residents in need of shelter and achieve broader planning objectives shared by both the Town and Region.

Through future planning applications for this site, Halton Region will demonstrate that criteria under draft policy 3.5.3.21, such as sun shadowing, transition, setbacks etc., have been addressed prior to redevelopment. Regional staff believe it would be consistent with the Town's established principles to permit greater height at the Allendale Campus and look forward to continuing to implement the Master Plan in partnership with Town staff.

I trust that this information is of assistance. Regional staff remain committed to supporting the Town in advancing the OPA for this important growth area. If you have any questions regarding the comments above, please do not hesitate to contact me.

Sincerely,

Matt McCallum

Intermediate Planner, Planning Policy

matt.mccallum@halton.ca

cc (e-mail):

Andy Scott, Director Strategic Initiatives & Business Development, Town of

IVIIIIO

Curt Benson, Director of Planning Services and Chief Planning Official, Halton

Region

Dan Tovey, Manager Planning Policy, Halton Region

Sarah Phillips, Acting Manager Housing Action Team, Halton Region

Steve Burke, Senior Planner, Halton Region



Town of Milton 150 Mary Street Milton, ON L9T 6Z5

T 905-878-7252 www.milton.ca

October 15, 2021

Matt McCallum, Intermediate Planner, Planning Policy Legislative & Planning Services Department Planning Services 1151 Bronte Road Oakville ON L6M 3L1 matt.mccallum@halton.ca

Dear Matt,

# Milton Mobility Hub: Central Business District, Milton GO Major Transit Station Area & Downtown Milton Urban Growth Centre

Thank you for your letter dated September 15, 2021, providing Regional staff comments on the Draft Official Plan Amendment (Town File #: LOPA 17/21), in connection with the above. We look forward to working with Regional staff to address the comments raised prior to adoption of the Official Plan Amendment.

The purpose of this letter is to provide an initial response to the conformity issues raised in your letter and to confirm the Town staff position in relation to the Allendale campus, as discussed at our meeting on October 4, 2021.

Growth Plan Conformity - Section 2.3.3 of the Growth Plan

The reference to "the availability of appropriate *infrastructure*" is not an amendment. The current wording forms part of OPA 31 (The Town of Milton Growth Plan conformity exercise), as approved and modified by the Region. The provision of appropriate infrastructure will be addressed in the medium-term initiative as part of an Area Specific Plan.

Development Criteria and Monitoring for Overall Proportion of Residents and Jobs - Table 2b Targets

The MTSA/UGC has an overall target population of approximately 22,000 people. Applying an 80/20 split between residents and jobs presents a target of 4,400 jobs. It is estimated that there are approximately 5,800 jobs existing in the area. The draft OPA includes policies that seek to ensure that a similar number of jobs as existing are retained through redevelopment.

Town staff look forward to working with Regional staff to address conformity concerns related to development criteria and monitoring through an Area Specific Plan.

#### Inclusionary Zoning

Further clarification of the conformity issue is required. The draft OPA reflects the wording of Section 79.3 (7.2), as adopted by ROPA 48. The completion of an assessment report is a statutory requirement of the Act and a mandatory requirement of the Regional Official Plan. The Town would complete an initial assessment report before the adoption of policies authorizing the inclusion of affordable housing units within buildings or projects containing other residential

units; and providing for the affordable housing units to be maintained as affordable housing units over time.

Town Staff acknowledge that an Area Specific Plan will need to establish Affordable Housing targets and inclusionary zoning policies in accordance with the applicable policies of the Regional Official Plan, as modified by ROPA 48.

#### Allendale Campus

Town staff are committed to working with the Region's staff to facilitate the delivery of affordable housing as part of phased redevelopment of the Allendale Campus.

The Region's Ontario Street Property Master Plan preceded the Town's Milton Mobility Hub Study. The consultant study team were instructed to take the Master Plan into account.

Regional staff were closely involved throughout all aspects of the study. Regional staff were actively engaged as members of the Technical Advisory Committee and staff from various services provided valued inputs to the Study, especially the Community Facilities Study.

The Study area was divided into Primary, Secondary and Tertiary zones. The Allendale Campus is located within the Secondary Zone. The Secondary Zone offers significant opportunities for transit oriented development at a mid-rise scale (5 to 8 storeys) and the development of direct and safe walking and cycling connections to the GO Station. This zone provides a transition between the higher density Primary and lower density Tertiary Zones. The Primary Zone is bounded by Main Street East, Ontario Street, Childs Drive, Nipissing Road and Thompson Road. It offers the greatest opportunities for intensification, mix of uses and improved pedestrian and multimodal connectivity. The tallest buildings (greater than 8 storeys) and greatest mix of uses will be located within this zone.

Built form testing conducted through the Study concluded that the policy context, Guiding Principles, and direction received from the public engagement activities can be best satisfied if street related mid-rise or podium buildings are the primary form of intensification with tall buildings reserved for key locations around the station and along the rail corridor.

The following three basic principles have been consistently communicated to Council and the public and have received widespread support:

- 1. A predominantly mid-rise character and appearance along the arterial roads;
- 2. Taller buildings focussed around the station and alongside the rail corridor; and,
- 3. Lower rise buildings transitioning down to surrounding neighbourhoods.

In addition to the Allendale site, three other properties have sought to have the draft proposed height limits increased from 8 stories to permit taller buildings. Increasing the draft as of right height limits from 8 stories, contrary to the three basic principle outlined above, would compromise the integrity of the Milton Mobility Hub Study and undermine public confidence in its findings.

However, Town staff consider that additional height and density would be justified in the public interest if it is strictly tied to the delivery of affordable housing. Town staff look forward to working with Regional staff to further develop the criteria for a height exceptions policy. As discussed, the height and density exception policy in the draft OPA may be read in conjunction with the bonussing provisions in the current OP and implemented through Section 37 of the Planning Act prior to September, 2022.

Please let us know how you would like to proceed and if you have any further information you are able to share.

**Best Regards** 

David Twigg, MRTPI, MCIP, RPP Senior Planner, Planning Policy and Urban Design

cc.(e-mail) Andy Scott, Director Strategic Initiatives & Business Development, Town of Milton

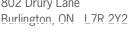
Curt Benson, Director of Planning Services and Chief Planning Official, Halton Region

Dan Tovey, Manager Planning Policy, Halton Region

Sarah Phillips, Acting Manager Housing Action Team, Halton Region

Steve Burke, Senior Planner, Halton Region

Jill Hogan, Director of Planning Policy and Urban Design, Town of Milton Barb Koopmans, Commissioner Development Services, Town of Milton



905-632-6300



November 5, 2021

David Twigg Senior Planner, Policy Town of Milton 150 Mary Street Milton, ON L9T 6Z5

Dear David:

RE: Amendment to the Town of Milton Official Plan and Zoning By-law 016-2014

Milton Mobility Hub - Central Business District, Milton GO Major Transit Station Area and

Downtown Milton Urban Growth Centre Your File No.: Z-18/21 & LOPA-07/21

Thank you for the opportunity to provide comments on the Town-initiated Official Plan and Zoning By-law Amendments to the Town's Official Plan and the Town's Zoning By-law 016-2014.

It is understood that the purpose of these amendments is to incorporate revisions to various sections of the Town's Official Plan to ensure the Town's planning policy framework with respect to the Central Business District, Milton GO Major Transit Station Area (MTSA) and Downtown Milton Urban Growth Centre are aligned with Provincial and Regional policies and legislation; and, implement the recommendations from the Milton Mobility Hub Study for land use, building heights and densities, parking and built form performance standards.

As indicated by the Board in its comments to the Town during the Milton Major Transit Station Area & Mobility Hub Study, and mentioned in the Final Report, May 2020, The Board has requested one 527-pupil place elementary school as a strata development within the MTSA. However, as housing trends change, so do school accommodation requirements. The Board continually reviews student projections and school accommodation needs against frequently changing trends to better assess the community's needs. As such, the Board is happy to discuss all forms of school accommodation requirements for the Milton GO Major Transit Station Area.

#### **Draft Official Plan Amendment**

It is understood that the effect of the Official Plan Amendment will be to update certain policies and schedules of the Official Plan to:

- 1. Identify the Milton GO protected MTSA as a Strategic Growth Area with detailed boundaries;
- 2. Prescribe minimum development densities for the subject lands;
- 3. Modify certain matters relating to the consideration of building densities and heights, including revised maximum building heights;
- 4. Update the land use provisions, including matters relating to land use compatibility and employment lands;
- 5. Modify the proposed open space, linkages and nodes within the MTSA;
- 6. Revise the urban design and built form criteria, consistent with the Town's urban design guidelines.
- 7. Update the policy direction for reduced parking standards and parking design; and,
- 8. Update key defined terms.



Based on the review of this amendment, the following comments are provided.

Text change #7 states that the "Community Planning Permit System" will be added to subsection 2.1.6.5 j). It is understood that this amendment is in conformity with the Regional Official Plan (ROPA 48). The Board would like clarification from the Town regarding this permit system and its applicability to the Milton Major Transit Station Area.

Text change #8 states that "Subsection 2.6.3.1 d) is replaced by the following: 'require the prioritization of projects with a transit component, in order for the proportion of trips taken by transit to reach a target of 20% of all trips by 2031;". The Board would like to ensure that policy is introduced as part of this amendment that also prioritizes projects with a school component. This will ensure that the Board can work with the Town, Metrolinx, developers, and the Ministry of Education to secure funding and deliver a school in the community when the need for a school arises without significant delay.

Text change #12 states that "Tall building tower design and siting should maximize sunlight penetration and views between buildings, includes views of the sky, and minimize shadows cast on private rear yards, the public realm and parks." School sites also provide open space through hard and soft play areas, which children use during the school day, and passive community uses after hours, where feasible. The Board would like to ensure that the policy specific to shadowing includes school buildings, school open spaces and play areas. Shadowing from tall buildings and siting is to be minimized wherever possible.

Text change #20 states that "Opportunities for lot consolidation and co-ordinated redevelopment of adjacent lots shall be encouraged to facilitate efficiencies including shared access, parking, amenity space and the *Open Space Linkages* shown on Schedule C.7.B.CBD;". The Board is supportive of policy language that promotes the exploration of opportunities for partnerships and shared uses with the Town and other public agencies to ensure efficiencies are achieved.

Text change #28 states that "A network of Major and Minor Linkages as described in 3.5.3.38 to 3.5.3.39 and shown on Schedule C.7.B.CBD shall be created. This network will provide *active transportation* connections from the Milton GO Station to the wider community and to improve linkages through the MTSA." The Board is supportive of this initiative and encourages all forms of active transportation within the community.

Text change #32 states that "A holding provision (H) may be implemented through the Zoning By-law amendment in order to place a hold on the proposed development until: ...b) municipal services are adequate and available;". The Board like to ensure that the holding provision also places a hold on proposed development until school accommodation needs are adequate and available to the satisfaction of the school boards. This provision will enable HCDSB to work with the Town, Metrolinx, developers, and the Ministry of Education to ensure that school accommodation needs are adequately provided in a timely manner for students in the new community, without placing significant accommodation pressures in surrounding existing schools.

Text changes 48 and 51 relate to block densities and the Floor Space Index (FSI). The Board requests that school sites be exempt from counting towards block densities and FSI requirements.

#### **Draft Zoning By-law Amendment**

Based on the review of the amendment to the Town of Milton's Comprehensive Zoning By-law 016-2014, as amended, the following comments are provided.



The proposed definition of Block Level Density(ies) states, "Means the densities, represented by floor space index (FSI), which are typically achieved by various forms of building type on a block. The block-level densities are an average of the FSI values on individual lots or land parcels within each block." The Board requests that school sites be exempt from block-level density calculations.

The proposed definition of Floor Space Index (FSI) "Means the ratio of the gross floor area of all above grade buildings or structures, including parking structures, to lot area." The Board requests that school sites be exempt from Floor Space Index (FSI) requirements.

The definition for Mixed-Use Building in Section 3 of the zoning by-law is proposed to be amended to state, "...a building which contains both residential dwelling units and non-residential (i.e. commercial, retail, office) uses; and where the uses are separated horizontally and vertically. An apartment building, a dwelling, live-work unit, and a building with only dwelling units are not mixed-use buildings." The Board would like to ensure that the definition includes institutional uses such as schools to support the creation of an elementary school as part of a mixed-use building if and when required by the Board.

Table 5F (Minimal Off-Street Parking Requirements) under Section 5.8.2 i) "Non-Residential Parking Requirements," is proposed to be amended by requiring UGC-MU Zones to provide 0.8 parking spaces per dwelling unit PLUS, the greater of 0.2 parking spaces per residential dwelling unit for visitor parking or one parking space per 30 m² of gross floor area for permitted non-residential uses in a mixed-use building. The Board would like to ensure that where there is a school provided in a mixed-use zone (i.e. UGC-MU) in the Milton GO MTSA, that the Town's proposed parking requirements for school uses allows for proper school operations with dedicated school parking during normal school hours, while also allowing for community parking use outside normal school hours.

Based on the current Zoning By-law, Table 7A under Section 7.1, the following school-related uses are permitted in the UGC-MU zone:

- Day Care Centre
- Elementary School
- School, Adult Education

The proposed Zoning By-law Amendment also seeks to add "School, Secondary" to the list of Non-Residential Uses under the Permitted Uses column for the UGC-MU zone. The Board supports the inclusion of all school instructional panels in the mixed-use zone within the Milton GO MTSA.

#### **General Comments**

In addition to the specific comments provided in the previous section concerning specific text changes in the official plan and zoning by-law, the following general comments are provided.

- Housing affordability in the Greater Toronto Hamilton Area and market preferences may impact student enrolment. The Board will continue to monitor trends and student yields to determine accommodation requirements.
- While the Board has requested that a 527-pupil place elementary school is required as a strata
  development, the Board would like to ensure that in the event that a standalone school building is
  required, the Board has the option to pursue a school site of 6-acres in size based on current Board
  Policy IV-06 School Sites and Facilities Criteria, or a reasonable reduction in site size where there are



opportunities for efficiencies and synergies, such as but not limited to, co-location with parks, child care facilities, and other municipal or publicly owned facilities. The Board is willing to work with the Town, Metrolinx, and the development community to ensure that the Board's school accommodation needs are adequately provided in the Milton GO MTSA lands to support the creation of a complete community with a walkable neighbourhood school.

- The Board is very supportive in reviewing joint-use opportunities with the Town of Milton and would be amenable to any co-building opportunities or shared use opportunities.
  - The Board advocates having school sites adjacent to parkland to create school-park campuses that develop facility partnerships to improve educational opportunities for youths.
  - The Board supports the creation of Community Use hubs and would like to participate in any future discussions to explore possible cooperative and collaborative partnerships to share facilities to benefit school boards, students, and the community.
- The Board generally supports policies that promote active transportation in communities to support healthy and active lifestyles from a young age. This includes public realm improvements that create a safe and accessible route for children to travel to/from school.

Additional comments will be provided in future planning processes (e.g. tertiary planning) for the Milton GO Major Transit Station Area. We look forward to collaborating on this project and making ourselves available to discuss the above comments at your convenience.

If you have any questions regarding the aforementioned, please contact the undersigned.

Yours truly,

Dhilan Gunasekara Planning Officer

cc:

- A. Lofts, Superintendent of Business Services and Treasurer of the Board
- R. Merrick. Superintendent of Facility Management Services
- B. Vidovic, Senior Manager of Planning Services, Planning Services
- K. Panzer, Planning Officer, Planning Services
- M. D'Aguiar, Halton District School Board
- D. Stojc, Conseil scolaire Viamonde



October 1, 2021 VIA EMAIL

Town of Milton
Planning & Development Department
150 Mary Street
Milton, ON L9T 6Z5

Attention: David Twigg, MCIP, RPP

Senior Planner, Policy and Urban Design

Re: Comment Letter

Milton Mobility Hub Public Meeting: Proposed Official Plan and Zoning By-law Amendment

BHB Developments 821 Main Street East

Dear Mr. Twigg,

On behalf of BHB Developments, we are pleased provide comments on the proposed Official Plan and Zoning By-law Amendments to implement the recommendations of the Milton Mobility Hub Study. First, we would like to commend staff for the work done to date and are generally writing in support of the proposed Official Plan and Zoning By-law Amendment in relation to BHB Developments' property at 821 Main Street East (*Attachment 1- Aerial Photo*).

We agree with the 8-storey building height and setbacks proposed for the 821 Main Street East as it will allow for a mid-rise built form that provides an appropriate transition to the neighbouring low density residential properties to the north through the creation of a 45 degree angular plan. The alternative parking rates proposed are appropriate for an Urban Growth Centre and will promote the use of alternative modes of transportation, given the number of services and amenities located within walking distance. One item we recommend staff revisit is the maximum density proposed for the 8-storey built form. Currently a maximum FSI of 3.0 is proposed for 821 Main Street East, which in our opinion does not correlate with the maximum 8-storey building height (*Attachment 2 – Proposed Official Plan Amendment Heights and Density Schedule*).

As shown on *Attachment 3- Concept Plan*, we have prepared a concept plan which applies the applicable regulations of the proposed Milton Mobility Hub Zoning By-law and urban design guidelines save for the maximum density. Utilizing these regulations and principles, we are able to achieve an FSI of 3.8 for an 8-



storey building at 821 Main Street East. Therefore, given that the applicable design regulations pertaining to lot coverage, height, setbacks and stepbacks can be met, we are requesting that the maximum density in the proposed Milton Mobility Hub Official Plan Amendment and Zoning By-law Amendment for 821 Main Street East be increased to 4.0 FSI. This is consistent with the maximum height and densities proposed for Palermo Village in the Livable Oakville Plan (Attachment 4- Livable Oakville Excerpt).

We understand that the provision of a public road along the property line of the properties on the north side of Main Street East (including 821 Main Street East) will be introduced through a Secondary Plan in 2022. While we understand that the proposed Official Plan and Zoning By-law Amendment do not address future public roads at this stage, we would like to raise our concerns at this time. Our main concerns relate to timing and the land dedication process for this future public road. Will each landowner be required to apply for a Draft Plan of Subdivision to dedicate the land for road to the Town? If that's the case, what happens if landowners chose not to redevelop their property and the road is provided in a piecemeal fashion, providing limited connectivity? Will those dedicated right-of-ways remain vacant with the Town needing to access the properties to maintain them? We agree that shared rear access should be provided to these properties, however, are of the opinion that it should be done via a private road with an easement for mutual access. This will allow landowners to provide the infrastructure necessary to create the private road with dead ends to properties that have not yet redeveloped. This provides future residents with the ability to utilize this road network in advance of all the properties redeveloping. Property owners will benefit from a private road as it allows them to extend their underground parking facilities beneath the road which is not permitted with a public road. Further, developing a private access road will minimize the noise and traffic concerns relating to the creation of a public road.

Thank you for the opportunity to provide comments. Please feel free to contact us should you have any questions or require any further information.

Sincerely yours,

KORSIAK URBAN PLANNING

Terry Korsiak, MA, RPP

Alison Bucking, BES, RPP



Encl.

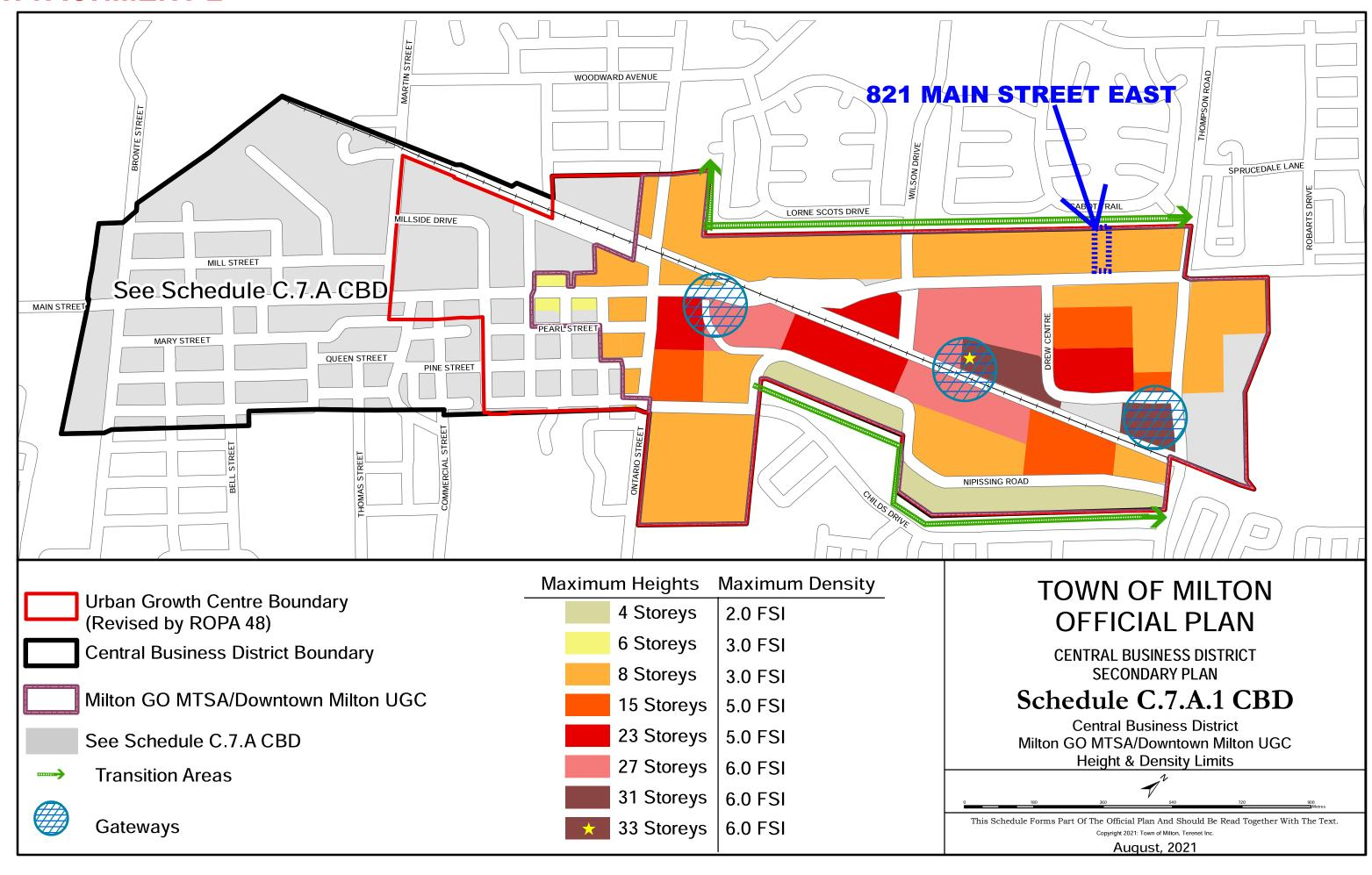
Copy: Jill Hogan, Director - Planning Policy and Urban Design

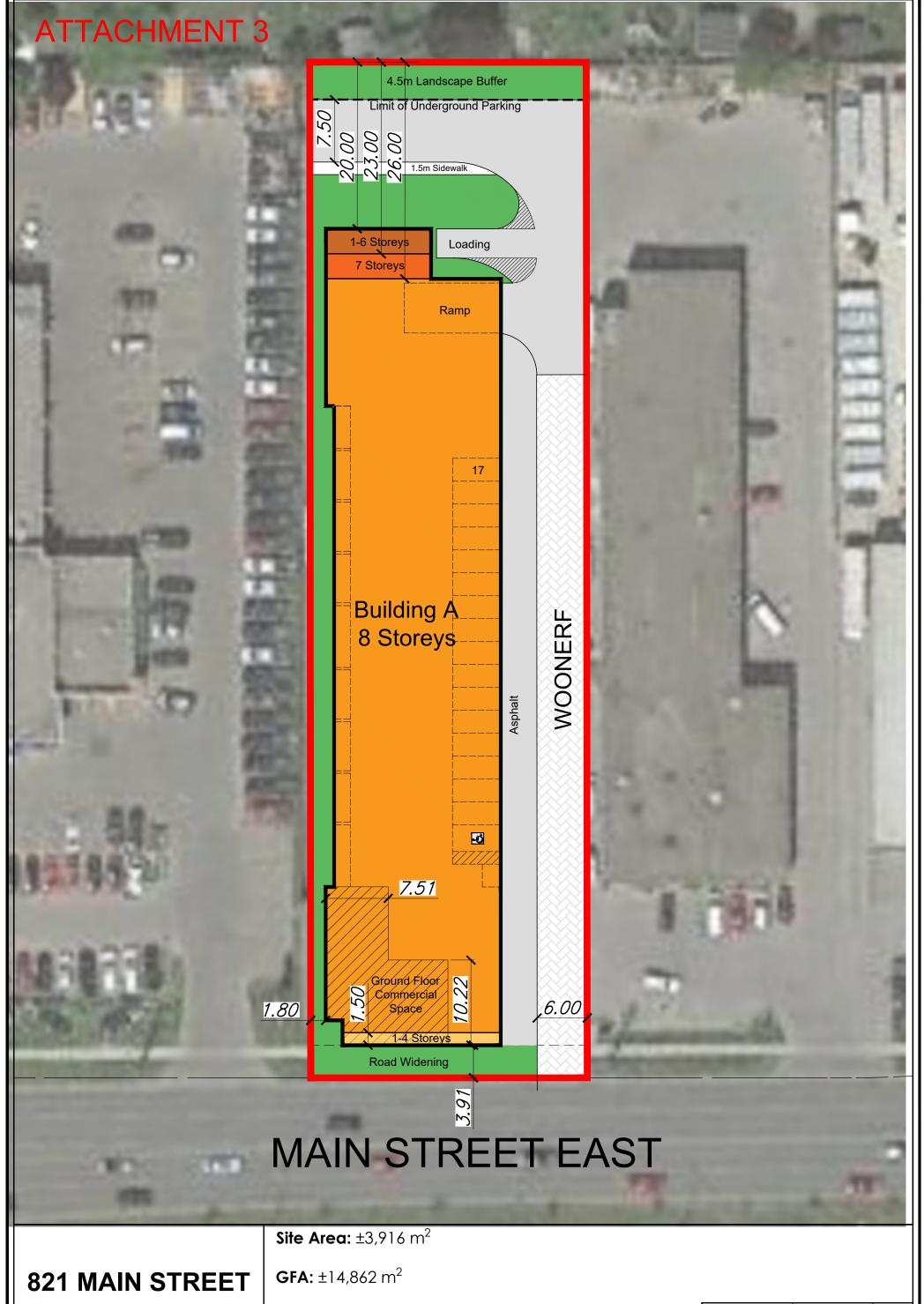
Harry Hashemi, BHB Developments

Payam Bijari, BHB Developments.



# **ATTACHMENT 2**





**FSI:** 3.80

Concept 1

Lot Coverage: 50%

Ground Floor Commercial Space:  $\pm 206 \text{ m}^2$ 

September 27, 2021 Scale 1:4000

S:Korsiak & Company\821 Main Street\Concept\2021-09\821 Main Street - Concept 1 - Sept 27 21\_e.c.dwg

Liphan Planning

206-277 Lakeshore Road East
Oakville, Ontario L5J 1H9
1: 905-257-0227
info@korsiak.com

## 22.4.3 Growth Target

Palermo Village can accommodate approximately 5,200 residents and 3,800 jobs. This target includes existing population and employment, the *intensification* target of 800 new residential units and proposed *greenfield development*.

## 22.4.4 Stormwater Management

A stormwater management pond will be required in the southeast portion of Palermo Village, east of Grand Oak Trail. The exact size and location of this facility will be determined by the Town and Conservation Authority through the review of planning applications.

#### 22.5 Land Use Policies

Land use designations are provided on Schedule N. In addition to the policies in Part D of this Plan, the following policies apply specifically to Palermo Village.

- 22.5.1 The lands designated Urban Centre are subject to the following additional policies:
  - a) The minimum residential density shall be 100 units per *site hectare*.
  - b) Mixed use and residential and office *developments* shall have a maximum *floor* space index of 4.0.
  - c) The minimum building height shall be two storeys. The maximum building height shall be eight storeys, except on corner sites it shall be 10 storeys.
  - d) Public parking facilities may also be permitted.
  - e) South of Pine Glen Road, the following uses may be permitted:
    - i) multiple-attached dwellings;
    - ii) stand-alone apartment buildings;
    - iii) stand-alone office buildings; and,
    - iv) stand-alone retail and service commercial buildings, which shall not exceed a gross floor area of 6,000 square metres.

## 22.5.2 On lands designated Main Street 2:

- a) Street, block and stacked townhouses and stand-alone residential apartment buildings may also be permitted.
- b) The residential density shall be between 50 and 100 units per *site hectare*.



October 1, 2021 VIA EMAIL

Town of Milton
Planning & Development Department
150 Mary Street
Milton, ON L9T 6Z5

Attention: David Twigg, MCIP, RPP

Senior Planner, Policy and Urban Design

Re: Comment Letter

Milton Mobility Hub Public Meeting: Proposed Official Plan and Zoning By-law Amendment Neatt Communities (Nipissing) Inc.

145-151 Nipissing Road

Dear Mr. Twigg,

On behalf of Neatt Communities (Nipissing) Inc. (Neatt Communities), we are writing to provide comments on the proposed Official Plan and Zoning By-law Amendments to implement the recommendations of the Milton Mobility Hub Study. First, we would like to commend staff for the work done to date and are generally writing in support of the proposed Official Plan and Zoning By-law Amendment as it relates to 145-151 Nipissing Road (*Attachment 1 – Aerial Photo*).

We agree with the heights, densities and setbacks proposed for 145-151 Nipissing Road through the Milton Mobility Hub Study. These proposed Official Plan policies and zoning regulations are in keeping with Neatt Communities Official Plan and Zoning By-law Amendment applications and will facilitate the development of a well-designed high rise residential development within the Milton Mobility Hub. One item we recommend staff revisit are the policies related to the redevelopment of an employment use, outside of an employment area, with a mixed use or stand alone residential use.

Currently the draft Official Plan Amendment reads:

"outside Employment Areas, the replacement of an employment use with compatible residential or mixed use developments with a residential component, which may also include conversion of non-residential buildings (e.g., schools, commercial facilities) to residential use, provided that:

i) In the case of a mixed use development, a similar amount of commercial and/or employment floor area (our emphasis) is provided in the new development that was previously on the site; or,



ii) in the case of a residential development, through a site specific Zoning By-Law amendment demonstrating to the satisfaction of the Town that space to accommodate a similar number of jobs as existing shall be made available in the Major Transit Station Area (our emphasis) prior to commencement of the proposed residential development."

We are supportive of the Town's policies which allow the redevelopment of an employment use outside of an employment area with a standalone residential use so long as the space to accommodate these displaced jobs is provided for in the Major Transit Station Area (MTSA). This ensures that commercial/employment space is provided in viable areas and reduces the potential for vacant non-residential space. This is in keeping with our proposal to relocate the space to accommodate a similar number of jobs currently provided at 145-151 Nipissing Road to 560 Main Street East. However, we are not in agreement that the replacement value should be 1 for 1 for jobs or equal to the existing gross floor area.

There are different types of jobs provided within existing employment buildings which can range from seasonal, automotive, personal service and office and all occupy a different gross floor area. Therefore, when considering moving jobs from one site to another within the MTSA, consideration should be given to the quality and security of jobs that the existing jobs are replaced with. Seasonal jobs are not equivalent to full time office or commercial jobs and consideration should be given to these factors in the creation of the Town's policy. Regarding the replacement of the existing non-residential gross floor area, different jobs require different amounts of floor space. An employment use that is predominantly employment in nature can have a greater gross floor area with fewer employees than an office space that provides a greater number of jobs and a smaller gross floor area. The proposed policy should address these factors.

Therefore, we propose that the policy be modified as follows:

"outside Employment Areas, the replacement of an employment use with compatible residential or mixed use developments with a residential component, which may also include conversion of non-residential buildings (e.g., schools, commercial facilities) to residential use, provided that:

i) In the case of a mixed use development, a technical study be completed to determine the non-residential floor area required to replace the jobs that were previously on the site; or,

ii) in the case of a residential development, through a site specific Zoning By-Law amendment demonstrating to the satisfaction of the Town, through a technical study, that an appropriate



number of jobs be provided elsewhere in the Major Transit Area to replace the jobs that were previously provided on site. "

The proposed modified policy language is more flexible in nature and puts the onus on the technical study to determine the job replacement rate.

Thank you for the opportunity to provide comments. Please feel free to contact us should you have any questions or require any further information.

Sincerely yours,

KORSIAK URBAN PLANNING

Terry Korsiak, MA, RPP

Alison Bucking, BES, RPP

Encl.

Copy: Jill Hogan, Director - Planning Policy and Urban Design

Mike Vernooy, Neatt Communities
Colin Rauscher, Neatt Communities





October 1, 2021 VIA EMAIL

Town of Milton
Planning & Development Department
150 Mary Street
Milton, ON L9T 6Z5

Attention: David Twigg, MCIP, RPP

Senior Planner, Policy and Urban Design

Re: Comment Letter

Milton Mobility Hub Public Meeting: Proposed Official Plan and Zoning By-law Amendment

560 Main Street East Milton Inc.

**560 Main Street East** 

Dear Mr. Twigg,

On behalf of 560 Main Street East Milton Inc. (Neatt Communities), we are writing to provide comments on the proposed Official Plan and Zoning By-law Amendments to implement the recommendations of the Milton Mobility Hub Study. We would like to commend staff for the work done to date and are generally writing in support of the proposed Official Plan and Zoning By-law Amendment in relation to 560 Main Street East (*Attachment 1- Aerial Photo*)

We agree with the heights, densities and setbacks proposed for 560 Main Street East through the Milton Mobility Hub Study. These recommended Official Plan policies and zoning regulations are in keeping with Neatt Communities proposed Official Plan and Zoning By-law Amendment applications and will facilitate the development of a well-designed, identifiable skyline feature within the Milton Mobility Hub. One item we recommend staff revisit are the policies related to the redevelopment of an employment use, outside of an employment area, with a mixed use or stand alone residential use.

Currently the draft Official Plan Amendment reads:

"outside Employment Areas, the replacement of an employment use with compatible residential or mixed use developments with a residential component, which may also include conversion of non-residential buildings (e.g., schools, commercial facilities) to residential use, provided that:

i) In the case of a mixed use development, a similar amount of commercial and/or employment floor area (our emphasis) is provided in the new development that was previously on the site; or,



ii) in the case of a residential development, through a site specific Zoning By-Law amendment demonstrating to the satisfaction of the Town that space to accommodate a similar number of jobs as existing shall be made available in the Major Transit Station Area (our emphasis) prior to commencement of the proposed residential development."

We are supportive of the Town's policies which allow the redevelopment of an employment use outside of an employment area with a standalone residential use so long as the space to accommodate these displaced jobs is provided for in the Major Transit Station Area (MTSA). This ensures that commercial/employment space is provided in viable areas and reduces the potential for vacant non-residential space. This is in keeping with our proposal to relocate the space to accommodate a similar number of jobs currently provided at 145-151 Nipissing Road to 560 Main Street East. However, we are not in agreement that the replacement value should be 1 for 1 for jobs or equal to the existing gross floor area.

There are different types of jobs provided within existing employment buildings which can range from seasonal, automotive, personal service and office and all occupy a different gross floor area. Therefore, when considering moving jobs from one site to another within the MTSA, consideration should be given to the quality and security of jobs that the existing jobs are replaced with. Seasonal jobs are not equivalent to full time office or commercial jobs and consideration should be given to these factors in the creation of the Town's policy. Regarding the replacement of the existing non-residential gross floor area, different jobs require different amounts of floor space. An employment use that is predominantly employment in nature can have a greater gross floor area with fewer employees than an office space that provides a greater number of jobs and a smaller gross floor area. The proposed policy should address these factors.

Therefore, we propose that the policy be modified as follows:

"outside Employment Areas, the replacement of an employment use with compatible residential or mixed use developments with a residential component, which may also include conversion of non-residential buildings (e.g., schools, commercial facilities) to residential use, provided that:

i) In the case of a mixed use development, a technical study be completed to determine the non-residential floor area required to replace the jobs that were previously on the site; or,



ii) in the case of a residential development, through a site specific Zoning By-Law amendment demonstrating to the satisfaction of the Town, through a technical study, that an appropriate number of jobs be provided elsewhere in the Major Transit Area to replace the jobs that were previously provided on site. "

The proposed modified policy language is more flexible in nature and puts the onus on the technical study to determine the job replacement rate.

Thank you for the opportunity to provide comments. Please feel free to contact us should you have any questions or require any further information.

Sincerely yours,

KORSIAK URBAN PLANNING

Terry Korsiak, MA, RPP

Alison Bucking, BES, RPP

Encl.

Copy: Jill Hogan, Director - Planning Policy and Urban Design

Mike Vernooy, Neatt Communities

Colin Rauscher, Neatt Communities





October 1, 2021 VIA EMAIL

Town of Milton
Planning & Development Department
150 Mary Street
Milton, ON L9T 6Z5

Attention: David Twigg, MCIP, RPP

Senior Planner, Policy and Urban Design

Re: Comment Letter

Milton Mobility Hub Public Meeting: Proposed Official Plan and Zoning By-law Amendment 425 Main Street Holdings Inc. 425-439 Main Street East

Dear Mr. Twigg,

On behalf of 425 Main Street Holdings Inc., the owner of the properties known as 425-439 Mains Street East, we are pleased provide comments on the proposed Official Plan (OPA) and Zoning By-law Amendments (ZBA) to implement the recommendations of the Milton Mobility Hub Study. First, we would like to commend staff for the work done to date. We agree with the general vision of the proposed OPA and ZBA, but we have concerns relating to the height, density and setbacks proposed for 425-439 Main Street East (the "site").

### **Proposed Height and Density**

425-439 Mains Street East is located on the northwest corner of Main Street East, and Ontario Street North (*Attachment 1 - Aerial Photo*). As shown on *Attachment 2- Central Business District Height Limits Schedule* from the current Town of Milton Official Plan, the 425-439 Mains Street East is identified for a maximum building height of 8-storeys and located at a gateway. The proposed Milton GO MTSA/Downtown Milton UGC Height & Density Limits Schedule (*Attachment 3*), identifies 425-439 Mains Street East for a maximum building height and density of 8-storeys and 3.0 FSI and relocates the gateway to the Main Street East entrance to the Milton Mall.

We are of the opinion that a 15-storey height and density of 5.0 FSI is more appropriate for 425-439 Main Street East for the following reasons:

1. Location:



425-439 Mains Street East is located at the intersection of 2 major roads: Main Street East and Ontario Street North. As per the *Attachment 4 - proposed Milton Mobility Hub OPA Schedule K Intensification Areas*, the site is identified within a Strategic Growth Area and is within an Intensification Corridor (Ontario Street North). Per Section 2.1.6.5 d) of the Town of Milton Official Plan it is the policy of the Town to direct "Development with higher densities, including mixed use and transit supportive land uses to Intensification Areas". Given that 425-439 Mains Street East is located within a Strategic Growth Area and Intensification Corridor, it is an appropriate location for higher density development.

### 2. Surrounding and Planned Neighbourhood Context:

The requested 15-storey building height and FSI of 5.0 for 425-439 Mains Street East will have minimal impacts on the surrounding community. The CP rail line provides a 70 metre separation to the 9-storey apartment building and employment uses to the north. A commercial building (409 Main Street East) is located directly to the west of the site, and that property's owner is also requesting an increased building height and density in the proposed Milton Mobility Hub OPA. This is followed by the 6-storey Greenlife apartment building and employment/commercial uses (identified for a maximum 6-storey building height in the proposed Mobility Hub OPA). To the east is Ontario Street, followed by the Milton Mall (identified for a maximum building height of 23 and 27-storeys in the proposed Mobility Hub OPA) and commercial/employment uses (identified for maximum building heights of 8-storeys in the proposed Mobility Hub OPA). To the south is Main Street East followed by commercial/employment uses (identified for maximum building heights of 8-storeys in the proposed Mobility Hub OPA). Therefore, the increased building height will have no negative impacts on the surrounding community as is not abutting any low density residential buildings and is located outside of the historic downtown. Further it abuts a 70 metre wide rail corridor, an existing 6-storey apartment building and is adjacent to sites identified for increased maximum permitted building heights.

#### 3. Transition:

The proposed Milton Mobility Hub OPA and ZBA, provides a transition from 23-storeys at the Milton Mall to 8-storeys at 425-439 Mains Street East, both sites being kitty-corner at the intersection of Main Street East and Ontario Street North. The requested 15-storey building height at the site provides an improved transition from the Urban Growth Centre to the historic

KIRSIAK | Urban Planning

**downtown** by transitioning from a 23-storey height at the Milton Mall, to 15-storeys at 425-439 and 409 Main Street East, to 6-storeys at the Greenlife apartment building to 4-storeys within the historic downtown.

4. <u>Impact on Main Street View Corridor to the Niagara Escarpment:</u>

As shown on Attachment 5 – View Analysis at Main Street East and Milton Mall Entrance and Attachment 6 – View Analysis at Main Street East and Wilson Drive, both a 15-storey and 8-storey building at 425-439 Mains Street East have been explored for their impacts on the Main Street View Corridor to the Niagara Escarpment. The view analysis figures confirm that both options will have minimal impacts on the view corridor beyond what is already provided by the 6-storey Greenlife apartment building. Further, the 15-storey building option will have the same impact as the 8-storey building height on the Main Street East View Corridor to the Niagara Escarpment.

5. <u>Supportive of the Downtown Milton Business Improvement Area</u>

The Downtown Milton Business Improvement Area will benefit from increased height and density in this location. The boundaries of the Downtown Milton Business Area are generally defined by Bell Street to the west, Fulton Street to the east, Mill Street to the north and Mary Street to the South. 425-439 Mains Street East is located within 350 metres of the Downtown Milton Business Improvement Area. Given that the majority of the historic downtown is located within a floodplain and Character Area, there is limited ability to develop sites with higher densities within the historic downtown. Therefore, increased height and densities are required in proximity to the historic downtown and Downtown Milton Business Improvement Area to provide the residential density required to support local businesses and their continued success.

**Proposed Rear Yard Setbacks** 

Within Table 7C-1 of the proposed Milton Mobility Hub ZBA, the following rear yard setbacks are proposed for properties located on the north side of Main Street East (including 425-439 Mains Street East):

Floors 1 to 6: 20.0 metres

Floor 7: 23.0 metres

Floor 8: 26.0 metres



In our opinion these setbacks are too great for 425-439 Mains Street East, as it not abutting any low density residential uses and backs onto the CP rail line. The purpose of larger rear yard setbacks on the north side of Main Street East was to provide an appropriate transition to the low density residential uses to the north of the Milton Mobility Hub, east of Ontario Street North. We are proposing that the rear yard setbacks north of Main Street East, west of Ontario Street North be reduced to 0.0 metres. This allows properties abutting the CP railway to provide an above ground parking structure with a crashwall to reduce the 30.0 metre horizontal setback to the railway, pursuant to the Railway Association of Canada Guidelines. Further, the reduced setback allows a parking garage to extend to the property line and allows for the more efficient use of the site.

### **Gateway**

The gateway was relocated from the intersection of Main Street East and Ontario Street North to the Milton Mall Main Street East entrance. It is our understanding that the gateway was relocated as the Milton Mall is being considered as the entrance to the Milton Mobility Hub and distinguishes it from the historic downtown. We are of the opinion that the Main Street East and Ontario Street North intersection plays an important gateway role from Ontario Street into the Milton Mobility Hub and into the historic downtown. Therefore, the intersection of Ontario Street North and Main Street East should have enhanced design and height permissions to allow it to function as a landmark into these important areas within the Town of Milton.

Thank you for the opportunity to provide comments. Please feel free to contact us should you have any questions or require any further information.

Sincerely yours,

KORSIAK URBAN PLANNING

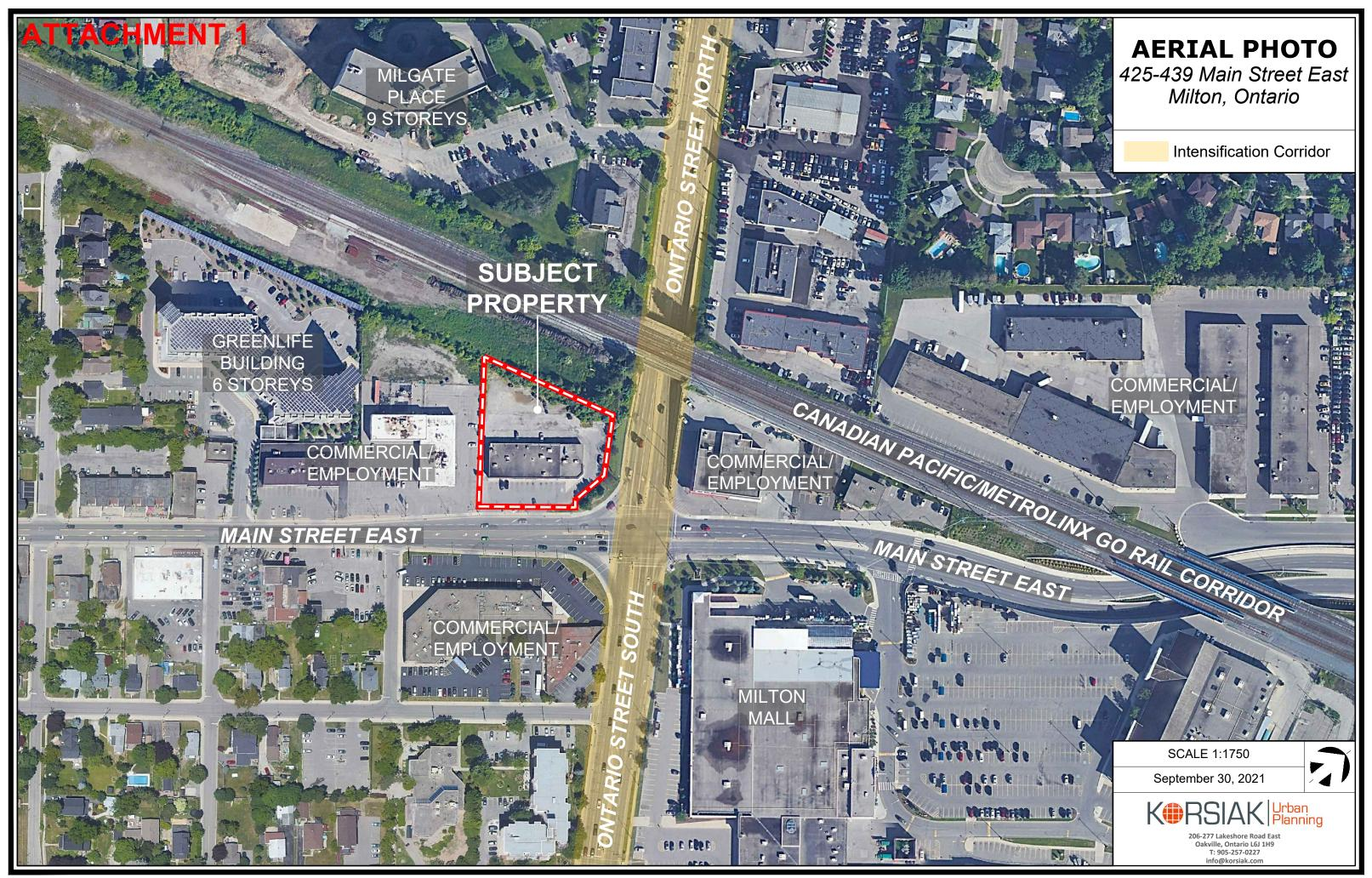
Terry Korsiak, MA, RPP

Alison Bucking, BES, RPP

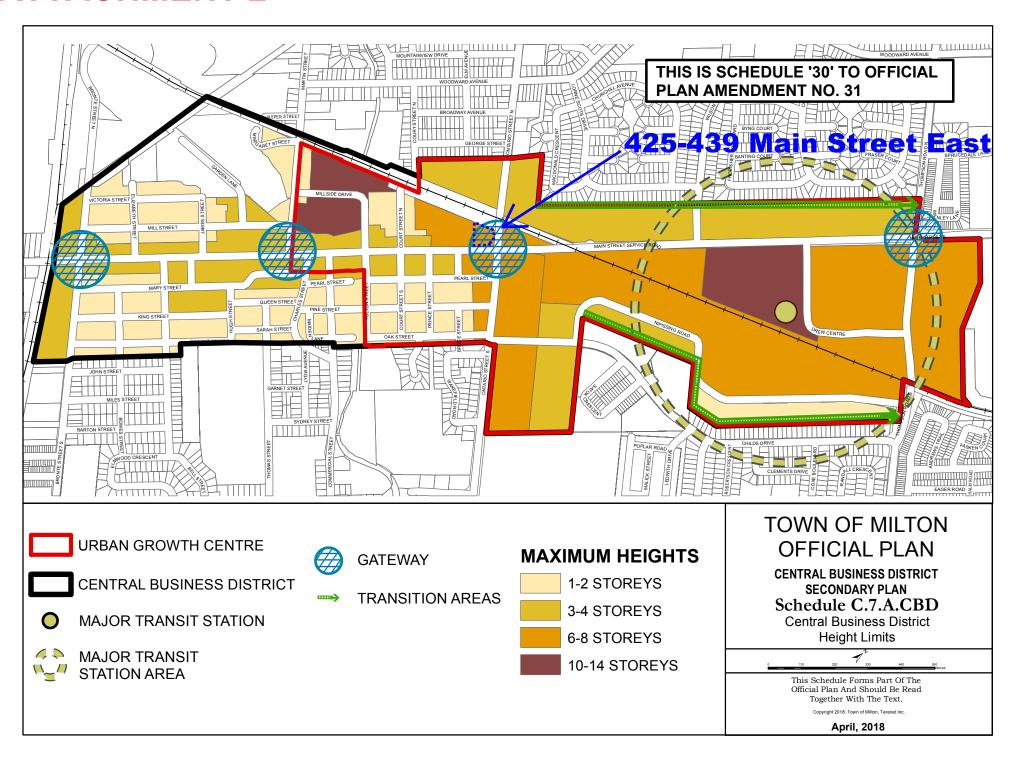
Encl.

Copy: Jill Hogan, Director - Planning Policy and Urban Design

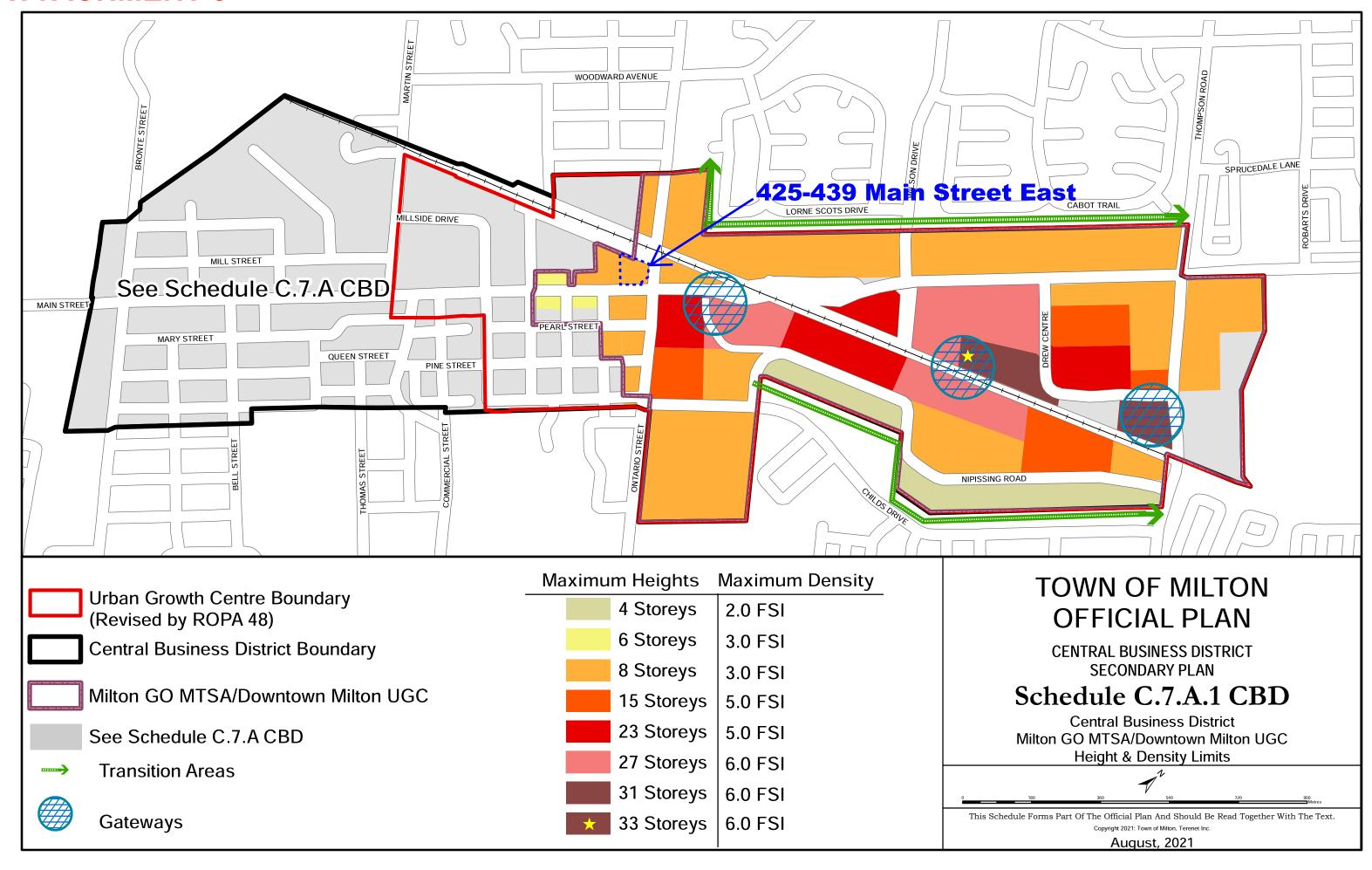
Denis Gubert, 425 Main Street Holdings Inc.

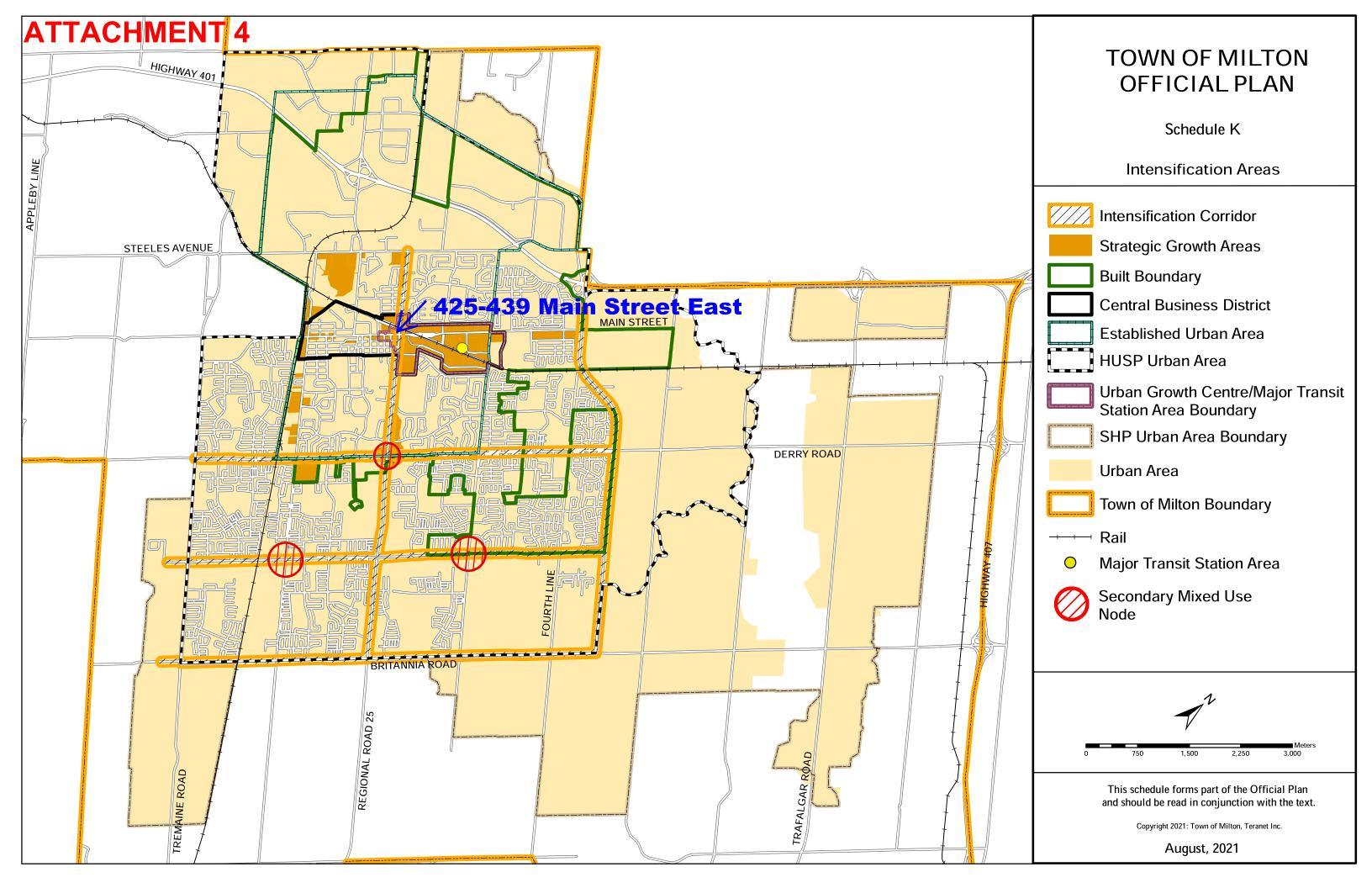


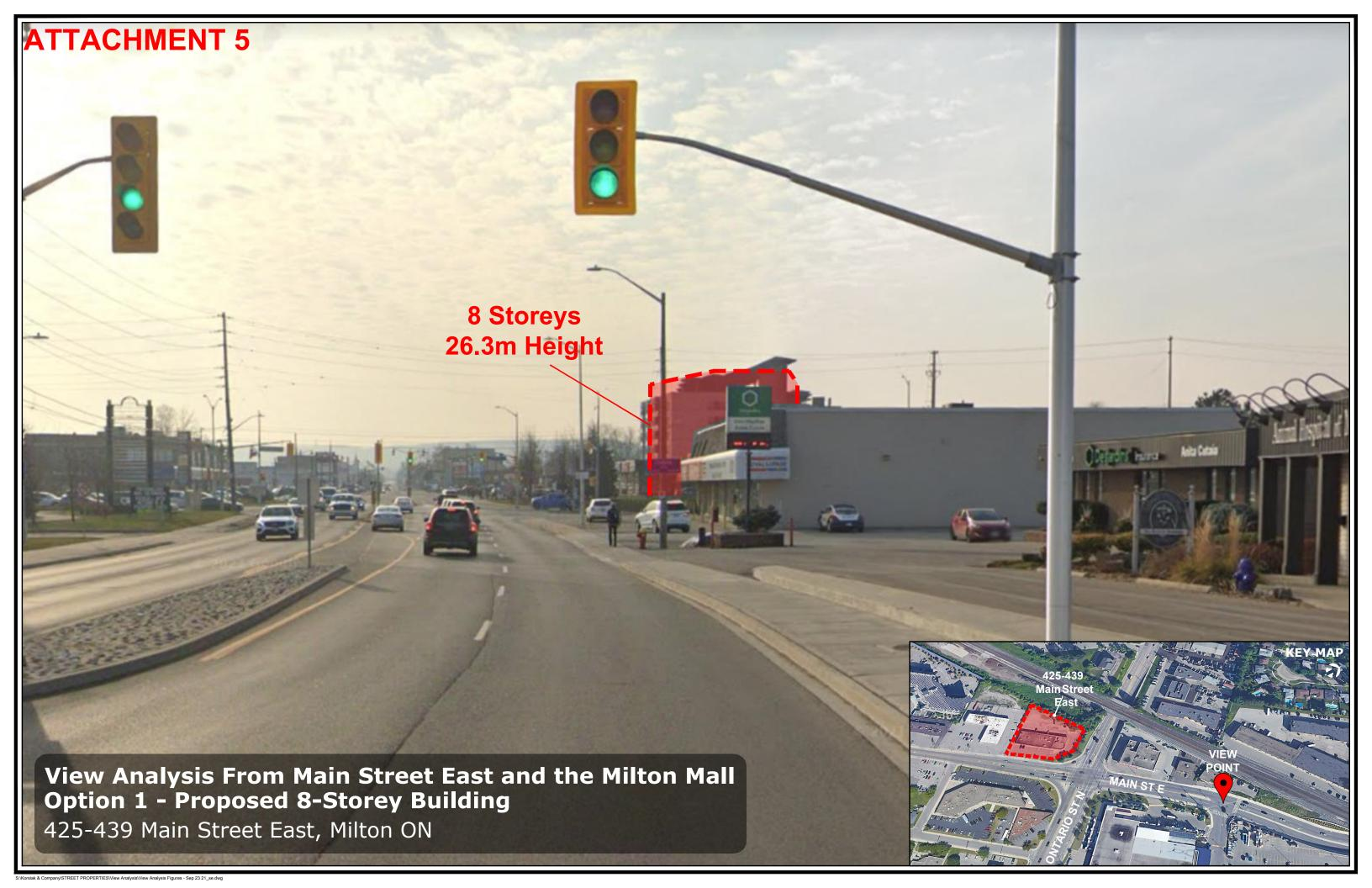
## **ATTACHMENT 2**



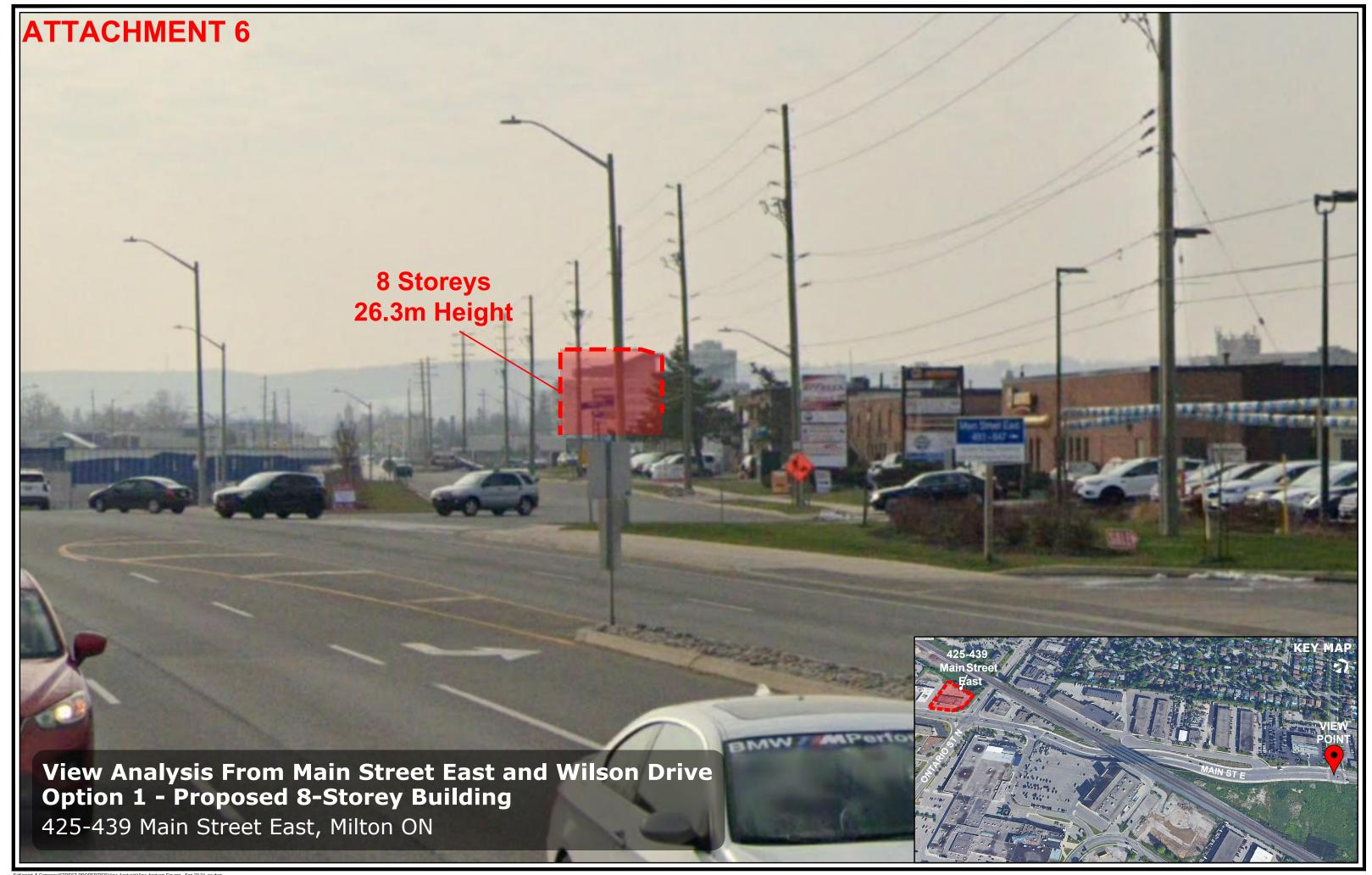
# **ATTACHMENT 3**













## **Planning Policy Analysis**

The following information highlights how the direction provided by the Provincial and Regional plans and policies apply to the recommended Amendments for the Downtown Milton UGC/Milton GO MTSA. Specifically, the policy framework includes:

The Planning Act

The Provincial Policy Statement, 2020

A Place to Grow: Growth Plan for the Greater Golden Horseshoe (Office Consolidation 2020).

Halton Region Official Plan (ROPA 48)

## Growth Management and Intensification Policies

The PPS, and Growth Plan recognize the importance of managing and directing growth through integrated land use planning and transit supportive development that optimizes transit investment and promotes intensification and creates healthy, livable and safe communities. In Section 1.1.1e), the PPS promotes "the integration of land use planning, growth management, transit-supportive development, intensification and infrastructure planning to achieve cost-effective development patterns, optimization of transit investments, and standards to minimize land consumption and servicing costs."

In Section 1.1.3.3, the PPS requires planning authorities to "identify appropriate locations and promote opportunities for transit-supportive development, accommodating a significant supply and range of housing options through intensification and redevelopment." More specific direction in this regard is provided in Section 2.2.1 c), of the Growth Plan which directs that "growth will be focused in

i)delineated built-up areas;

ii) strategic growth areas;

iii)locations with existing or planned transit, with a priority on higher order transit where it exists or is planned; and

iv) areas with existing or planned public service facilities."

Regional Official Plan Amendment 48 (ROPA 48) was approved by the Minister for Municipal Affairs and Housing on November 10, 2021. ROPA 48 is establishes the hierarchy of *Strategic Growth Areas* including *Urban Growth Centres*, *Major Transit Station Areas*, and Regional Nodes in accordance with Provincial Plans.

The Growth Plan, through Section 2.2.3.1 requires that *Urban Growth Centres* are planned as focal areas for investment, can accommodate and support the transit network, serve as high-density major employment centres to attract significant employment uses and to accommodate significant population and employment growth.

*Urban Growth Centres*, through Section 2.2.3.2 of the Growth Plan, are to be planned to achieve, by 2031, a minimum density target of 200 residents and jobs combined per hectare for the Downtown Milton UGC.

ROPA 48 adjusts the boundary of the Downtown Milton *UGC*. Lands on the periphery of the *strategic growth area*, will not contribute to achieving the minimum density target of the *UGC* due to development constraints, are removed. A policy framework is also implemented through ROPA 48 that identifies the Milton GO MTSA as a Protected MTSA under section 16(15) of the *Planning Act*.

The Town initiated Official Plan Amendment delineates the Downtown Milton UGC/Milton GO MTSA boundaries as identified in ROPA 48. It also specifies the overall target proportion of residents and jobs in accordance with ROPA 48. Minimum development densities are prescribed for lands in the UGC/MTSA to achieve the gross development density target, in conformity with the Provincial and Regional Plans.

The defined term "Intensification Areas" in the Town's Official Plan is generally replaced throughout with the defined term "Strategic Growth Areas" to reflect the Provincial and Regional definitions.

The *Planning Act*, through ROPA 48, enables the use of the inclusionary zoning tool to support the delivery of affordable housing in a protected major transit station area.

To support intensification and the delivery of affordable housing, reference is added in the OPA to consider the use of a Community Planning Permit system and Inclusionary Zoning by the Town under the *Planning Act*, in conformity with Provincial and Regional Plans.

In accordance with Provincial direction, a policy framework is introduced in ROPA 48 that directs certain types of employment growth to Strategic Growth Areas through mixed use intensification. Through this framework the Local Municipalities are required to plan for employment uses within Strategic Growth Areas in a manner that plans to achieve the population and employment targets, identifies a minimum employment target and minimum gross floor area for employment uses within the Strategic Growth Area, and establishes development criteria for the redevelopment of any employment lands that are outside the Regional Employment Area so that a similar number of jobs will be accommodated as existing on the site.

The MTSA/UGC has an overall target population of approximately 22,000 people. Applying an 80/20 split between residents and jobs presents a target of 4,400 jobs. It is estimated that there are approximately 5,800 jobs existing in the area. The Town's OPA adds a new policy that seeks to ensure that a similar number of jobs as existing are retained through intensification. This is underpinned by a new policy commitment to continuously monitor progress towards achieving the target proportion of residents and jobs in conformity with ROPA 48.

### Central Business District Policies

The Growth Plan, through Section 2.2.4.8 and 2.2.4.9 provides direction that "all *Major Transit Station Areas* will be planned and designed to be transit supportive and to achieve multi-modal access to stations and connections to nearby major trip generators". Development is to be supported in all major transit station areas by planning for a diverse mix of transit supportive uses, including affordable housing, fostering public/private collaboration, providing alternative development standards and prohibiting land uses and built form that would adversely affect the achievement of transit-supportive densities.

Based on the principles and recommendations of the Milton Mobility Hub Study, the Town's OPA advances a policy framework to support development of a transit supportive, complete community in a compact urban form.

The OPA identifies a network of active transportation connections between popular destinations, the GO Station and the wider community (major linkages), as well as other internal connections to facilitate walking and cycling in the area (minor linkages).

The OPA plans for a diverse mix of uses, including affordable housing. As noted above, the Town will consider the introduction of inclusionary zoning through future tertiary planning processes, following the completion of an assessment report as required by the *Planning Act*. To incentivize affordable housing by a not for profit housing provider that is exempt from the provisions of Inclusionary Zoning under the Act, the OPA introduces a height and density exceptions policy.

The Town's OPA provides for the application of alternative development standards, including reduced parking standards. Development that may prejudice or inhibit the achievement of the gross development density target or the minimum development densities is expressly prohibited by the OPA.